1. July 13, 2020 Agenda And Correspondence

Documents:

JULY 13, 2020 CORRESPONDENCE.PDF JULY 13, 2020 AGENDA.PDF

1.I. July 13, 2020 Late Submissions

Documents:

JULY 13, 2020 LATE SUBMISSIONS ITEM 22.1.PDF JULY 13, 2020 LATE SUBMISSIONS ITEM 23.3.PDF

INFORMATIONAL CORRESPONDENCE – JULY 13, 2020

1.	Building Department – Building Statistics – June 2020	N
2.	Building Department - Building Permits - Yearly Statistics	N
3.	A. Carson - email dated July 7, 2020 - Cemetery Marker	Α
4.	J. Reimer, Salmon Arm Mennonite Church - email dated June 25, 2020 - Request for	Α
	tent meetings in Blackburn Park	
5.	A. Morris, Salmon Arm Ecumenical KAIROS Committee - emails dated June 26 and 30,	Α
	2020 and attachments - Formal Invitation from CNANW	
6.	L. McCulloch - email dated July 8, 2020 - Marine Park	Α
7.	Interior Health Authority - News Release dated June 29, 2020 - Multi-phase upgrades	N
	to Arrow Lakes Hospital now complete	
8.	M. Tait, President, Union of British Columbia Municipalities - letter dated June 17,	N
	2020 – Gas Tax Agreement Community Works Fund Payment	
9.	B. Butterworth-Carr; Tr'injà shär njit dintlät, Assistant Deputy Minister and Director of	R
	Police Services, Policing Security Branch, Ministry of Public Safety and Solicitor	
	General - letter dated June 18, 2020 - Auxiliary Program	
10.	Union of British Columbia Municipalities - email dated July 2, 2020 - 2020 UBCM	R
	Convention Meeting Requests with Premier Horgan and Provincial Cabinet Ministers	
	and the Minister of Municipal Affairs and Housing	
11.	L. Jones, Executive Vice President and S. Howard, Senior Director of B.C letter dated	A
	June 19, 2020 - Showing you support for small business recovery by promoting	
	#SmallBusinessEveryDay	
12.	J. X. Cote, Mayor, City of New Westminster - letter dated July 6, 2020 - Disaggregated	N
	COVID-19 Data Collection	

SALMONARM

CITY OF SALMON ARM BUILDING DEPARTMENT REPORT JUNE 2020

LAST YEAR (2019) CURRENT MONTH YE

YEAR-TO-DATE

CURRENT YEAR (2020)
CURRENT MONTH YEAR-TO-DATE

		NO.	VALUE	NO.	VALUE	NO.	VALUE	NO.	VALUE
1	New Single Family Dwellings	6	2,195,000	22	7,120,000	9	3,026,785	25	9,280,785
2	Misc. Additions etc. to SFD's	11	283,000	40	1,682,300	12	440,281	47	2,107,834
3	New Single Family Dwellings with suites	1	390,000	6	2,448,000	1	350,000	3	1,105,000
4	New Secondary/Detached Suites	1	39,600	6	534,600	1	40,000	10	396,200
5	New Modulars/MH's (Factory Built)	1	120,000	5	1,160,000	_	2 - 0	10	1,918,600
6	Misc. Additions etc. to Modulars/MH's	3	27,470	7	48,270	6	28,385	8	47,585
7	MFD's (# Units)	-	-	1 (2)	500,000	1 (38)	6,000,000	2 (41)	6,750,000
8	Misc. Additions etc. to MFD's	-		4	106,000	3	41,454	7	101,309
9	New Commercial	-	-	2	6,460,000	-	-	1	120,960
10	Misc. Additions etc. to Commercial	1	120,000	10	354,553	1	20,000	7	277,000
11	New Industrial	-	-	3	3,343,998	-	_	1	100,000
12	Misc. Additions etc. to Industrial	1	475,000	3	1,285,000	1	500,000	3	1,005,000
13	New Institutional	-	-	2	586,033	-	-	-	-
14	Misc. Additions etc. to Institutional	2	105,000	4	131,000	-	-	1	5,000
15	Signs	1	40,000	22	185,839	2	2,415	7	20,365
16	Swimming Pools, Pool Buildings	_	-	1	70,000	-	-	1	105,000
17	Demolitions	2	-	11	-	-	-	7	-
18	Temporary Trailers, A & B Permits	-	-	2	-	3-9	-	_	-
19	Misc. Special Inspections, etc.	3	-	19	-	4	-	11	-
	TOTAL PERMITS ISSUED	33	3,795,070	170	26,015,593	41	10,449,320	151	23,340,638

MFD's - Apartment, Row, Duplex, Strata (# of dwelling units created) Farm building values not included

	BUILDING PERMITS - YEARLY											
	JAN	FEB	MAR	APR	MAY	JUNE	JULY	AUG	SEPT	OCT	NOV	DEC
2001	585,500	11,938,550	12,265,250	12,842,790	13,534,790	14,712,550	16,330,650	17,717,625	19,031,075	19,895,255	21,318,855	21,458,195
2002	585,500	1,952,500	3,340,850	3,821,240	5,455,840	6,411,690	8,844,690	10,932,510	15,780,890	16,705,600	17,738,200	17,923,700
2003	130,110	920,780	2,974,020	4,486,120	5,993,320	13,294,120	15,555,250	17,937,005	20,318,920	22,000,340	24,005,740	24,782,360
2004	430,700	1,506,500	5,903,780	8,379,104	10,122,768	12,086,319	14,779,343	21,598,763	30,371,023	33,614,173	34,957,458	35,881,343
2005	1,072,000	2,269,650	4,344,750	6,806,152	12,110,482	28,031,457	29,985,585	34,743,645	37,600,445	42,915,856	45,525,611	47,576,746
2006	815,550	3,224,468	8,012,449	11,501,929	16,084,809	20,066,533	23,714,194	26,370,890	36,479,806	37,278,358	42,332,995	43,077,170
2007	1,531,087	3,901,669	16,148,674	22,413,118	27,232,134	32,401,472	35,657,297	42,829,750	51,945,799	55,703,387	65,885,802	66,289,555
2008	1,797,604	4,203,429	12,947,058	27,647,379	33,857,533	36,582,025	39,759,375	42,395,454	45,412,474	50,699,301	53,383,541	53,522,880
2009	409,369	864,839	2,039,460	5,207,311	6,763,615	7,800,085	9,677,455	11,579,746	18,882,737	20,713,554	23,523,664	24,337,664
2010	1,518,563	2,708,062	5,931,546	10,081,816	12,260,236	13,526,546	16,597,121	18,790,511	19,848,804	21,174,632	22,953,692	27,249,702
2011	568,645	2,003,976	5,063,837	7,449,773	9,471,416	11,761,850	12,794,028	14,222,970	18,194,801	19,682,061	30,563,013	31,934,415
2012	2,189,660	3,128,562	4,794,040	6,337,260	10,000,544	12,120,246	17,883,185	24,375,078	26,118,787	26,493,820	28,130,500	28,666,430
2013	881,740	1,440,110	13,907,060	15,814,195	17,433,454	20,194,778	23,204,628	24,180,485	26,567,302	29,195,224	30,890,086	31,231,349
2014	665,304	2,806,404	8,075,941	20,789,869	27,574,834	29,877,686	33,456,523	41,971,923	42,784,769	44,804,191	46,460,471	47,707,993
2015	1,172,285	1,853,539	3,894,754	6,750,389	8,575,425	18,388,180	20,475,407	26,442,225	29,143,303	31,248,595	35,417,465	37,368,595
2016	1,268,865	2,298,280	4,987,625	8,904,610	12,253,660	16,279,464	19,265,124	23,811,029	29,823,014	36,084,949	40,154,959	41,418,659
2017	1,183,280	2,841,725	7,219,495	11,761,657	18,136,656	23,823,576	30,793,243	36,066,891	52,130,226	59,858,542	63,366,686	64,675,041
2018	1,970,104	3,943,104	10,028,787	14,363,122	20,252,322	30,488,747	37,540,412	40,421,060	55,689,215	59,634,580	64,988,531	66,797,572
2019	6,060,645	6,835,345		18,074,843	22,220,523	26,015,593	31,103,281	45,971,877	48,902,359	52,267,409	56,765,409	58,511,534
2020	2,218,950	4,293,250	6,900,060	9,289,060	12,891,318	23,340,638						

From: Angela Carson

Sent: July 7, 2020 10:50 AM

To: Alan Harrison

Subject: Cemetery Marker

Mayor Harrison and City Councillors,

I am writing to express my disappoint that the city was not able to approve the marker my parents prepurchased prior to moving to B.C.. My understanding Is that it was not approved as it was two inches too small. This could have easily been rectified with a concrete or granite border to meet the bylaw requirements. The following is the response I received from Erin Jackson: The bronze marker your parents purchased is 22" x 10.5", whereas the City's bylaw requires companion markers of 24" x 12". If it was installed on a piece of granite with a 2" border around the bronze plate it exceeds the size requirements.

If I understand this correctly the plaque would exceed the size requirements by 1'' (1/2'' on two sides). I understand that the city cannot accommodate all individual requests but this is an unusual situation and seems a very small request to be able to accommodate. It was not suggested that we could choose a smaller border. I do not see how the size of this marker impacts the aesthetics of the cemetery nor the maintenance or care of the lawns.

My parents had the foresight to pre-purchase a marker and plan their funerals to lessen the burden on myself. I am now in a situation where I need to choose and purchase a new marker. It saddens me that they put forward effort and I cannot abide by their wishes. I have been offered a plot at Mt Ida but I feel strongly that my parents be in the new cemetery as it is close to my home and close to where my Dad is currently living.

Thank you,

Angela Carson

----Original Message----

From: Jeremy Reimer < jbreimer3@gmail.com>

Sent: Thursday, June 25, 2020 7:43 AM
To: Erin Jackson <ejackson@salmonarm.ca>

Cc: Donna Flatman < dflatman@salmonarmrecreation.ca Subject: Request for tent meetings in Blackburn park

To the Mayer and council of Salmon Arm:

The Salmon Arm Mennonite church would like to host tent meetings at Blackburn Park ball diamond August 13-16.

Donna Flatman has requested I send a letter to Salmon Arm outlining our meeting schedule and social distancing plan.

- 1. Each service is about one hour long. It begins with several hymns, then a half hour sermon, followed by a prayer to close.
- 2. Ushers will monitor number of people in the meeting, keeping it under 50.
- 3. Ushers will arrange seating to maintain social distancing.
- 4. Bottled water will be used for drinking.
- 5. No food will be served.
- 6. Hand sanitizer will be available.
- 7. No part of the service will be performed by people from out of province or country.

Under these meeting guidelines, we ask permission to hold our event.

Thank you, Jeremy Reimer

Salmon Arm Mennonite Church

From: Anne Morris

Sent: Friday, June 26, 2020 3:35 PM

To: Erin Jackson

Subject: Formal Invitation from CNANW

Good afternoon, Erin

I have been asked by the Chair of the Canadian Network to Abolish Nuclear Weapons, Earl Turcotte, to issue this formal invitation to Mayor and Council of Salmon Arm to join the Cities Appeal of the International Campaign to Abolish Nuclear Weapons. Please see attached.

This mostly duplicates the letter I just sent, although web site links were included in the earlier version.

Many thanks,

Anne Morris



The Canadian Network to Abolish Nuclear Weapons | Le Réseau canadien pour l'abolition des armes nucléaires

Mayor Alan Harrison and Members of City Council City of Salmon Arm Salmon Arm, BC

Your Worship and Members of Council,

The Canadian Network to Abolish Nuclear Weapons invites the City of Salmon Arm to join the international "Cities Appeal" recently launched by the 2017 Nobel Peace Prize winning International Campaign to Abolish Nuclear Weapons (ICAN). More than 200 cities around the world including Los Angeles, Baltimore, Sydney, Melbourne, Toronto, Vancouver and Victoria have already committed themselves to the Appeal which states:

Our city/town is deeply concerned about the grave threat that nuclear weapons pose to communities throughout the world. We firmly believe that our residents have the right to live in a world free from this Threat. Any use of nuclear weapons, whether deliberate or accidental, would have catastrophic, far-reaching and long-lasting consequences for people and the environment. Therefore, we warmly welcome the adoption of the Treaty on the Prohibition of Nuclear Weapons by the United Nations in 2017, and we call upon our national Government to join it.

As you are no doubt aware, nine nations retain just under 15,000 thermo-nuclear weapons, many of which are, literally, thousands of times more powerful than the atomic bombs that destroyed Hiroshima and Nagasaki in 1945. Further, after significant reduction in the numbers of nuclear weapons in past decades, we are in the midst of a new, multi-trillion-dollar nuclear arms race and rising international tensions which have led to explicit threats to use nuclear weapons by virtually all nuclear armed states.

Scientists have warned that a nuclear exchange of even 1% of the collective arsenal would have catastrophic effect, immediately killing hundreds of thousands of people. Radiation would kill millions more over time, and the debris thrust into the atmosphere would almost certainly plunge the planet into a nuclear winter, causing widespread famine affecting billions. Current nuclear tensions and climate change have led the Bulletin of the Atomic Scientists to set the **Doomsday Clock** to one hundred seconds before Midnight, the closest it has been since the height of the Cold War. Indeed, experts around the world have warned that the risk of a nuclear event today is higher than ever before in human history.

Declaring nuclear weapons illegal is a critically important first step toward their elimination. In 2017, 122 nations under the aegis of the UN General Assembly negotiated and adopted the text of the *Treaty on the Prohibition of Nuclear Weapons* (TPNW) which prohibits nations from developing, testing, producing, manufacturing, transferring, possessing, stockpiling, using or threatening to use nuclear weapons, or allowing nuclear weapons to be stationed on their territory. It also prohibits States Parties from assisting, encouraging or inducing anyone to engage in any of these activities. The TPNW has been ratified by 37 countries to date and will enter into force once 50 nations have ratified.

Unfortunately, Canada is not among them. Despite the fact that the overwhelming majority of Canadians support the elimination of nuclear weapons, our government yielded to U.S. demand that its allies boycott the negotiation of the TPNW and not to become party to it.

As cities are the main targets of nuclear weapons, municipalities have a special responsibility to seek their elimination. In our view, cities and towns throughout Canada and around the world are uniquely placed to help persuade national governments to support the Treaty and other means to advance nuclear disarmament.

Your city can join this international initiative by simply sending an email to info@ican.org indicating that the City of Salmon Arm endorses the ICAN Cities Appeal. If you choose to do so, we further encourage you to formally inform our Prime Minister and his Cabinet that you have joined the ICAN Cities Appeal and request that to rid the world of the nuclear threat. (Please see attached CNANW's letter of May 15, 2019 to the Prime Minister, in this regard.)

We hope that you will give serious consideration to this important initiative and support the global movement to abolish nuclear weapons.

Please visit http://nuclearban.org/cities for more information and feel free to contact us directly if you wish to discuss this or related efforts in support of this urgent endeavour.

Sincerely,

Zan Turrotte

Earl Turcotte, Chair

Canadian Network to Abolish Nuclear Weapons

https://www.cnanw.ca/

From: Anne Morris

Sent: Friday, June 26, 2020 3:17 PM

To: Erin Jackson

Cc: Carol McAndrew; Kay Braby; Dale Johnston; Juanita Austin; Joan Clarke; Jenny Carter

Subject: Invitation to Salmon Arm to join the International Campaign to Abolish Nuclear Weapons Cities

Appeal

Mayor Alan Harrison and Members of City Council City of Salmon Arm

Your Worship and Members of Council,

We are writing to ask City Council to support adding the name of our City of Salmon Arm to the ICAN Cities Appeal. ICAN, the International Campaign to Abolish Nuclear Weapons, won the Nobel Peace Prize in 2017.

The ICAN Cities Appeal was launched in 2017 to demonstrate a commitment by cities and towns around the world to show support for the Treaty on the Prohibition of Nuclear Weapons. The Appeal has been endorsed by Mayors for Peace, comprised of 7,907 member cities, including Salmon Arm. See:

http://www.mayorsforpeace.org/english/membercity/map/northamerica.html

Cities such as Toronto, Saanich, Victoria, Vancouver, Los Angeles, Melbourne, and Baltimore, have already committed themselves to the Appeal, which states:

Our city/town is deeply concerned about the grave threat that nuclear weapons pose to communities throughout the world. We firmly believe that our residents have the right to live in a world free from this Threat. Any use of nuclear weapons, whether deliberate or accidental, would have catastrophic, far-reaching and long-lasting consequences for people and the environment. Therefore, we warmly welcome the adoption of the Treaty on the Prohibition of Nuclear Weapons by the United Nations in 2017, and we call on our national government to join it.

In addition to calling on their national government to join the Nuclear Weapons Prohibition Treaty, cities can have a very real and concrete impact by divesting their local funds from the nuclear weapons industry. By divesting, for example, their local pension fund from the companies involved in the production and modernization of nuclear weapons, cities can send a clear signal that they do not want to be complicit in this industry.

More information can be found at: https://www.dontbankonthebomb.com/wp-content/uploads/2018/11/2018-City-guide-for-divestment-DBotB-and-FLI.pdf">https://www.icanw.org/>
https://www.icanw.org/

On the basis of the motion adopted at the June 22 Council meeting in support of Canada making nuclear arms control and disarmament a national priority, and the motion adopted on May 14, 2018 encouraging the Government of Canada to sign the Treaty on the Prohibition of Nuclear Weapons, we request that the Mayor and Council of the City of Salmon Arm agree to add the name of our City as a supporter of the ICAN Cities Appeal.

Sincerely,

Anne Morris and Carol McAndrew Co-Chairs, Salmon Arm Ecumenical KAIROS Committee From: Anne Morris

Sent: Tuesday, June 30, 2020 1:45:48 PM

To: Erin Jackson

Subject: The Treaty on the Prohibition of Nuclear Weapons and the ICAN Appeal

Hello Erin,

Regarding the CNANW invitation to the City of Salmon Arm to join the ICAN Appeal:

Cesar Jaramillo of Project Ploughshares (Canada) interviews ICAN's Tim Wright about the significance of the Treaty on the Prohibition of Nuclear Weapons, its impact, and how close we are to a world without nuclear weapons. Published in the *Ploughshares Monitor*, Spring 2020.

https://ploughshares.ca/pl/publications/in-depth-conversation-the-nuclear-ban-treaty/

I'd be grateful if you would bring this to the attention of the Mayor and Councillors as a source of further information.

Best wishes,

Anne Morris

From: Lakeside Community Church

Sent: Wednesday, July 8, 2020 11:26:45 AM

To: Erin Jackson Subject: Marine Park

Dear Erin,

As discussed briefly with Donna yesterday, I have been advised that I must submit a request for booking for approval by The Council Board. I am the Ministry Co-ordinator at Lakeside Community Church downtown and due to covid-19 safety regulations, we are unable to re-open our church doors for worship during this time. Therefore we are considering other ways to get together and to keep our church connected within the community. As such, we would be very grateful to be able to use our beautiful parks and outside spaces to gather and continue to provide community and support to the most vulnerable in our group.

Marine park, down by the wharf is close to our church building and would be a great outside solution for us, at this time we are only requesting 1 meeting as we need to plan and prepare the necessary steps to do so safely. Sunday 23rd would be our preferred date for booking however we can be flexible depending on availability however we would like to keep it to a Sunday. We have covid-19 safety signage, hand sanitiser and would request that anyone attending bring their own lawn chairs and respect the physical distancing rules put in place to keep everyone safe. We arre happy to implement any additional safety measures that you may require but initially would like to get secure our booking and move forward from there.

I look forward to hearing from you soon and if you require any additional information, please let me know.

Kind Regards

Leanne McCulloch

Community Facilitator & Ministry Co-ordinator

Lakeside Community Church

331 4th Street NE, Salmon Arm BC

Tel: 250-832-9142

www.lakesidecommunitychurch.ca





For Immediate Release | June 29, 2020

Multi-phase upgrades at Arrow Lakes Hospital now complete

NAKUSP – People needing care at Arrow Lakes Hospital (ALH) can now access an updated emergency department and new space to support families, with the completion of a significant renovation project at the Nakusp hospital.

"This hospital plays a central role in the health and well-being of residents and visitors in Nakusp and the surrounding communities. Now, renovations have provided a more modern, bright and comfortable space for urgent and outpatient care," said Adrian Dix, Minister of Health.

The project was completed in two phases. The first phase, featuring a new trauma bay, opened in September 2019. The second phase has now been completed and features new exam bays, a triage area, a multi-purpose room available for families to gather, a visiting specialist room and more space for physicians.

"The Arrow Lakes Hospital upgrade completion is incredibly important to the people of Nakusp and surrounding communities. This will provide high quality public health care for the constituents of Kootenay West. Residents have waited a long time for this upgrade and I am so pleased that they will now have a larger and modern emergency department," said Katrine Conroy, MLA for Kootenay West.

The \$2.1-million project was funded by the Ministry of Health and the West Kootenay Boundary Regional Hospital District (WKBRHD). A further \$250,000 was donated by the Arrow Lakes Hospital Foundation and the Arrow Lakes Hospital Auxiliary to go towards equipment.

"Congratulations to the community and everyone involved in this project. Patients in Nakusp and the surrounding region will be well served with these enhanced emergency spaces. There is more privacy for patients and their families and enhanced working conditions for our excellent staff and physicians. We are thrilled to see this new space now open to patients," said Doug Cochrane, Interior Health Board Chair.

The scope of the project was determined through an initial planning and assessment phase funded by the WKBRHD and included direct input from hospital staff and physicians.

"This was a priority project for our board and we are thrilled to see it open. These new treatment areas will allow staff and physicians the ability to provide care to patients in a modern setting and families will now have a quiet space to gather and support loved ones in care. As someone who was born and raised in Nakusp, I know firsthand the importance of this project to the entire community," said Suzan Hewat, Chair of the West Kootenay Boundary Regional Hospital District.

The additional funding from the Arrow Lakes Hospital Foundation and the Arrow Lakes Hospital Auxiliary went toward the purchase of an equipment boom and patient monitoring system for the project, an indicator of the tremendous community support the Arrow Lakes Hospital receives.

"The Arrow Lakes Hospital Foundation warmly and deeply thanks the people of our community for their extraordinary level of support in raising sufficient funds to provide for the purchase and installation of cardiac monitors in a retrofitted emergency and trauma area at Arrow Lakes Hospital. We are excited that the renovation is now complete and that our hospital will be equipped to best meet the needs of our

patients and medical staff. We are so very proud to be a partner in our community's ongoing charitable support for health services," said Bob Ruttenberg, Chair of the Arrow Lakes Hospital Foundation.

Arrow Lakes Hospital serves close to 5,000 people living in the communities of Nakusp, New Denver and Silverton as well as the surrounding regions.

Construction work continued throughout the COVID-19 crisis, with Interior Health complying with direction from the Ministry of Health, the Province and the Provincial Health Officer, and its contractor taking the proper precautions during this time to ensure safety at the site.

Interior Health is committed to promoting healthy lifestyles and providing a wide range of quality health-care services to more than 801,000 people living across B.C.'s vast interior. For more information, visit www.interiorhealth.ca, follow us on Twitter Qinterior Health, follow us on Facebook at www.facebook.com/InteriorHealth.

- 30 -

Media, for information: Media@interiorhealth.ca
1-844-469-7077

June 17, 2020





Mayor Alan Harrison City of Salmon Arm Box 40 Salmon Arm, BC V1E 4N2

Dear Mayor Alan Harrison:

RE: GAS TAX AGREEMENT COMMUNITY WORKS FUND PAYMENT

I am pleased to advise that UBCM is in the process of distributing the Community Works Fund (CWF) payment for fiscal 2020/2021. An electronic transfer of \$800,759.91 is expected to occur within the next 30 days. These payments are made in accordance with the payment schedule set out in your CWF Agreement with UBCM (see section 4 of your Agreement).

CWF is made available to eligible local governments by the Government of Canada pursuant to the Administrative Agreement on the Federal Gas Tax Fund in British Columbia. Funding under the program may be directed to local priorities that fall within one of the eligible project categories.

This year, the Government of Canada announced that the federal Gas Tax Fund transfer was to be accelerated and delivered in one single payment, rather than two half-payments. Therefore, this will be the only transfer this year for CWF funding.

Further details regarding use of CWF and project eligibility are outlined in your CWF Agreement and details on the Gas Tax Agreement can be found on our website at www.ubcm.ca.

For further information, please contact Gas Tax Program Services by e-mail at gastax@ubcm.ca or by phone at 250-356-5134.

Yours truly,

Maja Tait

UBCM President

Pc: Tracy Tulak, Acting Chief Financial Officer

Item 12.1.8



June 18, 2020 Ref: 572317

Mayors
Local Governments with Auxiliary Program

Dear Sirs/Madams:

I am writing today regarding your options for the new RCMP Auxiliary Program (Tier 3). As you know, this program has undergone significant changes recently, and at the request of the Union of British Columbia Municipalities (UBCM), the Ministry of Public Safety and Solicitor General is currently exploring possible BC models for the long-term delivery of this program. Necessary legislative amendments and policy and program development issues are currently being identified; however, timelines have not yet been established, and the Province cannot provide a specific implementation date.

While the Ministry continues to explore options for a BC model, the Ministry is also exploring the option of implementing the new national RCMP Auxiliary Program (Tier 3) program in the interim. I am in receipt of a letter from UBCM and the Local Government Contract Management Committee (LGCMC), endorsing this approach. In an effort to confirm which communities are interested in proceeding with an interim program, I am writing to share information regarding the financial impacts of this option. You were included in this correspondence because your RCMP detachment currently has an active program.

The approximate costs per member are identified below, as they relate to uniform, training, and medical testing. Please note, the principles of the Ministry of Justice Auxiliary/Reserve Constable Program Provincial Policy would apply to the funding of an interim program. Therefore, the Province would provide funding for local governments with a provincial RCMP detachment. While the Provincial Policy states that medical tests are the responsibility of the candidate, it would be reasonable for candidates to be reimbursed any fees related to these new medical standard requirements.

Various Page 2

- Uniform: \$700 per candidate;
- Training (first aid, firearm, etc.), in addition to the online and/or detachment level training: from \$350 to \$500 per candidate;
- Medical tests: from \$150 to \$300 per candidate.
- Estimated total: from \$1,200 to 1,500 per candidate.

At this time the Province is unable to provide a specific timeline for all current auxiliary members to be fully trained; however, it is expected that most members can complete the new training in approximately four (4) to six (6) months. Please also note that current situation with COVID-19 may delay some in-person or in-detachment training, and there may be some downtime associated with retrofitting uniforms to the new standards.

In order for the Ministry to consider moving ahead with the interim implementation, please provide us with confirmation of your intent to proceed by **July 15, 2020**, by emailing Marie-Helene Lapointe at Marie-Helene Lapointe@gov.bc.ca or via phone at 236 478-2495. Marie-Helene is also available to answer questions and receive other comments. Once we understand the level of interest, we will provide information regarding next steps.

Take Care,

Brenda Butterworth-Carr; Tr'injà shär njit dintlät

Batlew ork chan

Assistant Deputy Minister

And Director of Police Services

Policing and Security Branch

pc:

Municipal Chief Administrative Officers

Detachment Commanders, RCMP detachments with active Auxiliary Program

Maja Tait, UBCM President Craig Hodge, LGCMC Co-Chair

Jennifer Strachan, CO RCMP "E" Division

From: 2020 MAH UBCM Meeting Requests MAH:EX <MAH.UBCM.MeetingRequests@gov.bc.ca>

Sent: July-02-20 4:07 PM

Subject: 2020 UBCM Convention - Meeting Requests with Premier Horgan and Provincial Cabinet

Ministers and the Minister of Municipal Affairs and Housing

This message is being sent by the Ministry of Municipal Affairs and Housing to all Union of BC Municipalities (UBCM) members and Regional Districts on behalf of the Honourable John Horgan, Premier, and the Honourable Selina Robinson, Minister of Municipal Affairs and Housing.

2020 UBCM Convention - Meeting Requests with Premier Horgan and

Subject: Provincial Cabinet Ministers and the Minister of Municipal Affairs and

Housing

Intended

Mayors/Regional District Chairs/Islands Trust Chair/CAOs and cc: General

Recipient(s):

Email

Attachments:

Two (2) plus message below

If you have received this message in error, we ask that you forward it to the appropriate person in your office.

MESSAGE:

Please see the attached letters from Premier Horgan and Minister Robinson with regards to this year's UBCM Convention. These letters outline the process for requesting a meeting with the Premier and Cabinet Ministers.

For requesting meetings with the <u>Premier and Cabinet Ministers</u> (not including Minister of Municipal Affairs and Housing) please use the online form at:

https://UBCMreg.gov.bc.ca

(invitation code: MeetingRequest2020 is case sensitive)

If you have questions please contact the Premier's UBCM Meeting Request Coordinator, Marlene Behrens by email at: UBCM.Meetings@gov.bc.ca, or by telephone: 250 213-3856.

Please note as in previous years, meetings with the Minister of Municipal Affairs and Housing (MAH) are scheduled directly with that Ministry.

For requesting meetings with the <u>Minister of Municipal Affairs and Housing</u>, please use the online meeting request form at:

Minister of Municipal Affairs and Housing Meetings

If you have questions, please contact the MAH UBCM Meeting Coordinator, Katie Carrothers by email at: MAH.UBCM.MeetingRequests@gov.bc.ca or by phone at 236 478-0537.

Thank you.

*Contact information is provided by CivicInfo BC. To ensure you receive all relevant communications please ensure the contact information for your organization is updated regularly.



July 2, 2020

Dear Mayors and Regional District Chairs:

My caucus colleagues and I are looking forward to connecting with you all again at this year's Union of British Columbia Municipalities (UBCM) Convention, being held virtually from September 22-24.

UBCM provides a wonderful opportunity to listen to one another, share ideas, and find new approaches to ensure our communities thrive. With local, provincial, federal, and First Nations governments working together, we can continue to build a better BC.

If you would like to request a meeting with a Cabinet Minister or with me as part of the convention, please note that due to the abbreviated format this year, these meetings will likely be scheduled outside of the regular program dates. To make your request, please register online at https://ubcmreg.gov.bc.ca/ (live, as of today). Please note that this year's invitation code is MeetingRequest2020 and it is case sensitive. If you have any questions, please contact UBCM.Meetings@gov.bc.ca or phone 250-213-3856.

I look forward to being part of your convention, meeting with many of you, and exploring ways that we can partner together to address common issues.

Sincerely,

John Horgan

Premier

1. Horgan



July 2, 2020

Ref: 255149

Dear Mayors and Regional District Chairs:

In this unprecedented time, I believe it is more important than ever that we continue to connect and work together. I have deeply appreciated our calls throughout the pandemic and hearing directly from you about how you are supporting your communities, and how we can support you. Your feedback has been invaluable and has informed our government's responses to COVID-19 as we all work together to keep the people of British Columbia safe.

While this year's UBCM Convention will be different in many ways, I am looking forward to the opportunity for all of us to come together and to spend time discussing the needs of your community.

I am writing to provide you with some initial information regarding the process for requesting a meeting with me during the UBCM Convention, taking place this year from September 22 to 24, 2020.

As the UBCM Convention for 2020 will be held in a virtual and abbreviated format, Provincial Government meetings will be held by conference call and will likely occur outside of the shortened program to allow delegates to fully focus and participate in the Convention.

You will receive a separate letter from the Honourable John Horgan, Premier, containing information about the online process for requesting a meeting with the Premier or other Cabinet Ministers.

If you would like to indicate your interest in meeting with me around Convention time, please complete the online request form at: MAH Minister's Meeting and submit it to the Ministry of Municipal Affairs and Housing before August 4, 2020. Meeting times and dates will be confirmed by early September. In the event that I am unable to meet with you, arrangements may be made for a meeting post-Convention.

To get the most out of your delegation's meeting with me, it continues to be helpful for you to provide as much detail as possible on the topic you wish to discuss in the online form. Providing this information in advance gives me a better understanding of your delegation's interests and helps us to make progress on delivering for the people of your community.

Regarding staff meetings, ministry staff will email you shortly with the Provincial Appointment Book. This document lists all government, agency, commission and corporation staff expected to be available to meet with delegates around Convention time, as well as details on how to submit an online staff meeting request.

.../2

This year's UBCM will be my fourth Convention as Minister responsible for local government, after four years attending as the opposition spokesperson for local government and four years of attending as a City Councillor, and I believe this will be the most important Convention yet. The pandemic has shown how important governments are in keeping people healthy and safe, and all of the work that local governments do for the benefit of British Columbians. As we move forward with restarting B.C., I am looking forward to hearing more about your communities and exploring ways we can continue to work together to make life better for British Columbians, now and for the future.

Sincerely,

Selina Robinson

Minister

pc: Honourable John Horgan, Premier

Her Worship Mayor Maja Tait, President, Union of BC Municipalities



625 Howe Street, Suite 1430 Vancouver, British Columbia V6C 2T6

June 19, 2020

Subject: Showing your support for small business recovery by promoting #SmallBusinessEveryDay

Dear Mayor and Council,

On behalf of small and medium-sized businesses across Canada including those in British Columbia, the Canadian Federation of Independent Business (CFIB) is asking all politicians to show their support for small businesses by promoting our new *Small Business Every Day* campaign.

This campaign encourages shopping local as businesses look to recover from COVID-19 closures and adapt to new social distancing requirements. It also amplifies other great campaigns and initiatives to support small businesses from other businesses and movements by profiling them all on one spot making them easy to access for both businesses and consumers. We want to encourage a big parade of initiatives that support Main Street throughout the year and strengthen economic recovery.

A parade of campaigns to promote local shopping is desperately needed and, our survey results show a shop local campaign is highly supported by small businesses as seven out of ten worry their customers won't come back.

How can you help?

- Starting June 25 please use your social media to encourage and challenge your followers to shop local.
- Post pictures and recommend your favourite local businesses on Twitter, Facebook and Instagram using the hashtag #SmallBusinessEveryDay, and encourage everyone you know to do the same. (a bonus would be to also tag @CFIBBuzz on Twitter and @cfib_fcei on Instagram).
- Print, display and help distribute our thank you posters (see below)

To support your local businesses even more, we encourage you to print, display and distribute copies of our posters to your local businesses, which thank customers for shopping local. You can download the posters at http://www.smallbusinesseveryday.ca/business/#poster. It would be great if you could put one up in your constituency office.

The campaign will run until the end of December and we look forward to providing more updates as we promote different aspects of the campaign throughout the summer and fall. Our goal is to have every politician in Canada show their support and help us amplify the importance of small businesses to our local communities.

We hope we can count on your support. If you or anyone on your team would like to discuss this campaign, please don't hesitate to contact us at 604-684-5325 or by email at ms.bc@cfib.ca.

Sincerely,

Laura Jones

Executive Vice President

Jama Jours

Samantha Howard Senior Director of B.C.

SHoward



Jonathan X. Coté Mayor

July 6, 2020

VIA EMAIL

Dear Mayor and Council:

Re: Disaggregated COVID-19 Data Collection

I am writing to seek your support for calling on the Provincial and Federal governments to collect disaggregated COVID-19 data. At a meeting on June 22, 2020, New Westminster City Council passed the following resolution:

WHEREAS it is clear from other jurisdictions, including the United States, that the COVID-19 pandemic and other health concerns disproportionately impact racialized community members and those with who experience systemic, marginalizing barriers to healthcare access as well as precarious work; and

WHEREAS BC and Canada do not capture race-based or socioeconomic data, which effectively buries the impact of illness and disease on disproportionately impacted groups within the larger aggregated data, erasing opportunities to address health inequities; and

WHEREAS BC has experienced a lower than average illness and causality rate primarily because of evidence based data; and

WHEREAS racialized communities and advocates have been requesting that the province collect disaggregated data;

THEREFORE BE IT RESOLVED THAT the City of New Westminster write to the provincial and federal Ministers of Health requesting that they collect disaggregated data including race, socioeconomic class,

and disability that will allow for evidence-based health care and social program interventions; and

THAT the data are analyzed and interpreted with community leadership and input; and

THAT the data are collected with the intention of being understood as indicators of systemic and structural oppression to identify root causes of disparity; and

THAT this letter be forwarded to all BC municipalities asking to write their support as well.

We appreciate your consideration of this important matter.

Yours truly,

Jonathan X. Cote

Mayor

Cc: The Honourable Patty Hajdu, Federal Minister of Health
The Honourable Adrian Dix, British Columbia Minister of Health



AGENDA

City of Salmon Arm Regular Council Meeting

Monday, July 13, 2020 1:00 p.m.

[Public Session Begins at 2:30 p.m.] Council Chamber of City Hall 500 – 2 Avenue NE

7:00 p.m.
Salmon Arm Recreation Centre
Auditorium
2600 10 Avenue NE

		ET 3 6 3 62 3 62 4 4 4 4 4 4 4 4 4 4 4 4 4 4 4 4 4 4
Page #	Item #	Description
	1.	CALL TO ORDER
1 – 2	2.	IN-CAMERA SESSION
	3.	ACKNOWLEDGEMENT OF TRADITIONAL TERRITORY We acknowledge that we are gathering here on the traditional territory of the Secwepemc people, with whom we share these lands and where we live and work together.
	4.	ADOPTION OF AGENDA
	5.	DISCLOSURE OF INTEREST
3 - 12	6 . 1.	CONFIRMATION OF MINUTES Regular Council Meeting Minutes of June 22, 2020
13 - 16	7 . 1.	COMMITTEE REPORTS Development and Planning Services Committee Meeting Minutes of July 6, 2020
17 - 24	8. 1.	COLUMBIA SHUSWAP REGIONAL DISTRICT UPDATE Board in Brief – June 2020
	9.	STAFF REPORTS
25 – 26	1.	Acting Chief Financial Officer - RCMP Earned Retirement Benefit Repayment
27 – 30	2.	Director of Engineering and Public Works - Contract Award for Public Works Fuel Supply & Delivery
31 - 58	3.	Director of Corporate Services - Active Transportation Task Force Member Appointments

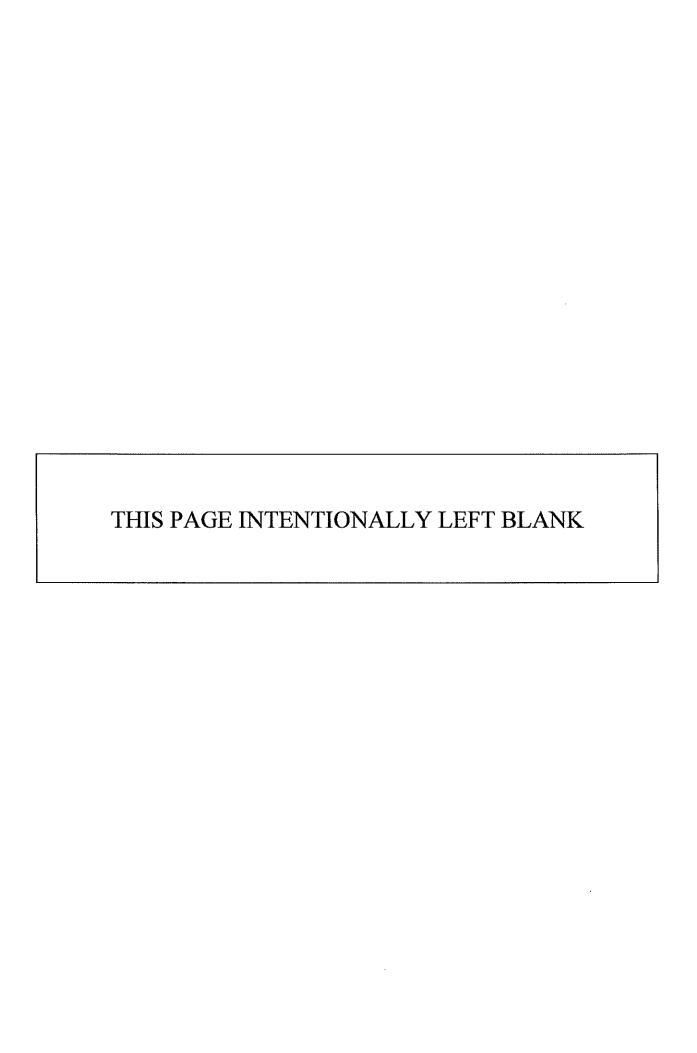
	10.	INTRODUCTION OF BYLAWS
59 – 136	1.	City of Salmon Arm Land Use Contract Termination Bylaw No. 4400 [LUC M61302; M17793 and M66216] – First and Second Readings
137 – 140	2.	City of Salmon Arm 2020 Tax Sale Deferral Bylaw No. 4402 – First, Second and Third Readings
141 – 156	3.	City of Salmon Arm Zoning Amendment Bylaw No. 4398 [ZON-1177; Wood Creek Construction Ltd./Zimmerman, V; 1181 17 Avenue SE; R1 to R-8] – First and Second Readings
	11.	RECONSIDERATION OF BYLAWS
	12.	CORRESPONDENCE
157 – 158	1.	Informational Correspondence
	13.	NEW BUSINESS
159 – 162	14. 1.	PRESENTATIONS / DELEGATIONS Presentation 4:00 – 4:15 p.m. (approximately)
		Staff Sergeant West, Salmon Arm RCMP Detachment - Quarterly Policing Report April - June 2020
	15.	COUNCIL STATEMENTS
	16.	SALMON ARM SECONDARY YOUTH COUNCIL
	17.	NOTICE OF MOTION
	18.	UNFINISHED BUSINESS AND DEFERRED / TABLED ITEMS
	19.	OTHER BUSINESS
	20.	QUESTION AND ANSWER PERIOD

7:00 p.m.

Salmon Arm Recreation Centre Auditorium 2600 10 Avenue NE

Page #	Item #	Description
	21.	DISCLOSURE OF INTEREST
	22.	HEARINGS
163 - 192	1.	Development Permit No. DP-427 [Habitat for Humanity / GTA Architecture Ltd.; 1351 10 Avenue NE]
	23.	STATUTORY PUBLIC HEARINGS
193 – 208	1.	Official Community Plan Amendment No. OCP4000-42 [Edelweiss Properties Inc./Timberline Solutions/Baer, J.; 220 Okanagan Avenue SE; CC to HR]
209 – 210	2.	Zoning Amendment Bylaw No. ZON-1175 [Edelweiss Properties Inc./Timberline Solutions/Baer, J.; 220 Okanagan Avenue SE; C-2 to R-5] [See item 23.1 for Staff Report]
211 - 282	3.	Zoning Amendment Application No. ZON-1171 [11604895 BC Ltd./G. Arsenault; 70 & 210 11 Street SE; R1/R4 to R4]
	24.	RECONSIDERATION OF BYLAWS
283 – 286	1.	City of Salmon Arm Official Community Plan Amendment Bylaw No. 4393 [OCP4000-42; Edelweiss Properties Inc./Timberline Solutions/Baer, J.; 220 Okanagan Avenue SE; CC to HR] – Third Reading
287 - 290	2.	City of Salmon Arm Zoning Amendment Bylaw No. 4394 [ZON-1175; Edelweiss Properties Inc./Timberline Solutions/Baer, J.; 220 Okanagan Avenue SE; C-2 to R-5] – Third Reading
291 - 294	3.	City of Salmon Arm Zoning Amendment Bylaw No. 4378 [ZON-1171; 11604895 BC Ltd./ G. Arsenault; 70 & 210 11 Street SE; R1/R4 to R4] – Third Reading
	25.	QUESTION AND ANSWER PERIOD
295 - 296	26.	ADJOURNMENT

The Chair reserves the right to establish procedural rules for the Public Hearing pursuant to Section 465(3) of the Local Government Act.



Item 2.

CITY OF SALMON ARM

Date: July 13, 2020

Moved: Councillor Lindgren

Seconded: Councillor Cannon

THAT: pursuant to Section 90(1) of the Community Charter, Council move In-Camera.

Vote Record

- □ Carried Unanimously
- □ Carried
- □ Defeated
- □ Defeated Unanimously Opposed:
 - □ Harrison
 - □ Cannon
 - Eliason
 - □ Flynn
 - □ Lavery
 - □ Lindgren
 - □ Wallace Richmond

THIS PAGE INTENTIONALLY LEFT BLANK

Item 6.1

CITY OF SALMON ARM

Date: July 13, 2020

Moved: Councillor Wallace Richmond

Seconded: Councillor Lavery

THAT: the Regular Council Meeting Minutes of June 22, 2020, be adopted as circulated.

Vote Record

- Carried Unanimously
- Carried
- Defeated
- □ Defeated Unanimously

Opposed:

- Harrison
- Cannon
- Eliason
- Flynn
- Lavery
- Lindgren
- Wallace Richmond

REGULAR COUNCIL

Minutes of a Regular Meeting of Council of the City of Salmon Arm commenced the Council Chambers and by electronic means as authorized by Ministerial Order M192, at 1:30 p.m. and reconvened at 2:30 p.m. of the City Hall, 500 – 2 Avenue NE, Salmon Arm, British Columbia on Monday, June 22, 2020.

PRESENT:

Mayor A. Harrison Councillor D. Cannon Councillor K. Flynn

Councillor C. Eliason (participated remotely) (entered the meeting at 2:35 p.m.)

Councillor T. Lavery (participated remotely)

Councillor S. Lindgren

Councillor L. Wallace Richmond (participated remotely)

Chief Administrative Officer C. Bannister

Director of Corporate Services E. Jackson (participated remotely)

Director of Engineering & Public Works R. Niewenhuizen

Director of Development Services K. Pearson

Acting Chief Financial Officer T. Tulak (participated remotely)

Recorder C. Simmons

1. CALL TO ORDER

Mayor Harrison called the meeting to order at 1:30 p.m.

2. IN-CAMERA SESSION

0229-2020

Moved: Councillor Flynn Seconded: Councillor Lavery

THAT: pursuant to Section 90(1) of the Community Charter, Council move In-

Camera.

CARRIED UNANIMOUSLY

Council moved In-Camera at 1:30 p.m. Council returned to Regular Session at 2:25 p.m. Council recessed until 2:32 p.m.

3. ACKNOWLEDGEMENT OF TRADITIONAL TERRITORY

Mayor Harrison read the following statement: "We acknowledge that we are gathering here on the traditional territory of the Secwepemc people, with whom we share these lands and where we live and work together."

5

4. REVIEW OF AGENDA

Additional information under item 12.1.2 S. Ridout – email dated June 14, 2020 – 5G What you need to know.

Addition under item 12.3 G. Forman - email dated June 22, 2020 - Parking on Alexander Street.

5. <u>DISCLOSURE OF INTEREST</u>

Councillor Flynn declared a conflict of interest with item 14.1 as Sk'atsin Silvatech Ventures LLP is a client of his firm.

6. CONFIRMATION OF MINUTES

1. Regular Council Meeting Minutes of June 8, 2020

0230-2020

Moved: Councillor Lindgren

Seconded: Councillor Wallace Richmond

THAT: the Regular Council Meeting Minutes of June 8, 2020, be adopted as

circulated.

CARRIED UNANIMOUSLY

7. COMMITTEE REPORTS

1. <u>Development and Planning Services Committee Meeting Minutes of June 15, 2020</u>

0231-2020

Moved: Councillor Cannon Seconded: Councillor Lindgren

THAT: the Development and Planning Services Committee Meeting Minutes of

June 15, 2020, be received as information.

Councillor Eliason entered the meeting at 2:35 p.m.

CARRIED UNANIMOUSLY

2. Downtown Parking Commission Meeting Minutes of June 16, 2020

0232-2020

Moved: Councillor Eliason

Seconded: Councillor Wallace Richmond

THAT: the Downtown Parking Commission Meeting Minutes of June 16, 2020, be

received as information.

CARRIED UNANIMOUSLY

0233-2020

Moved: Councillor Eliason Seconded: Councillor Flynn

THAT: two hour parking be established in the downtown area with the exception of Alexander Street NE from the TCH to Lakeshore Drive NE, which would

remain at one hour parking.

<u>CARRIED</u> Councillor Lavery Opposed

8. **COLUMBIA SHUSWAP REGIONAL DISTRICT UPDATE**

9. **STAFF REPORTS**

1. Director of Engineering and Public Works - Municipal Asset Management Grant, Establishing Salmon Arm's Asset Management Program

0234-2020

6

Moved: Councillor Flynn Seconded: Councillor Cannon

THAT: Council authorize submission of a grant application under the Federation of Canadian Municipalities (FCM) Municipal Asset Management Program (MAMP), to help establish the City's Asset Management Program project

estimated cost \$50,000.00 plus taxes.

CARRIED UNANIMOUSLY

10. **INTRODUCTION OF BYLAWS**

1. City of Salmon Arm Zoning Amendment Bylaw No. 4378 [ZON-1171; 11604895 BC Ltd./ G. Arsenault; 70 & 210 11 Street SE; R1/R4 to R4] - First and Second Readings

0235-2020

Moved: Councillor Cannon Seconded: Councillor Flynn

THAT: the bylaw entitled City of Salmon Arm Zoning Amendment Bylaw No.

4378 be read a first and second time;

AND THAT: the Public Hearing be held at the Salmon Arm Recreation Centre on July 13, 2020;

AND THAT FURTHER THAT: Final Reading of the Bylaw be withheld subject to:

- 1) Approval by the Ministry of Transportation and Infrastructure;
- Registration of Section 219 Land Title Act Covenants addressing the following:
 - Provincial Riparian Areas Protection Regulations, including the protection of a 30 m Streamside Protection and Enhancement Area;
 - ii. Approximately 1,733 m² of land for a City Road Reserve over the portion of Lot 1 shown on Plan B4487 consistent with the of 4 Avenue SE Advanced Street Plan prepared by Lawson Engineering (Drawing 11-45 - Dated December 12, 2019) -FURTHER TO THAT, the applicant be compensated by the City in the amount of \$35,000 for the Road Reserve;
 - iii. No Subdivision or Development Permit approval until a Traffic Impact Analysis (TIA) is provided to the satisfaction of the City Engineer with acknowledgement that the owner/applicant is responsible for any and all off-site improvements recommended by the TIA; and

10. INTRODUCTION OF BYLAWS - continued

- 1. City of Salmon Arm Zoning Amendment Bylaw No. 4378 [ZON-1171; 11604895 BC Ltd./G. Arsenault; 70 & 210 11 Street SE; R1/R4 to R4] First and Second Readings continued
 - iv. No Subdivision or Development Permit approval until a suitable area and location of land (minimum 5% of the gross area of the subject properties) are secured by the City either by dedication or Statutory Right of Way for a Greenway/Trail linkage from Trail Plan KAP53467 to 11 Street SE and a portion of a future Neighbourhood Park.

CARRIED UNANIMOUSLY

0236-2020

Moved: Councillor Lavery Seconded: Councillor Lindgren

THAT: the Potentially Hazardous Areas Development Permit (which is to include

Geotechnical Analysis) be referred to City Council for approval.

CARRIED

Councillor Cannon and Flynn Opposed

11. RECONSIDERATION OF BYLAWS

1. <u>City of Salmon Arm Official Community Plan Amendment Bylaw No. 4393 [OCP4000-42; Edelweiss Properties Inc./Timberline Solutions/Baer, J.; 220 Okanagan Avenue SE; CC to HR] – Second Reading</u>

0237-2020

Moved: Councillor Cannon Seconded: Councillor Flynn

THAT: Pursuant to Section 475 of the Local Government Act, Council has considered this Official Community Plan amendment after appropriate consultation with affected organizations and authorities;

AND THAT: Pursuant to Section 476 of the *Local Government Act*, Council has considered this Official Community Plan amendment after required consultation with School District No. 83;

AND THAT: Pursuant to Section 477 (3) (a) of the *Local Government Act*, Council has considered the amendment in conjunction with:

- 1) The Financial Plans of the City of Salmon Arm; and
- 2) The Liquid Waste Management Plan of the City of Salmon Arm;

AND THAT: the bylaw entitled City of Salmon Arm Official Community Plan Amendment Bylaw No. 4393 be read a second time;

AND FURTHER THAT: the Public Hearing, be held at the Salmon Arm Recreation Centre on July 13, 2020.

11. RECONSIDERATION OF BYLAWS - continued

2. <u>City of Salmon Arm Zoning Amendment Bylaw No. 4394 [ZON-1175; Edelweiss Properties Inc./Timberline Solutions/Baer, J.; 220 Okanagan Avenue SE; C-2 to R-5] - Second Reading</u>

0238-2020

Moved: Councillor Cannon Seconded: Councillor Flynn

THAT: the bylaw entitled City of Salmon Arm City of Salmon Arm Zoning

Amendment Bylaw No. 4394 be read a second time;

AND THAT: final reading be withheld subject to:

- 1) Ministry of Transportation and Infrastructure approval;
- Registration of a Section 219 Land Title Act restrictive covenant, restricting five residential dwelling units to rental units located on the subject property (220 Okanagan Avenue SE); and
- 3) Adoption of the associated Official Community Plan Amendment Bylaw;

AND FURTHER THAT: the Public Hearing, be held at the Salmon Arm Recreation Centre on July 13, 2020.

CARRIED UNANIMOUSLY

12. CORRESPONDENCE

- 1. <u>Informational Correspondence</u>
 - 5. Seale, Shuswap Naturalist Club email dated June 17, 2020 Shuswap Naturalist Club Project Removing Burdock Plants from Peter Jannink Park

0239-2020

Moved: Councillor Lindgren Seconded: Councillor Flynn

THAT: Council authorize the Shuswap Naturalist Club to remove the invasive burdock plants from Peter Jannink Park, in conjunction with the Shuswap Invasive

Species Society.

CARRIED UNANIMOUSLY

2. <u>L. Wong, Manager, Downtown Salmon Arm - letter dated June 15, 2020 - Alexander Street</u>

0240-2020

Moved: Councillor Flynn

Seconded: Councillor Lindgren

THAT: Council authorize the closure of Alexander Street from Hudson Avenue to Lakeshore Drive from 7:00 am to 4:00 pm on Saturdays from July 4, 2020 – September 5, 2020 as outlined in the letter from Downtown Salmon Arm dated June 15, 2020, subject to the provision of adequate liability insurance and adherence to the guidelines of the Provincial Health Officer;

AND THAT: Downtown Salmon Arm evaluate the closure of Alexander Street and report to Council in October 2020.

12. **CORRESPONDENCE** - continued

3. G. Forman - email dated June 22, 2020 - Parking on Alexander Street

Received for information.

13. **NEW BUSINESS**

Councillor Flynn declared a conflict of interest and left the meeting at 4:13 p.m.

14. **PRESENTATIONS**

Terry Smith, Sk'atsin Silvatech Ventures LLP, a Neskonlith Indian Band Subsidiary -1. Update on 2020 Community Resiliency Investment (CRI)

Terry Smith, Sk'atsin Silvatech Ventures LLP, a Neskonlith Indian Band Subsidiary provided an update on 2020 Community Resiliency Investment (CRI) activities and was available to answer questions from Council.

12. **CORRESPONDENCE - continued**

- 1. Informational Correspondence - continued
 - 4. M. Regier, Festival Co-ordinator, Shuswap Immigrant Services Society - letter dated June 17, 2020 - Revised Plan for the Multicultural Festival

0241-2020

Moved: Councillor Wallace Richmond

Seconded: Councillor Cannon

THAT: Council authorize the revised plan for the Multicultural Festival on August 22, 2020, subject to the provision of adequate liability insurance and adherence to the guidelines of the Provincial Health Officer.

CARRIED UNANIMOUSLY

15. COUNCIL STATEMENTS

Mayor Harrison left the meeting at 4:43 p.m.

Deputy Mayor Cannon assumed the Chair at 4:43 p.m.

Mayor Harrison returned to the meeting at 4:45 p.m. and reassumed the Chair.

0242-2020

Moved: Councillor Eliason Seconded: Councillor Cannon

THAT: provisions be made to allow parking payments to the City by credit card,

phone and/or Interac payment.

Councillor Lindgren left the meeting at 4:55 p.m. and returned at 4:58 p.m.

16. SALMON ARM SECONDARY YOUTH COUNCIL

17. NOTICE OF MOTION

18. UNFINISHED BUSINESS AND DEFERRED/TABLED ITEMS

19. OTHER BUSINESS

1. A. Morris - email and attachments dated April 20, 2020 - Nuclear Weapons Disaster [deferred from April 27, 2020 Regular Council Meeting] and A. Morris - email and attachments dated June 15, 2020 - Towards the Elimination of Nuclear Weapons

Motion deferred from April 27, 2020 Regular Council Meeting

0166-2020

Moved: Councillor Lavery

Seconded: Councillor Wallace Richmond

THAT: Mayor Harrison provide a letter in support of Canada making nuclear arms

control and disarmament a national priority.

A Morris, on behalf of the Salmon Arm Ecumenical KAIROS Committee requested that the letter of support also urge Canada to work toward achieving an international consensus that will save the Non-Proliferation Treaty at its 2020 Review Conference.

CARRIED UNANIMOUSLY

2. Child Care Needs Assessment & Action Plan

Received for information.

20. QUESTION AND ANSWER PERIOD

Council held a Question and Answer session with the members of the public present.

The Meeting recessed at 5:14 p.m.

The Meeting reconvened at 7:00 p.m.

PRESENT:

Mayor A. Harrison

Councillor D. Cannon

Councillor K. Flynn

Councillor C. Eliason (participated remotely)

Councillor T. Lavery (participated remotely)

Councillor S. Lindgren

Councillor L. Wallace Richmond (participated remotely)

Chief Administrative Officer C. Bannister

Director of Corporate Services E. Jackson (participated remotely)

Director of Engineering & Public Works R. Niewenhuizen

Director of Development Services K. Pearson

Acting Chief Financial Officer T. Tulak (participated remotely)

Recorder C. Simmons

21. <u>DISCLOSURE OF INTEREST</u>

22. <u>HEARINGS</u>

1. <u>Development Variance Permit Application No. VP-516 [CND Framing/Skjerpen, M.; 941 – 8 Avenue NE; Setbacks]</u>

0243-2020

Moved: Councillor Cannon Seconded: Councillor Flynn

THAT: Development Variance Permit No. VP-516 be authorized for issuance for Lot A, Section 14, Township 20, Range 10, W6M, KDYD, Plan 12703 Except Plans KAP71482 and EPP5318 to vary the provisions of Zoning Bylaw No. 2303 as

follows:

1. Section 6.10.2. – R-1 Single Family Residential Zone – reduce the minimum setback to a rear parcel line from 6.0 m (19.7 ft) to 5.0 m (16.4 ft) to allow for the siting of a new single family dwelling.

The Director of Development Services explained the proposed Development Variance Permit Application.

Submissions were called for at this time.

M. Skjerpen, the applicant, outlined the application and was available to answer questions from Council.

Following three calls for submissions and questions from Council, the Hearing was closed at 7:04 p.m. and the motion was:

CARRIED UNANIMOUSLY

23. STATUTORY PUBLIC HEARINGS

24. RECONSIDERATION OF BYLAWS

25. QUESTION AND ANSWER PERIOD

Council held a Question and Answer session with the members of the public present.

2. IN-CAMERA SESSION – continued

0244-2020

Moved: Councillor Cannon

Seconded: Councillor Flynn

THAT: pursuant to Section 90(1) of the Community Charter, Council move In-

Camera.

Council moved In-Camera at 7:06 p.m. Council returned to Regular Session at 7:47 p.m.

26.	AID)	OU	IRN	IMEN	ľ

0245-2020

Moved: Councillor Flynn Seconded: Councillor Cannon

THAT: the Regular Council Meeting of June 22, 2020, be adjourned.

CARRIED UNANIMOUSLY

The meeting adjourned at 7:47 p.m.	CERTIFIED CORRECT:
	CORPORATE OFFICER
Adopted by Council the day of , 2020.	MAYOR

Item 7.1

CITY OF SALMON ARM

Date: July 13, 2020

Moved: Councillor Wallace Richmond

Seconded: Councillor Cannon

THAT: the Development and Planning Services Committee Meeting Minutes of July 6, 2020, be received as information.

Vote Record

- □ Carried Unanimously
- □ Carried
- Defeated
- ☐ Defeated Unanimously Opposed:
 - Harrison
 - □ Cannon
 - □ Eliason
 - u Flynn
 - □ Lavery
 - □ Lindgren
 □ Wallace Richmond

DEVELOPMENT AND PLANNING SERVICES COMMITTEE

Minutes of a Meeting of the Development and Planning Services Committee of the City of Salmon Arm held in Council Chambers and by electronic means by Ministerial Order M192, on Monday, July 6, 2020.

PRESENT:

Mayor A. Harrison

Councillor D. Cannon

Councillor K. Flynn

Councillor C. Eliason (participated remotely) (left the meeting at 9:13 a.m.)

Councillor T. Lavery (participated remotely)

Councillor S. Lindgren

Councillor L. Wallace Richmond (participated remotely)

Chief Administrative Officer C. Bannister

Director of Corporate Services E. Jackson (participated remotely)

Director of Engineering & Public Works R. Niewenhuizen

Director of Development Services K. Pearson

Fire Chief B. Shirley

Manager of Permits & Licensing M. Roy

Recorder B. Puddifant

ABSENT:

1. CALL TO ORDER

Mayor Harrison called the meeting to order at 8:06 a.m.

2. ACKNOWLEDGEMENT OF TRADITIONAL TERRITORY

Mayor Harrison read the following statement: "We acknowledge that we are gathering here on the traditional territory of the Secwepemc people, with whom we share these lands and where we live and work together."

3. REVIEW OF THE AGENDA

4. <u>DISCLOSURE OF INTEREST</u>

5. REPORTS

1. Zoning Amendment Application No. ZON-1177 [Wood Creek Construction Ltd./Zimmerman, V.; 1181 17 Avenue SE; R-1 to R-8]

Moved: Councillor Cannon Seconded: Councillor Flynn

THAT: the Development and Planning Services Committee recommends to Council that a bylaw be prepared for Council's consideration, adoption of which would amend Zoning Bylaw No. 2303 by rezoning Lot 34, Section 12, Township 20,

5. REPORTS - continued

1. Zoning Amendment Application No. ZON-1177 [Wood Creek Construction Ltd./Zimmerman, V.; 1181 17 Avenue SE; R-1 to R-8] - continued

Range 10, W6M, KDYD, Plan EPP83069 from R-1 (Single Family Residential Zone) to R-8 (Residential Suite Zone).

V. Zimmerman, the applicant was available to answer questions from the Commmitte.

CARRIED UNANIMOUSLY

2. <u>Development Permit Application No. DP-427 [Habitat for Humanity/GTA Architecture Ltd.; 1351 10 Avenue NE; Multi-Family Residential]</u>

Moved: Councillor Lindgren

Seconded: Councillor Flynn

THAT: the Development and Planning Services Committee recommends to Council that Development Permit No. 427 be authorized for issuance for Lot B, Section 13, Township 20, Range 10, W6M, KDYD, Plan KAP70506 (1351 10 Avenue NE) in accordance with the elevations and site plan attached in Appendix 5 to the Staff Report dated June 29, 2020;

AND THAT: Development Permit No. 427 include the following variance to Zoning Bylaw No. 2303:

1. Section 10.9.3 – reduce the northwest interior side parcel line setback from 2.4 metres to 1.4 metres as shown in the site plan attached in Appendix 5 to the Staff Report dated June 29, 2020;

AND FURTHER THAT: Issuance of Development Permit No. 427 be withheld subject to the receipt of an irrevocable Letter of Credit in the amount of 125% of a landscaper's estimate for completion of landscaping.

R. Bestoon, agent for the applicant was available to answer questions from the Committee.

CARRIED UNANIMOUSLY

6. PRESENTATIONS

1. <u>Director of Development Services - Wildfire Management & Development Permit Area</u>

<u>Considerations</u>

Councillor Flynn left the meeting at 8:47 a.m. and returned at 8:50 a.m.

K. Pearson, Director of Development Services provided an overview of the Wildfire Management & Development Permit Area proposal and was available to answer questions from the Committee.

7. FOR INFORMATION

8. <u>IN CAMERA</u>

Moved: Councillor Flynn Seconded: Councillor Cannon

THAT: the Development and Planning Services Committee move In-Camera.

CARRIED UNANIMOUSLY

The Development and Planning Services Committee moved In-Camera at 8:53 a.m. and recessed until 9:00 a.m.

9. <u>LATE ITEMS</u>

10. ADJOURNMENT

at their Regular Meeting of

Moved: Councillor Lavery Seconded: Councillor Flynn

THAT: the Development and Planning Services Committee meeting of July 6, 2020,

be adjourned.

CARRIED UNANIMOUSLY

The meeting adjourned at 9:44 a.m.	
	Mayor Alan Harrisor Chair
Minutes received as information by Council	

, 2020.

Item 8.1

CITY OF SALMON ARM

Date: July 13, 2020

Board in Brief - June 2020

Vote	Record
------	--------

- ☐ Carried Unanimously
- □ Carried
- □ Defeated
- ☐ Defeated Unanimously Opposed:
 - □ Harrison
 - Cannon
 - □ Eliason
 - □ Flynn
 - □ Lavery
 - □ Lindgren
 - □ Wallace Richmond

Caylee Simmons

From:

Columbia Shuswap Regional District <communications@csrd.bc.ca>

Sent:


June-25-20 9:29 AM

To:

Caylee Simmons

Subject:

#YourCSRD - June 2020



#YourCSRD - June 2020

June 2020





Web version

Highlights from the Regular Board Meeting

Committee of the Whole

Policy Update 2020

The CSRD Committee of the Whole met to review policy and bylaw initiatives completed over the course of the past year and look at those that will be advanced over the course of the next year. The Board also set its next annual policy session to take place in June 2021. **View report**.

Policy No. F-03 Community Works Fund - Expenditure of Monies

In regards to this policy, the Board approved a motion that the supplemental funds from a one-time gas tax allocation be 50% allocated to the strategic opportunities fund and 50% allocated to the all electoral areas fund. They also approved a motion for staff to review the Community Works Fund Policy as a whole and bring it back to the July 16, 2020 Board meeting.



The Committee made four recommendations to the Board including: that no changes be made to the current Policy A-67 Code of Ethics; that Policy A-16 Mailing Lists be rescinded; that Policy A-73 Employee Service Recognition be endorsed and; that Policy A-81 Privacy Breach be endorsed.

Announcements

CSRD Phased Office Reopening Plans - New operating hours

Directors discussed the office re-opening for shortened hours each day, from 10 AM until 2 PM until the end of June. As of Monday, July 6, 2020, the office will resume regular business hours from 9 AM to 4 PM. Appointments are still strongly encouraged. CSRD staff also remain available by email and phone during regular business hours from 9 AM to 4 PM. The CSRD's reopening plans are subject to change based on Provincial Health Orders.

Correspondence

<u>Letter from Minister of Municipal Affairs and Housing - Response to Chair Flynn - Revised</u> Request for Restructure Planning Grant Funding, Scotch Creek, Electoral Area F, Governance/Pre-Incorporation Study (May 21, 2020)

The Board received a letter from Selina Robinson, Minister of Municipal Affairs and Housing regarding a revised request for an Electoral Area F, Governance/Pre-Incorporation Study. Electoral Area F Director Jay Simpson will meet with community members and discuss the letter before a formal motion to the Board can be drafted. **View letter.**

<u>Letter from Minister of Public Safety - Response to Chair Flynn - Newsome Creek Erosion</u> and Request for Mitigation Project (June 2, 2020)

The Board received a letter from Mike Farnworth, Minister of Public Safety in regards to the Newsome Creek Erosion and proposed mitigation works. They directed staff to apply for any provincial or federal funding programs that would apply to the works recommended in the Newsome Creek Feasibility Study. In addition, the Board will be issuing an invitation to Public Safety Minister Mike Farnworth to attend a Board meeting regarding Newsome Creek. **View letter.**

Letter from Okanagan-Kootenay Sterile Insect Release (June 2, 2020)

The Board agreed to support a motion to allow the program to borrow funds in the short term, if needed, to cover costs until tax requisitions are received by the program. View letter.

<u>Letter from City of Revelstoke Council - CBT Initiatives and Affected Areas Proposed</u> <u>Funding Allocations (June 10, 2020)</u>

The Board approved the allocation of grants valued at \$384,056 from the Columbia Basin Trust Community Initiatives and Affected Areas Program for 2020 as recommended. **View letter.**

Committee reports

Annual Milfoil Report 2019

Hamish Kassa, Environmental Services Coordinator, reviewed the program for the Board, including information that 22.3 tonnes of milfoil was harvested from the Shuswap watershed in 2019. **View report.**

Actions arising from EAD meeting minutes of May 26, 2020

The Board passed a motion to reconsider live streaming or other options to provide the public with video recordings of CSRD Board meetings. Staff will now come up with options for the Board to review.

The Board approved an increase in internet allowance for Electoral Area Directors from \$30 to \$50. The Board directed CSRD staff to investigate the idea of allowing commercial vendors in CSRD parks.

Endorse recommendations from June 18, 2020 Committee of the Whole

The Board agreed to endorse all recommendations including:

that no changes be made to the current Policy A-67 Code of Ethics;

that Policy A-16 Mailing Lists be rescinded;

that Policy A-73 Employee Service Recognition be endorsed and;

that Policy A-81 Privacy Breach be endorsed.

Business General & Business by Area

FCM Asset Management Grant Application

The Board authorized an application for a Federation of Canadian Municipalities (FCM) Program Grant Opportunity in the Municipal Asset Management Program in an amount up to \$50,000 to support the development of an Asset Management Plan for its Community Water Systems. **View report.**

Milfoil Truck Chassis Replacement - Recommendation for Award

The Board agreed to purchase a 2012 Peterbilt 367 Tandem Cab and Chassis for a total cost of \$81,850 plus applicable taxes. **View report.**

Elector Assent for Shuswap Watershed Council Service Continuation as a Permanent Service

Due to new information provided by the Ministry of Municipal Affairs and Housing, CSRD Board supported in principle their offer regarding extension of the Shuswap Watershed Council Service with the consent of the participants, rather than approval of the electors, with specific conditions: the date of termination of the service could be extended by no more than three years (ending in 2023 or earlier);

the maximum annual requisition limit must be maintained at the existing level (\$180,000); and that future amendments to extend the service or make the service permanent would require approval of the electors.

A revised bylaw will be brought to the July 16, 2020 Board meeting. View letter. View press release.

<u>Director Simpson - Suggestion that Board invite MoTI and AIM Roads re Maintenance plans</u> for upcoming winter season

The Board agreed to invite a representative from AIM Roads and Ministry of Transportation and Infrastructure to either the August or September Board meeting.

Grant-in-Aid requests

The Board approved the allocation of grants from the 2020 Grant-in-Aid budgets including: Area A

\$5,200 Parson Community Hall Society (Community hall repairs).

Area C

\$22,500 Arts Council for the South Shuswap (arts and cultural programming).

\$12,000 Cedar Heights Community Association (retaining wall and site preparation).

\$4,650 Sorrento Village Farmer's Market (vault toilet).

\$2,000 Eagle Bay Community Association (portable sound system).

\$1,950 Blind Bay Citizens Patrol Society (start-up costs).

\$654 Notch Hill Cemetery Society (self-propelled mower).

Area D

\$2,000 Falkland Historical Society (maintenance and repairs).

Area F

\$1,200 Lakeview Centre Community Society (generator repair).

Electoral Area D Glenemma Trails Community Works Funds

The Board approved funding from the Electoral Area D Community Works Fund in the amount of \$230,000 plus applicable taxes for the construction of a trail head, trail system and recreational amenities at the Glenemma Trailhead and Day Use Area in the Yankee Flats Road area of Electoral Area D. **View report.**

Golden and District Recreation Centre Suction Line Replacement

The Board agreed to enter into an agreement with Complete Climate Control Inc. to supply and install new brine suction line piping for the new chiller at the Golden and District Recreation Centre for a total amount not to exceed \$70,810 plus applicable taxes. **View report.**

Golden/Area A - Aquatic Centre Feasibility Study

The Board approved motions to increase the scope of work for the current Aquatic Centre Feasibility Study consultant, HCMA Architecture + Design, at an additional cost of \$35,210 plus taxes. **View report.**

Director Demenok - Allocation of Grant in Aid Funds, Electoral Area C

The Board approved the allocation of \$15,000 from the 2020 Area C electoral Grant-in-Aids to the South Shuswap Chamber of Commerce for a Videography project, subject to Shuswap Tourism/Economic Development sign-off.

Administration Bylaws

Water System Rates and Regulation Bylaw Amendment

The Board adopted an amendment to the CSRD Waterworks Rates and Regulation Bylaw No. 5819, 2020 to set rates for the new bulk water fill station at the Sorrento-Blind Bay Park. **View report.**



LAND USE MATTERS

ALR Applications

Electoral Area E: Agricultural Land Commission (ALC) Application Section 20(3) - Non-farm Use (Walmart)

Walmart Canada, the owners of property at 3785 Malakwa Road are applying to the Agricultural Land Commission (ALC) for a non-farm use approval to allow for the marshalling of up to 50 trailers used to transport goods from Vancouver to Calgary. The application will be forwarded to the ALC with the Board's recommendation to deny it. **View report. View press release**.

Development Permits (DPs), Temporary Use Permits (TUPs) & Development Variance Permits (DVPs)

Electoral Area A: Development Variance Permit No. 641-38 (Schweizer)

The subject property is located at 891 McBeath Road, Nicholson. The applicants are applying to waive the requirement of Subdivision Servicing Bylaw No. 641 by varying the size of a parcel which may be subdivided without connection to community water and sewer services. They are also applying to waive the requirement that confirms the on-site disposal requirements of the Sewerage System Regulations of the Public Health Act can be satisfied for eight septic systems. In addition, the applicants want to waive the requirement that confirms each independent on-site water system must be capable of providing, year round, at least 2,275 litres of potable water per day that includes a residential dwelling unit. The Board discussed the application and voted to defer it until the July 16, 2020 Board Meeting. **View report.**

Electoral Area C: Development Variance Permit No. 701-97 (Collier)

The subject property is located at 4145 Eagle Bay Road in Electoral Area C. The owners are proposing to replace the existing garage with an addition to the single family dwelling on the northern waterfront portion of the subject property. The proposed addition requires a Development Variance Permit to vary the front parcel line setback from 5 m to 2.3 m. The Board approved issuance of the DVP. **View report.**

Zoning, OCP and Land Use Amendments

Electoral Area C: Electoral Area C Official Community Plan Amendment (Mancini) Bylaw No. 725-17 and South Shuswap Zoning Amendment (Mancini) Bylaw No. 701-95

The applicant has notified the CSRD that he would like to change the license for an existing medical cannabis cultivation facility, located at 1802 Trans-Canada Highway, Sorrento, to a cannabis micro cultivation license. The application is to redesignate a portion of the subject property from RR2 – Rural Residential to ID – Industrial and to rezone a portion of the subject property from RR4 – Rural Residential to CP – Cannabis Production to facilitate the proposed use. The Board gave the amendment second reading and delegated a public hearing. **View report.**

Electoral Area C: Electoral Area C Official Community Plan Amendment (Herald's Bay) Bylaw No. 725-20

The subject properties are located at 4990 Sunnybrae-Canoe Point Road and 5139 Sunnybrae-Canoe Point Road. The applicant would like to amend the Official Community Plan Bylaw No. 725 in order to subdivide the subject properties into two fee simple lots and a 14 lot residential bare land strata with two common properties and a lot line adjustment with 5174 Sunnybrae-Canoe Point Road. The bylaw amendments propose redesignating properties to RR2 (Rural Residential 2) with a site-specific regulation for density. The Board gave first reading to the application and directed staff to refer the bylaw to applicable agencies and First Nations. The applicant is also being requested to hold a public information meeting in the Herald's Bay Area before consideration of second reading. View report.

Electoral Area F: Setback Exception Bylaw Amendments

Development Services staff is proposing amendments to all three zoning bylaws in Electoral Area F:

Anglemont Zoning Bylaw No. 650 (Bylaw No. 650);

Magna Bay Zoning Bylaw No. 800 (Bylaw No. 800);

Scotch Creek/Lee Creek Zoning Bylaw No. 825 (Bylaw No. 825).

The amendments proposed would update the setback exceptions and sight plan regulations in all three bylaws to be the same as the Electoral Area B Zoning Bylaw No. 851 (Bylaw No. 851) for consistency between bylaws; allow a setback exception for eaves and gutters; and simplify site triangle regulations. The Board gave first reading to the application and directed staff to refer the bylaw to applicable agencies and First Nations. **View report**.

Release of In-Camera Resolutions

The Board approved entering into an agreement with FCAPX - a Division of Roth Iams Ltd. to complete facility condition assessments for five recreational facilities located within the Town of Golden for a total cost of \$23,797.50 plus applicable taxes and a contingency not to exceed \$15,000 for the optional value-added service of detailed equipment inventory and tagging.

NEXT BOARD MEETING

The Regular CSRD Board Meeting will be held Thursday, July 16, 2020 at 9:30 AM at the CSRD Boardroom, 555 Harbourfront Drive NE, Salmon Arm.

Due to COVID-19 physical distancing provisions, a maximum number of six citizens will be allowed to be in attendance on a first come, first served basis (no reservations).

The CSRD Boardroom will be the only part of the building accessible to the public during essential meetings and protocols to protect the health and well being of the public, staff and Directors will be in place.







Columbia Shuswap Regional District 555 Harbourfront Drive NE, PO Box 978 Salmon Arm, BC V1E 4P1 www.csrd.bc.ca | 250.832.8194 You are receiving this because you are currently involved in or were previously involved with one of the CSRD's programs; or have subscribed to the CSRD Newsletter. Unsubscribe THIS PAGE INTENTIONALLY LEFT BLANK

Item 9.1

CITY OF SALMON ARM

Date: July 13, 2020

Moved: Councillor

Seconded: Councillor

THAT: the City of Salmon Arm enter into an interest free payment plan with the RCMP to pay the 'Earned Retirement Benefit' amount of \$299,951 in annual payments of \$23,073 over the next thirteen (13) years.

۲	70	ŧο	R	20	Λť	d
•			10.1			

- Carried Unanimously
- □ Carried
- □ Defeated
- □ Defeated Unanimously

Opposed:

- □ Harrison
- Cannon
- □ Eliason
- □ Flynn
- □ Lavery
- Lindgren
- □ Wallace Richmond

SALMONARM

Date: July 3, 2020

To: Mayor Harrison and Members of Council From: Tracy Tulak, Acting Chief Financial Officer

Subject: RCMP Earned Retirement Benefit Repayment

Recommendation:

The City of Salmon Arm enter into an interest free payment plan with the RCMP to pay the 'Earned Retirement Benefit' amount of \$299,951 in annual payments of \$23,073 over the next thirteen (13) years.

Background:

On May 15, 2020, the City of Salmon Arm (City) received a letter from Brenda Butterworth-Carr, Assistant Deputy Minister and Director of Police Services. The letter was to inform the City on the resolution of three long-standing disputed items that had recently been resolved. The 'Earned Retirement Benefit' item resolution, results in an outstanding obligation from the City in the amount of \$299,951.

The City has been given two (2) payment options:

- 1) Payment in one lump sum payment of \$299,951.
- 2) Payment in equal installments over thirteen (13) years, in the amount of \$23,073 interest free, with the option of a lump sum payout at any time.

The City has been allocating surplus RCMP operating funds at year end to the RCMP Operating Reserve Account with the anticipation that a number of outstanding contract items would be resolved. The RCMP Operating Reserve Account currently has a balance of approximately \$489,650.

Retro Pay for RCMP members from January 1, 2017 forward, still remains an unresolved item. An estimated calculation of the Retro Pay amount has been calculated, but the amount has not been confirmed nor has a payment option been presented.

Conclusion

Staff recommend the interest free payment plan of annual installments over the next thirteen (13) years in the amount of \$23,073, funded from the RCMP Operating Reserve Account. Repaying the 'Earned Retirement Benefit' over thirteen (13) years will allow the City to maintain a healthy balance in the Reserve Account, should the Retro Pay be required to be paid in one lump sum.

Respectfully Submitted,

Tracy Tulak, CPA, CMA

Item 9.2

CITY OF SALMON ARM

Date: July 13, 2020

Moved: Councillor

Seconded: Councillor

THAT: Council accept the proposal received from RMA Fuel Ltd. at their quoted unit prices, as outlined in the staff report dated July 3, 2020, to undertake the supply of bulk fuels and related delivery services to the City of Salmon Arm Public Works for a three (3) year term starting August 1, 2020 thru July 31, 2023.

Vote Record

- □ Carried Unanimously
- Carried
- □ Defeated
- □ Defeated Unanimously Opposed:
 - Harrison
 - □ Cannon
 - □ Eliason
 - □ Flynn
 - □ Lavery
 - □ Lindgren
 - □ Wallace Richmond

SALMONARM

TO:

His Worship Mayor Harrison and Members of Council

FROM:

Robert Niewenhuizen, Director of Engineering and Public Works

PREPARED BY:

Darin Gerow, Manager of Roads & Parks

DATE:

July 3, 2020

SUBJECT:

CONTRACT AWARD - PUBLIC WORKS FUEL SUPPLY & DELIVERY

STAFF RECOMMENDATION

THAT:

Council accept the proposal received from RMA Fuel Ltd. at their quoted unit prices, to undertake the supply of bulk fuels and related delivery services to the City of Salmon Arm Public Works for a three (3) year term starting August 1, 2020 thru July 31, 2023.

BACKGROUND

City of Salmon Arm Public Works Yard, located at 100-30 Street SE currently has one (1) 25,000 Liter split fuel tank, for gasoline (12,500 Liter) and diesel (12,500 Liter). These re-fuel all ± 120 city owned vehicles and equipment. Historically these vehicles and equipment will utilize 130,000-140,000 Liters of diesel and 70,000-78,000 Liters of gasoline throughout a year.

Our current process to purchase fuel includes daily and weekly rack price checks and quotes from suppliers for delivery. This is quite onerous and time consuming due to our consumption and size of tanks. Rack pricing is the price at which refineries sell gasoline to their various clients, which fluctuate greatly.

Staff prepared a request for proposal, which we advertised on BC Bid and City's webpage for the supply of bulk fuels and related delivery services. On May 7, 2020, we received five (5) proposals as follows:

GASOLINE

Company	Delivery Charge	Service & Delivery Charge	Other	Total (before tax)
RMA Fuels Ltd	\$0.032 /L	\$0.012 /L	N/A	\$0.044 /L
Parkland Fuel Corporation	\$0.066 /L	\$0.050 /L	N/A	\$0.116 /L
Barry Beecroft Fuel Distributors Ltd.	Did not meet specifications			
Big Eddy Fuel Services	Did not meet specifications			
Co-op Armstrong Regional Cooperative		Did not meet spec	ifications	

DIESEL

Company	Delivery Charge	Service & Delivery Charge	Other	Total (before tax)
RMA Fuels Ltd	\$0.024 /L	\$0.012 /L	N/A	\$0.036 /L
Parkland Fuel Corporation	\$0.057 /L	\$0.050 /L	N/A	\$0.107 /L
Barry Beecroft Fuel Distributors Ltd.		Did not meet specif	fications	
Big Eddy Fuel Services		Did not meet specif	fications	
Co-op Armstrong Regional Cooperative		Did not meet speci	fications	

STAFF COMMENTS

Staff have reviewed all proposals in detail. Our single deliveries range in size from small to medium. Unfortunately, two of the companies required a minimum delivery that we could not meet. A third company had built in delivery charges, but offered an annual rebate, which was not guaranteed. This left two companies that met our specifications and requirements, Parkland Fuel Corporation and RMA Fuels Ltd.

RMA Fuels supplied the lowest delivery cost for supply of their fuel, in addition can offer weekly rack pricing which helps with time management for city staff, and providing better rates when fuel prices are known to increase. RMA Fuel Ltd. is based out of Nisku Alberta, but would deliver fuels from a storage facility in Armstrong.

Based on evaluations of staff, it is recommended that council accept the proposal received by RMA Fuel Ltd, to undertake the supply of bulk fuels and related delivery services to the City of Salmon Arm Public Works for three (3) year term starting August 1, 2020 thru July 31, 2023. RMA Fuel Ltd., with the option to renew for an additional two (2) years.

Respectfully submitted,

Rebert Niewenhuizen, AScT

Director of Engineering and Public Works

X:\Operations Dept\Public Works\Roads and Transportation\Fue1\2020 RFP\HWM - PW's Fuel Supply & Delivery.docx

THIS PAGE INTENTIONALLY LEFT BLANK

CITY OF SALMON ARM

Date: July 13, 2020

Director of Corporate Services - Active Transportation Task Force Member Appointments

Vote Record

- Carried Unanimously
- □ Carried
- □ Defeated
- Defeated Unanimously Opposed:
 - □ Harrison
 - Cannon
 - □ Eliason
 - □ Flynn
 - □ Lavery
 - □ Lindgren
 - □ Wallace Richmond

SALMONARM

TO:

His Worship Mayor Harrison and Members of Council

DATE:

July 7, 2020

SUBJECT:

Active Transportation Task Force Member Appointments

BACKGROUND:

At the May 25, 2020 Regular Council Meeting, the Active Transportation Task Force (ATTF) Terms of Reference (TOR) was adopted. The ATTF TOR specifies a membership that includes the following:

Membership: (16)

- Two (2) members of council as co-chairs
- One (1) member from Adams Lake Indian Band
- One (1) member from Neskonlith Indian Band
- One (1) member from Shuswap Trails Alliance
- One (1) member from Salmon Arm Economic Development Society
- One (1) member from Downtown Salmon Arm
- One (1) member from School District #83
- One (1) member from Interior Health
- One (1) member from Shuswap Cycle Club
- One (1) member from Greenways Liaison Committee
- One (1) member from Social Impact Advisory Committee
- Four (4) Citizens-At-Large including (1) member from the mobility aid community and (1) senior citizen.

Mayor Harrison and Councillor Lavery were appointed as co-chairs at the May 25, 2020 Meeting and the following organizations have submitted the names of their representatives and alternates:

- Shuswap Trails Alliance Phil McIntyre-Paul and Scott McKee (alternate)
- Salmon Arm Economic Development Society Lana Fitt and Jocelyne Johnson (alternate)
- Downtown Salmon Arm Craig Newnes, Lindsay Wong (alternate)
- School District #83 Marianne Van Buskirk, Amanda Krebs (alternate)

- Interior Health Anita Ely and Janelle Rimell (alternate)
- Shuswap Cycle Club David Major and Dan Capek (alternate)
- Greenways Liaison Committee Joe Johnson
- Social Impact Advisory Committee Kristy Smith

The Adams Lake and Neskonlith Indian Bands have not appointed representatives at this time.

Staff advertised the Citizen at Large positions in the newspaper, on the City website and Facebook page. Eight (8) applications (attached as Appendix A) were received by the June 30, 2020 closing date:

- Saralea Spence
- Kathy Atkins
- Camilla Papadimitropoulos
- Steve Fabro
- Jan Thingsted
- Blake Lawson
 - son Larry Clark
- Ivor Norlin

It is recommended that Council accept the representatives and alternates submitted by each organization and appoint three (3) of the above noted applicants to serve as Citizens at Large on the Active Transportation Task Force for a one (1) year term from September 1, 2020 to September 1, 2021. As none of the applicants indicated that they are representative of the mobility aid community, that position should remain vacant until it can be filled.

Respectfully Submitted,

Eyin/Jackson

Director of Corporate Services

Appendix A - Applications for Appointment to the Active Transportation Task Force

SALMONARM

Application for Appointment to the Active Transportation Task Force

The City of Salmon Arm is seeking applications for individuals with professional or personal interest in Active Transportation to join the Active Transportation Task Force.

The primary goal of the Active Transportation Task Force is to provide information and recommendations to Council that will guide the City in developing a modern Active Transportation Plan which will allow the City to position itself for potential funding opportunities from higher levels of government geared towards Active Transportation.

In order to assist the City Council in the selection and appointment of the task force membership, prospective members are requested to forward this completed application form and resume to City Hall by June 30, 2020 at 4:00 p.m. Applications can be mailed to Box 40, Salmon Arm, BC, V1E 4N2, faxed to 250-803-4042, sent by email to ejackson@salmonarm.ca or dropped off at City Hall, 500 – 2 Avenue NB.

Name Saralea Spence Civic address	_Number of years living in Salmon Arm 20+13
Mailing address (if different than above)	
Email address	
Telephone Hom Wo	
Occupation School Secretou	Ty .

Community Affiliations/Memberships
Salmon Arm Minor Baseball
Reasons for seeking Appointment
I was born in Salmon Arm and have lived 33 of
my 42 years here. Salmon Arm is a beautiful
place to live, work and play and offers unlimited
recreational opportunities. Unfortunately, it is
lacking the infrastructure for all citizens to
safely access our community.
I have lived in communities with multi-use
pathways and have seen the benefits that any
pathways and have seen the benefits that an active transportation lifestyle can provide to individuals, families and the community as a whole.
I, Saralla Spence hereby signify that I am willing to
accept an appointment to the Active Transportation Task Force.
26.June - 2020 Strenu
Date Signature •

The purpose of this form is to provide information which will assist City Council in knowing each candidate better. The person whose name is being put forward as a candidate must sign this application in order to signify that he or she would be willing to accept the appointment should it be made.

In order to be considered, this application must be returned to City Hall prior to 4:00 p.m. on <u>June</u> <u>30, 2020</u>.

CITY OF SALMONARM

Application for Appointment to the Active Transportation Task Force

The City of Salmon Arm is seeking applications for individuals with professional or personal interest in Active Transportation to join the Active Transportation Task Force.

The primary goal of the Active Transportation Task Force is to provide information and recommendations to Council that will guide the City in developing a modern Active Transportation Plan which will allow the City to position itself for potential funding opportunities from higher levels of government geared towards Active Transportation.


In order to assist the City Council in the selection and appointment of the task force membership, prospective members are requested to forward this completed application form and resume to City Hall by June 30, 2020 at 4:00 p.m. Applications can be mailed to Box 40, Salmon Arm, BC, V1E 4N2, faxed to 250-803-4042, sent by email to ejackson@salmonarm.ca or dropped off at City Hall, 500 – 2 Avenue NE.

Name Steve Fabro	Number of years living in Salmon Arm 26 years
Civic address	MARKET BURNESS OF THE STATE OF
Mailing address (if different than above)	Same
t f and a	
Email address	
Telephone Home	ork Cell
Occupation Driver Training	Instructor

Community Affiliations/Memberships
City of Salmon Arm- Greenways Ligison Committee-member
Shuswap Trail Alliance - member/volunteer Larch Hills Nordic Society - member/volunteer
harch Hills Nordic Society - member/ volunteer
- Shuswap Cycling Club- member/volunteer
Reasons for seeking Appointment Citizen-At-Large or Senior Citizen
With an extensive background in traffic
safety I will be able to assist the
Task Force in making sound, supportable
decisions
I am an active cyclistand trail user
I am an active cyclistand trail user with a solid knowledge of Salmon Arm's
green ways.
I,
June 24/20 Stew Falur
Date Signature
The nyuman of this form is to nyovide information which will essist City Council in Isopyring

The purpose of this form is to provide information which will assist City Council in knowing each candidate better. The person whose name is being put forward as a candidate must sign this application in order to signify that he or she would be willing to accept the appointment should it be made.

In order to be considered, this application must be returned to City Hall prior to 4:00 p.m. on <u>June</u> 30,2020.



Enthusiastic, results driven individual with a proven track record of providing positive customer experiences

Work Experience

<u>Driver Training Instructor - June 2019 - Present</u> <u>Direct Drive Driver Training - Salmon Arm, BC</u>

Providing customized driver training to suit the unique needs of each student.

<u>Sales Manager - Apr 2017 - Dec 2018</u> Jan Gray's Salmon Arm GM - Salmon Arm, BC

Coached and mentored a team of 4-5 salespersons resulting in steady sales growth and outstanding customer satisfaction results.

<u>Commercial Insurance Account Executive - Sept 2013 - Apr 2017</u> <u>HUB International - Salmon Arm, BC</u>

Created positive customer experiences while providing insurance products that met the needs of my clients. With 30 years insurance claims experience I understood the risks my clients faced and provided innovative products and solutions to help minimize those risks.

<u>Claims Office Manager - Jan 1994 - Sept 2011</u> <u>Insurance Corporation of British Columbia - Salmon Arm/Vernon BC</u>

Developed and led a team of 4 managers with 35 staff in two locations. We optimized customer service to over 80,000 customers in a service area exceeding 20,000 square kilometers. Managed and controlled claims costs in excess of \$15M/yr with an annual operating budget of \$2.5M. By fostering strong working relationships with 3 MLS's, 25 insurance brokers, 36 auto repair vendors and a large medical community we delivered high levels of customer satisfaction, consistently exceeding our targets.

Education

British Columbia Institute of Technology

Diploma of Technology, Financial Management and Insurance

Insurance Brokers Association of Canada

Canadian Accredited Insurance Broker Designation

Volunteer Experience

City of Salmon Arm - Greenways Liaison Committee - Fall 2019 - Present

Member - Citizen at Large

Larch Hills Nordic Society - 2015 - 2020

Race Announcer for numerous nordic ski races hosted by the Larch Hills Nordic Society. Races are 2-3 days and typically have 250+ participants.

Shuswap Trail Alliance - Board Member & Volunteer - 2010 - 2020

Volunteer Committee Member for Auction and Dance - 2010 - 2019

Board Member Feb 2011 - Dec 2015

Lewiston Ultra - 2018 - 2019

Race Announcer - 56km trail run from Sicamous to Salmon Arm with over 400 participants.

Salty Dog 6 Hour Enduro - 2008 - 2019

Race Announcer / Preride Co-ordinator - 6 hour enduro mountain bike race with over 700 participants.

Dancing with the Shuswap Stars - 2016 & 2017

Master of Ceremonies - Sold Out Fundraiser for Larch Hills Chalet Expansion. Over 450 attendees.

References

Will be provided upon request

SALMONARM

Application for Appointment to the Active Transportation Task Force

The City of Salmon Arm is seeking applications for individuals with professional or personal interest in Active Transportation to join the Active Transportation Task Force.

The primary goal of the Active Transportation Task Force is to provide information and recommendations to Council that will guide the City in developing a modern Active Transportation Plan which will allow the City to position itself for potential funding opportunities from higher levels of government geared towards Active Transportation.

In order to assist the City Council in the selection and appointment of the task force membership, prospective members are requested to forward this completed application form and resume to City Hall by June 30, 2020 at 4:00 p.m. Applications can be mailed to Box 40, Salmon Arm, BC, V1E 4N2, faxed to 250-803-4042, sent by email to ejackson@salmonarm.ca or dropped off at City Hall, 500 – 2 Avenue NE.

Name: Jan Thingsted	Number of years living in Salmon Arm: 12
Civic address:	CHARLES THE
Mailing address (if different	han above)
Email address	
Telephone Home:	Work: Cell_
Oggunation I and I lea Plans	Columbia Chuayran Paginal Diatrick

Community Amnadons/ Membersinps
Shuswap Trail Alliance Board Memmber - 2012 - present
Reasons for seeking Appointment
As a planner, parent, bike commuter and volunteer member of the STA, I have a keen
interest in seeing Salmon Arm move towards a future that enbraces active
transportation. I believe that latent demand for active transportation exists in Salmon
Arm and that an effective plan is neccessary to make it a reality. My education,
experience as a land use planner and STA Board member, and understanding of
Salmon Arm's existing road/trail network from a the perspecive of a cyclist, position
me well to assist in this initial AT plan scoping exercise.
I, San Thingsfed, hereby signify that I am willing to
accept an appointment to the Active Transportation Task Force.
Sume 23, 2929 Date Signature
The purpose of this form is to provide information which will assist City Council in knowing

The purpose of this form is to provide information which will assist City Council in knowing each candidate better. The person whose name is being put forward as a candidate must sign this application in order to signify that he or she would be willing to accept the appointment should it be made.

In order to be considered, this application must be returned to City Hall prior to 4:00 p.m. on <u>June</u> 30,2020.

SALMONARM

Application for Appointment to the Active Transportation Task Force

The City of Salmon Arm is seeking applications for individuals with professional or personal interest in Active Transportation to join the Active Transportation Task Force.

The primary goal of the Active Transportation Task Force is to provide information and recommendations to Council that will guide the City in developing a modern Active Transportation Plan which will allow the City to position itself for potential funding opportunities from higher levels of government geared towards Active Transportation.

In order to assist the City Council in the selection and appointment of the task force membership, prospective members are requested to forward this completed application form and resume to City Hall by June 30, 2020 at 4:00 p.m. Applications can be mailed to Box 40, Salmon Arm, BC, V1E 4N2, faxed to 250-803-4042, sent by email to ejackson@salmonarm.ca or dropped off at City Hall, 500 – 2 Avenue NE.

Name: Kathy Atkins

Number of years living in Salmon Arm – Lifetime (I was raised in Salmon Arm and surrounding areas such as Silver Creek, Celista, North Canoe.). I am 66 years old, in good health.

Civic address:	
Mailing address: Same	
Email address:	
Telephone Home:	Cell only, text or call

Occupation: Retired Teacher/Highschool Apprenticeship Counsellor

Community Affiliations/Memberships:

- Shuswap Trail
- Outdoor Hiking Clubs
- Federation of Canadian Artists
- Artists Network.com
- Thompson Shuswap Chapter of the Federatuib if Canadian Artists
- SABNES (previously for 1 year)
- Volunteer in classroom South Canoe Outdoor School

Reasons for seeking Appointment

I am interested in the proposed transportation and planning initiatives in Salmon Arm, especially cycling, pedestrian and traffic calming initiatives. I would like to work with a team that looks at a Master Plan in those areas.

I don't have recent related experience. I do, however, have a Physical Geography degree, which in part included studies in economic and social geography. Some coursework/discussions at that time included approaches to the study of human geography, environmental and social behaviors.

I, Kathy Atkins, hereby signify that I am willing to accept an appointment to the Active Transportation Task Force.

I look forward to hearing back as to who has been selected for this position.

Best regards.

Kathy Atkins

June 23, 2020

Date Signature

The purpose of this form is to provide information which will assist City Council in knowing each candidate better. The person whose name is being put forward as a candidate must sign this application in order to signify that he or she would be willing to accept the appointment should it be made.

In order to be considered, this application must be returned to City Hall prior to 4:00 p.m. on June 30, 2020.

Community Affiliations/Memberships	
Shuswap Construction Industry Professiona	ls
Salmon Arm Chamber of Commerce	
Engineers and Geo-scientists of BC	
Previously Member of Salmon Arm Volunte	eer Fire Department
Reasons for seeking AppointmentI am seeking appointment in this position fo	or both professional and personal reasons.
As a long-time resident of Salmon Arm, and	a father of three young children; active
transportation is important to me and my fa	mily. My family actively utilizes the
many amazing amenities that the City curre	ently has, and I wish to communicate my
my personal and professional opinions on h	now the Cities active transportation
funding, policies and planning continues. Fi	rom a professional perspective, I believe
my experience as a professional engineer pr	racticing in the area of municipal
engineering will be valuable in this position recent and relevant projects (i.e. two recent projects for the City of Vernon).	
L. Blake Lawson	hereby signify that I am willing to
accept an appointment to the Agricultural A	
June 1, 2020	BUUU
Date	Signature
The purpose of this form is to provide info	ormation which will assist City Council in knowing

The purpose of this form is to provide information which will assist City Council in knowing each candidate better. The person whose name is being put forward as a candidate must sign this application in order to signify that he or she would be willing to accept the appointment should it be made.

In order to be considered, this application must be returned to City Hall prior to 4:00 p.m. on <u>June</u> 30,2020.

SALMONARM

Application for Appointment to the Active Transportation Task Force

The City of Salmon Arm is seeking applications for individuals with professional or personal interest in Active Transportation to join the Active Transportation Task Force.

The primary goal of the Active Transportation Task Force is to provide information and recommendations to Council that will guide the City in developing a modern Active Transportation Plan which will allow the City to position itself for potential funding opportunities from higher levels of government geared towards Active Transportation.

In order to assist the City Council in the selection and appointment of the task force membership, prospective members are requested to forward this completed application form and resume to City Hall by June 30, 2020 at 4:00 p.m. Applications can be mailed to Box 40, Salmon Arm, BC, V1E 4N2, faxed to 250-803-4042, sent by email to ejackson@salmonarm.ca or dropped off at City Hall, 500 – 2 Avenue NE.

Name_Blak	e Lawson	Number of years living in Salmon Arm	22
Civic addres	s	THE HELLEN KO	
Mailing add	ress (if different than above))	
		\$2	_
Email addre	ss		
Telephone	Home	Work	
Occupation	Civil/Municipal Engineer		

CITY OF STARM

Application for Appointment to the Active Transportation Task Force

The City of Salmon Arm is seeking applications for individuals with professional or personal interest in Active Transportation to join the Active Transportation Task Force.

The primary goal of the Active Transportation Task Force is to provide information and recommendations to Council that will guide the City in developing a modern Active Transportation Plan which will allow the City to position itself for potential funding opportunities from higher levels of government geared towards Active Transportation.

In order to assist the City Council in the selection and appointment of the task force membership, prospective members are requested to forward this completed application form and resume to City Hall by June 30, 2020 at 4:00 p.m. Applications can be mailed to Box 40, Salmon Arm, BC, V1E 4N2, faxed to 250-803-4042, sent by email to ejackson@salmonarm.ca or dropped off at City Hall, 500 – 2 Avenue NE.

Name Larry Clar Civic address	Number of y	ears living in Salmon Arn	n_8_
Mailing address (if different tha	n above)		
Email address			
Telephone Home	Work	Cel	
Occupation Retired 5	chool adminis	trator.	

Community Affiliations/Memberships	y, 1 do not have any community anniations
or memberships in Salmon Arm as I have found it	challenging to get involved, but am
interested in this role to give back to my commun	ity.
Reasons for seeking Appointment Prior to movi	ng to Salmon Arm in 2017, I was very involved in
our community in Missisauga. I am keen to contri	bute to our new home community and have an
interest in transportation options and accessibility	. My skillset and experience has been in
project management, planning, idea generation, ir	novation, and business practices.
Combined, these skills position me well to speak to	o the practicality of planning and selecting
from potential options for transportation in our co	ommunity. Also, my husband and I are
planning to start a family and set roots in Salmon	Arm, so I have a specific interest in ensuring
Salmon Arm is positioned for the future transpor	tation needs of all residents.
L Camilla Papadimitropoulos	, hereby signify that I am willing to
accept an appointment to the Active Transportation	
	•
June 23, 2020	Camilla Papadimitropoulos
Date	Signature
The purpose of this form is to provide informate each candidate better. The person whose name is	•

application in order to signify that he or she would be willing to accept the appointment should it be made.

In order to be considered, this application must be returned to City Hall prior to 4:00 p.m. on June <u>30, 2020</u>.

SALMONARM

Application for Appointment to the Active Transportation Task Force

The City of Salmon Arm is seeking applications for individuals with professional or personal interest in Active Transportation to join the Active Transportation Task Force.

The primary goal of the Active Transportation Task Force is to provide information and recommendations to Council that will guide the City in developing a modern Active Transportation Plan which will allow the City to position itself for potential funding opportunities from higher levels of government geared towards Active Transportation.

In order to assist the City Council in the selection and appointment of the task force membership, prospective members are requested to forward this completed application form and resume to City Hall by June 30, 2020 at 4:00 p.m. Applications can be mailed to Box 40, Salmon Arm, BC, V1E 4N2, faxed to 250-803-4042, sent by email to ejackson@salmonarm.ca or dropped off at City Hall, 500 – 2 Avenue NE.

Name_Camilla Papadimitropo	oulos Number of	years living in Salmon Arm 3
Civic address		
Mailing address (if different th	nan above)	
P		
Email address	Sales de Same Sastin	office of Academic Academic
	Work	Cel Massau San
Telephone Home		

Community Affiliations/Memberships
PROBUC CLUB of Salmon arm
Reasons for seeking Appointment I have always been
Reasons for seeking Appointment I have always been interested in safety and transportation
from my first jub in Trollie Engrisering
from my first job in Troffic Engrisering in Victoria to my career in teaching
Indulrial Education and administration.
I was also the head of the Safety dept.
for School Dist 27 (Cariboo) where I was
trained to be a defensive driving instructor
for the school bus drivers.
I,
Date Date 27 2020 Signature
The purpose of this form is to provide information which will assist City Council in knowing
the purpose of this tofin is to provide information which will assist the Court in Microsoft

The purpose of this form is to provide information which will assist City Council in knowing each candidate better. The person whose name is being put forward as a candidate must sign this application in order to signify that he or she would be willing to accept the appointment should it be made.

In order to be considered, this application must be returned to City Hall prior to 4:00 p.m. on <u>June</u> 30, 2020.

Camilla Papadimitropoulos (nee Tapp), MBA, PMP

http://www.linkedin.com/in/camillapapa

WORK EXPERIENCE

Manager, Program Office, National EMR and Data Migration Teams

April 2019 - Present

Provider Solutions, TELUS Health, Kelowna, BC

- Led innovative changes to the Atlantic EMR implementation process in collaboration with clinical analyst, project management and learning specialist leaders, resulting in delivery of 106% of the 2019 RGU implementation target.
- Issue management of customer implementation challenges requiring active prioritization, risk management and detailed retrospective planning to improve the quality of migrations and to identify process improvement opportunities.
- Managed the Atlantic data team integration to become the MedAccess data migration team, consolidating process, standardizing reporting and working towards national processes.
- Formed an engaged team through workload balancing, cross training opportunities and personal development; fall 2019 Pulsecheck score 85% (up 31% from 2018).
- Gained an understanding of the clinician process and customer challenges during implementation through Project Marlin, a cross-team process improvement initiative.
- Supported National EMR team activities including Monthly Business Review metrics, bi-weekly EMR KPI reporting, Physician 2020 Pulsecheck action plan, Prescribel TOnboarding 2020 plan, and W3 sales playbook.

Program Manager, Winning Against Competitors

June 2017 — March 2019

Provider Solutions, TELUS Health, Toronto, ON

- Accountable for the WAC program, a multi-year effort to retain internal migration customers with incentive offers and product improvements, supported by improved internal processes (Eg. SFDC improvements and simplified pricing).
- Developed and validated a consistent set of national KPIs, with the engagement of regional and team leaders, which facilitated regular updates of leading and lagging indicators to the leadership to support in decision making,
- Collaboration with implementation, sales, marketing and product teams on go-to-market plans to identify gaps in the market and action plans to improve our response as one team.
- Presentations of program progress to senior leadership (Steering committee, regional working groups, product teams, and broader THPS team updates).
- Ownership for planning, risk management and delivery of projects supporting the program (eg PSS Mobile Viewer, and sunsetting of legacy MedAccess EMRs, MedTech and eBill).
- Supporting Provider-wide initiatives such as the People Leaders Forum, and the creation of the Save-a-Seat and Mentorship programs.

Business Analyst II

Provider Solutions, TELUS Health, Toronto, ON

September 2015 - May 2017

- Developed and implemented a project management framework to track and monitor priority projects within Provider Solutions through collaboration with project managers across the business resulting in improved leadership visibility, risk awareness and issue escalation.
- Managed daily headcount changes and requests, including understanding the funding availability, the business need and role objectives to justify the role for approval by the VP of Finance.
- Created a process and model to track capital timesheets to provide managers actual and forecasted expenditure to support resource decision-making, improving in year capital spend in 2016, and supporting 2017 budgeting.
- Generated professional presentations including Townhall presentations by the VP of Provider Solutions, weekly Provider Leadership Meeting presentations, and business case presentations reviewed by the CEO of TELUS.
- Utilized a wide network across TELUS Health to support managers in award nominations, People Leader's Forum monthly meetings, and hiring processes.

Administrative Resident

April 2015 - August 2015

Hamilton Health Sciences, Hamilton, ON

- Headed a project to analyze the current state of Alternate Level of Care rates at HHS by conducting data analysis, front line clinician interviews, and engaging leaders in strategy development to work towards reducing the overall rate.
- Participated in the Community Patient Centered Working Group and Steering Committee for the Our Healthy Future clinical services visioning project.
- Gained a perspective of corporate administration and the direction of Hamilton Health Sciences through involvement in Executive Council, Corporate Management, Board, Patient Flow Steering Committee and other Internal and external committee meetings.
- Created presentations and briefings for the executive and external stakeholders on a range of topics including Hamilton urban core, alternative level of care, ED admissions, and Health Links.

Camilla Papadimitropoulos (nee Tapp), MBA, PMP

http://www.linkedin.com/in/camillapapa

Health Business Consultant I

Transformation Services, TELUS Health, Toronto, ON

September 2014— April 2015

- Led the development and writing of six responses to requests for proposals for healthcare organizations, with success
 in five that had a total contract value in excess of \$100K.
- Simultaneously managed, organized and coordinated six open projects with healthcare clients across Southern Ontario working on Board retreats, strategic planning, and group facilitation.
- Proficient in all processes of successful project management including establishing scope, status reporting, execution on deliverables, and project conclusion.
- Created a revenue-forecasting document to set targets and measure progress to those targets for project progression, invoices values to clients, and project contract status.
- Designed and organized numerous agendas and structures for facilitated discussions with clients to meet their goals and objectives, while creating a positive experience for participants resulting in a beneficial summary report.

Analyst, Marketing and Communications McMaster Health Forum, Hamilton, ON

January - May 2014

- Oversaw project management of organization and implementation of the 5th anniversary amalgamation of events and products for public and other external and internal stakeholders with an emphasis on working with a diverse team.
- Planned and coordinated accreditation, marketing and logistics of a Health Systems Learning online course directed
 at researchers, students, journalists, policymakers and physicians; resulted in 200 registrants attending, meeting the
 pre-determined attendance targets.
- Conducted extensive research on healthcare leadership capacity within primary care to create a base knowledge source document for external stakeholders, which was utilized as an evidence brief for an in person stakeholder discussion.
- Recommended three focus areas of improvements for leadership training within Ontario, which were accepted and adapted by the project lead to shape the implementation goals of the stakeholder dialogue.
- Strategically planned and developed marketing and communication products for a large public health event regarding
 optimal aging strategies spanning three days with over 100 participants.

Research Assistant

May 2012 - December 2013

Manitoba Centre for Health Policy, Winnipeg, MB

- Developed two eBooks for EvidenceNetwork.ca, non-partisan website for healthcare information, comprised of Opinion/Editorial pieces; circulated to bookstores and implemented a marketing strategy; resulting in over 13K downloads of the first version.
- Planned and presented two webinars on the development of an electronic textbook and a beginners' guide to Twitter
 to top-level Canadian media and researchers resulting in expanded network and involvement with
 EvidenceNetwork.ca.
- Updated and modified the EvidenceNetwork.ca online presence; identified and initiated changes to improve website usability.
- Communicated with healthcare related individuals, non-government organizations and media members to advertise EvidenceNetwork.ca, increasing readership by 14% in one year.

EDUCATION

Master of Business Administration, Co-op, Health Services Management DeGroote School of Business, McMaster University, Burlington, ON

2015

Bachelor of Science, Biochemistry University of Manitoba, Winnipeg, MB 2013

ACCOMPLISHMENTS

TELUS LeadershipNow Participant

2019-2020

TELUS CHLOE Emerging Leader Award Winner, Vancouver

2018

Project Management Professional

April 2017

Resume

J. Ivor Norlin, M.Sc., RPBio., CPHI(C)



Salmon Arm, BC, V1E 2V1

Home:

Work;

E-mail:

Education

2011 Certificate in Performance Management

Faculty of Human & Social Development

University of Victoria, Victoria, BC

2006 Bachelor of Environmental Health (After-degree)

Faculty of Professional Education,

Concordia University College of Alberta, Edmonton, AB

2004 Master of Science

Environmental Biology & Ecology, Department of Biological Sciences

University of Alberta, Edmonton, AB

Thesis: Zooplankton and alternate states in western boreal wetland lakes.

1999 Bachelor of Science

Barth & Environmental Sciences, Major in Freshwater Science

Okanagan University College, Kelowna, BC

Work Experience

September 2017-present Manager, Drinking Water Program -- Interior Health

October 2011-September 2017 Manager, Infrastructure Programs - Interior Health

March 2015-April 2017 Sessional Instructor - Thompson Rivers University

September 2007-October 2011 Specialist Environmental Health Officer - Interior Health

November 2005-September 2007 Environmental Health Officer - Interior Health

Community Affiliations/Memberships In the past two years have been a parent
volunteer for Salmon Arm Minor Hockey, the ice Breakers Speedskating Club, and the Yetis
Rugby Club and volunteered at the Roots and Blues Festival.
Reasons for seeking Appointment in recent years I have developed a professional interest in
public/stakeholder engagement-based decision making tools (e.g IAP2). Participating in this task
force would be additional applied experience, this time as an interested community
member. In my previous position with Interior Health I was involved with Healthy Built Environments
and the principles and application of Active Transportation for community wellbeing. I also
have a personal interest in the continued development of the biking and hiking trails network,
including the upcoming redevelopment of the Canoe Beach camping area. Tim Lavery suggested
volunteering for this task force might be a good option for me to get involved.
I,, hereby signify that I am willing to
accept an appointment to the Active Transportation Task Force.
June 29, 2020 — GA Norlin
Date Signature
The purpose of this form is to provide information which will assist City Council in knowing each candidate better. The person whose name is being put forward as a candidate must sign this application in order to signify that he or she would be willing to accept the appointment should

In order to be considered, this application must be returned to City Hall prior to 4:00~p.m. on <u>June</u> <u>30, 2020</u>.

SALMONARM

Application for Appointment to the Active Transportation Task Force

The City of Salmon Arm is seeking applications for individuals with professional or personal interest in Active Transportation to join the Active Transportation Task Force.

The primary goal of the Active Transportation Task Force is to provide information and recommendations to Council that will guide the City in developing a modern Active Transportation Plan which will allow the City to position itself for potential funding opportunities from higher levels of government geared towards Active Transportation.

In order to assist the City Council in the selection and appointment of the task force membership, prospective members are requested to forward this completed application form and resume to City Hall by June 30, 2020 at 4:00 p.m. Applications can be mailed to Box 40, Salmon Arm, BC, V1E 4N2, faxed to 250-803-4042, sent by email to ejackson@salmonarm.ca or dropped off at City Hall, 500 – 2 Avenue NE.

Name	John Ivor Norlin	Number of years	living in Salmon Arm	16
Civic addr	ess			
Mailing ad	dress (if different tha	n above)		
Email add	ress	Chen Calmagnation of		_
Telephone	Home	Work_	Cell	
Occupation	n Public health	programs manager		

May - November 2005 Research Associate - Concordia University College of Alberta

September 2002- April 2003 Teaching Assistant - University of Alberta, Department of

Biological Sciences

January-September, 2000 Research Assistant - British Columbia Forest Service, Tree

Improvement Branch

May 1998 - December, 1999 Research Assistant - Okanagan University College -

Environmental & Earth Sciences Department

Select Presentations & Publications

2019 Norlin, J.I. – <u>Public health investigation of swimming pool chlorine gas disinfection systems</u>. Environmental Health Review. 62(2). 53-58.
Thompson Rivers University School of Trades & Technology.

- 2017 Norlin, J.I. <u>WTTP 2840: Source water protection management</u>. Kamloops, BC: Thompson Rivers University School of Trades & Technology.
- 2015 Norlin, J.I. <u>The Mount Polley Mine Disaster</u>. Proceedings of the Canadian Institute of Public Health Inspection Canada 2015 National Conference.
- 2013 Norlin, J.I. and Touchet, K.T. <u>Outbreak in a Small Town: a Lesson in Environmental</u>

 <u>Public Health Risk Management.</u> Journal of Hygiene Science. Retrieved May 22, 2014, from http://www.stanier.ca/hygiene-science-today/JHSSpring2013.pdf
- 2012 Norlin, J.I. <u>Drinking Water Protection Evaluation: Are They Worth It?</u> Proceedings of the 14th Canadian National Conference & 5th Policy Forum on Drinking Water.
- 2009 Norlin, J.I, and Adams, M. <u>Drinking Water Source Protection in the Okanagan Valley.</u> Environmental Health Review. 53(1): 6-13.
- 2006 Norlin, J.I., Morpurgo, N., and McDonald, K. <u>Safe Manual Chlorination for Wading Pools</u>. Environmental Health Review. 50 (2). 46-52.
- 2006 Norlin, J.I., S.E. Bayley, and L.C.M. Ross. Zooplankton Composition and Ecology in Western Boreal Shallow-water Wetlands. Hydrobiologia. 560 (1): 197-215.
- 2005 Norlin, J.I., S.E. Bayley, and L.C.M. Ross. <u>Submerged macrophytes, zooplankton</u>
 and the predominance of low- over high-chlorophyll states in western boreal, shallow-water wetlands. Freshwater Biology, 50: 868-881.
- 1999 Norlin, J.I. A paleolimnological analyses of anthropogenic impacts on Trout

<u>Lake, Vancouver, Canada</u>. Poster presented at the Annual Meeting of the Western Division of the Canadian Association of Geographers.

Professional Memberships

- Canadian Institute of Public Health Inspectors, BC Branch (Registered Certified Public Health Inspector (Canada))
- BC College of Applied Biology (Registered Professional Biologist)

Related Specialized Training

- IAP2 Public Participation Fundamentals and Techniques (Delaney Associated, 2018)
- Indigenous Cultural Safety (Provincial Health Services Authority, 2015)
- Experience LINX development program (Interior Health, 2014)
- Program Evaluation Cohort Training Series (Interior Health, 2013)
- People Management Series (Interior Health, 2011)
- Transition to Management (Okanagan College, 2009)
- Small wastewater system operation and maintenance (CSU-Sacramento, 2004)
- Small water system operation and maintenance (CSU-Sacramento, 2003)

Selected Awards and Scholarships

Canadian Water & Wastewater Association Water Safety Award (2016)

Len Hibbert Award - Canadian Institute of Public Health Inspectors (2006)

Graduate Student Teaching Letter of Commendation - University of Alberta (2003)

Canadian Circumpolar Institute C/BAR Grant (2001)

Alberta Challenge Grants in Biodiversity (2001)

National Science and Engineering Research Council, Postgraduate Scholarship (2000)

Walter H. Johns Graduate Fellowship - University of Alberta (2000)

Faculty of Science Graduate Entrance Scholarship - University of Alberta (2000)

B.C. Hydro Scholarship (1998)

THIS PAGE INTENTIONALLY LEFT BLANK

Item 10.1

CITY OF SALMON ARM

Date: July 13, 2020

Moved: Councillor

Seconded: Councillor

THAT: the bylaw entitled City of Salmon Arm Land Use Contract Termination Bylaw No. 4400 be read a first and second time.

[LUC M61302; M17793 and M66216]

Vote Record

- □ Carried Unanimously
- □ Carried
- Defeated
- □ Defeated Unanimously

Opposed:

□ Harrison
□ Cannon
□ Eliason
□ Flynn
□ Lavery
□ Lindgren
□ Wallace Richmond

SALMONARM

To:

His Worship Mayor Harrison and Members of Council

Date:

April 28, 2020

Subject:

Land Use Contract Termination

MOTION FOR CONSIDERATION

THAT: A bylaw be prepared for Council's consideration, adoption of which would terminate the following Land Use Contracts for the parcels legally described as:

1. LUC M61302:

Lot 3, Section 24, Township 20, Range 10, W6M KDYD, Plan 28370	(1311 – 20 Street NE)
Lot 2, Section 24, Township 20, Range 10, W6M, KDYD, Plan 28370	(1331 – 20 Street NE)
Lot 1, Section 24, Township 20, Range 10, W6M, KDYD, Plan 28370	(1351 – 20 Street NE)

2. LUC M17793:

LOG III 17 700.	
Lot 2, Section 13, Township 20, Range 10, W6M, KDYD, Plan 32155	(2450 – 10 Avenue (TCH) NE)
Lot A, Section 13, Township 20, Range 10, W6M, KDYD, Plan KAP62641, Except Plan EPP6081	(2600 – 10 Avenue (TCH) NE)
Lot 5, Section 13, Township 20, Range 10, W6M, KDYD, Plan KAP56352	(631 – 24 Street NE)
Lot 2, Section 13, Township 20, Range 10, W6M, KDYD, Plan KAP56352	(620 – 24 Street NE)
Strata Lots 1 – 14, Section 13, Township 20, Range 10, W6M, KDYD, Strata Plan KAS171	(2207, 2213, 2221, 2229, 2299, 2291, 2285, 2277, 2235, 2241, 2249, 2255, 2263, 2269 – 5 Avenue NE)
Strata Lots 15 – 38, Section 13, Township 20, Range 10, W6M, KDYD, Strata Plan KAS171	(523, 519, 515, 511, 507, 503, 527, 531, 535, 539, 543, 547, 579, 583, 587, 591, 595, 599, 555, 559, 563, 567, 571, 575, - 24 Street NE)
Strata Lots 1 – 18, Section 13, Township 20, Range 10, W6M, KDYD, Strata Plan KAS2857	(Units 1 – 18, 671 – 24 Street NE)
Strata Lots 1 – 12, Section 13, Township 20, Range 10, W6M, KDYD, Strata Plan KAS1851	(Units 1 – 12, 660 – 24 Street NE)

3. LUC M66216:

Lot A, Section 5, Township 21, Range 9, W6M, KDYD, Plan 28434	(5590 Canoe Beach Drive NE)
Lot A, Section 5, Township 21, Range 9, W6M, KDYD, Plan 13942, Except Plan 28434	(5560 Canoe Beach Drive NE)

STAFF RECOMMENDATION

THAT:

The motion for consideration be adopted.

BACKGROUND

In 2014 Section 548 of the Local Government Act (Appendix 1) was amended to require that all Land Use Contracts (LUC) are terminated by June 30, 2024. The City is required to have all necessary replacement zoning bylaws in place by June 30, 2022 and advise all owners that the Land Use Contract affecting their property will be terminated and current zoning regulations will then apply.

Land use contracts were a tool available to local governments prior to development permits and development cost charges. They were used to authorize site specific zoning, variances and to oblige developers to provide off site works and services. A Land Use Contract could be considered an 'overlay' taking precedence over zoning regulations. The amendment or discharge of a land use contract requires consent of the owner of the affected land, however termination can be done without consent as long as zoning is in place. There is an appeal available to the Board of Variance if the owner feels there is a hardship.

Termination of a Land Use Contract will require Council to adopt a bylaw following public notification and a public hearing similar to a zoning bylaw amendment; however, the LUC Termination Bylaw does not in itself rezone the property. The in-force date of the bylaw is required to be one year after adoption.

These three Land Use Contracts represent one third of the nine remaining on properties within the City. They are the most straightforward to remove as they addressed servicing at the time of subdivision, as opposed to land use, and will not require bylaw amendments or variances.

LAND USE CONTRACTS

Land Use Contract M61302

District of Salmon Arm Land Use Contract Bylaw No. 12, 1977 was adopted by Council to oblige the developer to provide works and services for the subdivision of Lots 3 and 4 Plan 3815 to create Lots 1, 2, 3 Plan 28370. Land Use Contract M61302 is attached as Appendix 2. At the time of subdivision the developer was required to provide road dedication and cash contributions toward water and sewer connections. The subject properties located along 20 Street NE as shown on Appendix 3 and 4 and are zoned Single Family Residential (R-1) as shown on Appendix 5. All servicing requirements were satisfied at the time of subdivision, this Land Use Contract can be terminated with no further action required.

Land Use Contract M17793

District of Salmon Arm Land Use Contract Bylaw No. 1, 1977 was adopted by Council to oblige the developer to provide works and services for the development of Lot 2 Plan 27972. Land Use Contract M17793 is attached as Appendix 6. The property was originally subdivided to create four strata developments and remainder. Section 22 of Land Use Contract M17793 allowed for, or required, a quit claim discharge upon acceptance by the municipality of the off-site services and one year maintenance period. Land Use Contract M17793 was discharged from the portion of the property that is Strata Plan K687 by District of Salmon Arm Discharge of Land Use Contract Bylaw No. 1, 1987. The subject properties are located along 24 Street NE, there are a number of owners including the Recreation Centre and Shaw Centre (City Property) as well as some commercial and residential properties as shown on Appendix 7 and 8. The zoning for the properties is shown on Appendix 9. All servicing requirements were satisfied at the time of subdivision, this Land Use Contract can be terminated with no further action required.

Land Use Contract M66216

District of Salmon Arm Land Use Contract Bylaw No. 11, 1977 was adopted by Council to allow the subdivision of Lot A Plan 13942 to create a new parcel, Lot A Plan 28434 at no cost to the Municipality. Land Use Contract M66216 is attached as Appendix 10. The subject properties are located at 5560 & 5590 Canoe Beach Drive NE as shown on Appendix 11 and 12 and both properties are zoned Rural Holding (A-2) as shown on Appendix 13. This Land Use Contract can be terminated with no further action required.

COMMENTS

Engineering Department

No Engineering Department comments have been received. Subsequent to discharge of the LUCs, any subdivision or development will be subject to the City's Subdivision and Development Servicing Bylaw in effect of the day.

Building Department

No Building Department concerns.

Fire Department

No Fire Department comments have been received.

Planning Department

The land use contract terminations are consistent with Zoning and OCP designations. The existing uses are aligned with neighbouring land uses.

CONCLUSION

The proposed termination of Land Use Contracts is supported by staff. It is reasonable to remove these Land Use Contracts, any obligations from the City or the owners were satisfied at the time of development.

Kevin Pearson, MCIP, RPP

Director of Development Services

- until it has been approved by the minister responsible for the administration of the *Transportation Act*.
- (5) If a local government proposes to amend a land use contract under subsection (2) (a) respecting any matter in it relating to density or use of an area covered by the contract, Division 3 [Public Hearings on Planning and Land Use Bylaws] applies.
- (6) If a land use contract is amended by bylaw, a development permit or a development variance permit, the local government must register the amendment in the land title office in accordance with the Land Title Act.
- (7) On registration under subsection (6), the registrar of land titles may require
 - (a) that a certified copy of the bylaw under this section be registered together with the amendment to the land use contract, and
 - (b) that a certified copy of the development variance permit or development permit be registered together with the land use contract as amended by it.
- (8) The registrar of land titles is not required to inquire whether the land use contract amendment has been made in accordance with this Part or whether it is a valid amendment before permitting registration of an amendment under subsection (6).

Termination of all land use contracts in 2024

- **547** (1) All land use contracts are terminated on June 30, 2024.
 - (2) A local government that has jurisdiction over land subject to a land use contract must, by June 30, 2022, adopt a zoning bylaw that will apply to the land on June 30, 2024.

Process for early termination of land use contract

- 548 (1) In this section:
 - "charge number" means, in relation to a land use contract that is registered as a charge against a title to land, the serial number assigned to the land use contract by the registrar of land titles;
 - "parcel identifier" means a permanent parcel identifier assigned under section 58 of the Land Title Act.
 - (2) Despite section 547, a local government may, by bylaw, terminate a land use contract that applies to land within the jurisdiction of the local government.
 - (3) A bylaw under subsection (2)
 - (a) must not be adopted after June 30, 2022,
 - (b) must provide that the bylaw comes into force on a date that is
 - (i) at least one year after the date the bylaw is adopted, and
 - (ii) not later than June 30, 2024, and

(8) A decision of the board of variance under subsection (5) is final.

Extent of damage to non-conforming use property

- **544** (1) A person may apply to a board of variance for an order under subsection (2) if the person alleges that the determination by a building inspector of the amount of damage under section 532 (1) [end of non-conforming use protection if building of other structure is seriously damaged] is in error.
 - (2) On an application under subsection (1), the board of variance may set aside the determination of the building inspector and make the determination under section 532 (1) in its place.
 - (3) The applicant or the local government may appeal a decision of the board of variance under subsection (2) to the Supreme Court.

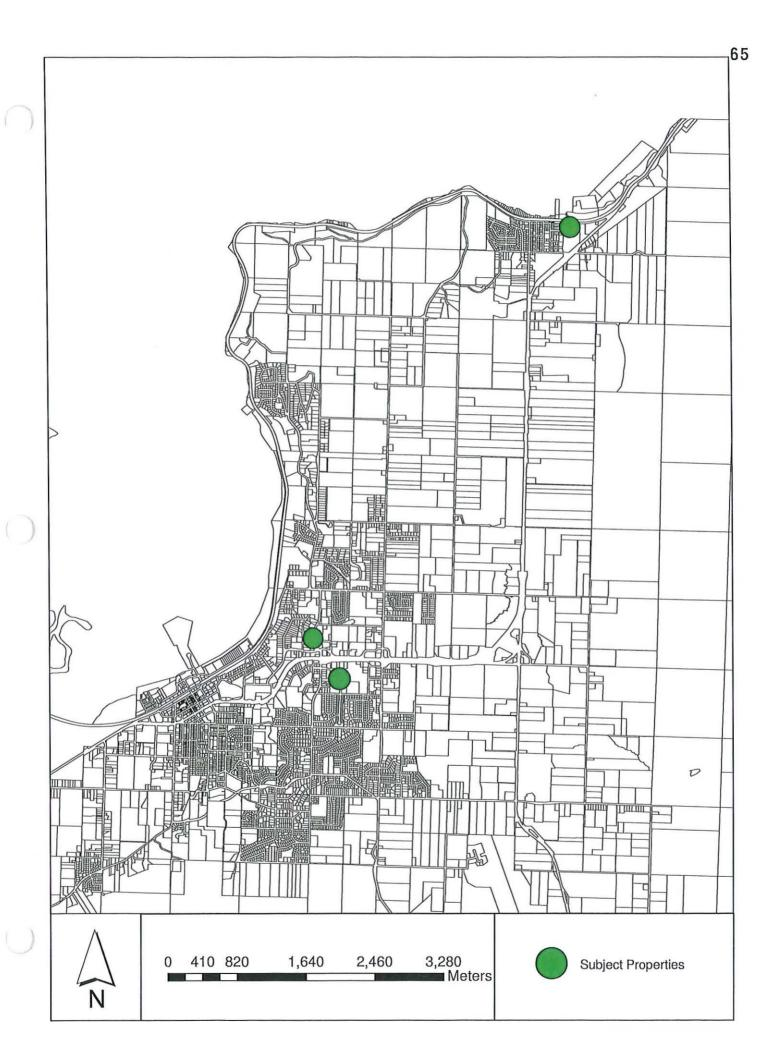
Division 16 — Discharge and Termination of Land Use Contracts

Application to land use contracts under previous legislation

545 This Division applies to land use contracts within the meaning of section 702A of the *Municipal Act*, R.S.B.C. 1960, c. 255, before that section was repealed under section 13 of the *Municipal Amendment Act*, 1977.

Amendment and discharge of land use contract

- 546 (1) In this section, "amend" means modify, vary or discharge.
 - (2) Subject to subsection (4), a land use contract that is registered in a land title office may be amended as follows:
 - (a) by bylaw, with the agreement of
 - (i) the local government, and
 - (ii) the owner of any parcel that is described in the bylaw as being covered by the amendment;
 - (b) subject to subsection (3), by a development permit or a development variance permit, if the amendment does not affect the permitted use or density of use of any parcel against which the contract is registered;
 - (c) in the manner specified in the land use contract.
 - (3) A land use contract must not be discharged in the manner provided for in subsection (2) (b).
 - (4) Unless exempted by regulation under section 505 (4) [controlled access highways], if a parcel affected by an amendment under this section is subject to section 52 (3) [approval required for development near controlled access highway] of the Transportation Act,
 - (a) a bylaw under subsection (2) (a) must not be adopted, or
 - (b) a development permit or development variance permit under subsection (2) (b) must not be issued



- (c) must not be adopted unless the local government has adopted a zoning bylaw that will apply to the land on the date the bylaw under subsection (2) comes into force.
- (4) Section 546 [amendment and discharge of land use contracts] does not apply in relation to a bylaw adopted under subsection (2).
- (5) Despite section 135 (3) [at least one day between third reading and adoption] of the *Community Charter*, a council may adopt a bylaw under subsection (2) at the same meeting at which the bylaw passed third reading.
- (6) Within 30 days after adopting a bylaw under subsection (2), a local government must give written notice of the bylaw to the proper land title office for each parcel of land subject to a land use contract that the bylaw will terminate.
- (7) A notice under subsection (6) must
 - (a) be in a form satisfactory to the registrar of land titles,
 - (b) include a certified copy of the bylaw, and
 - (c) identify the following:
 - (i) by charge number, each land use contract that the bylaw will terminate;
 - (ii) by legal description and parcel identifier, each parcel of land subject to a land use contract that the bylaw will terminate.

Notice of termination

- **549** (1) A local government must give written notice of the termination of a land use contract to the owners of land that is within the jurisdiction of the local government and subject to the land use contract.
 - (2) A notice under subsection (1) must
 - (a) be mailed or otherwise delivered as follows:
 - (i) if the local government adopts a bylaw under section 548 that will terminate the land use contract, by the date that is 10 days after the adoption of the bylaw to the owners as shown on the assessment roll as at the date of the first reading of the bylaw;
 - (ii) if subparagraph (i) does not apply, by June 30, 2022 to the owners as shown on the assessment roll as at a date no more than one month before the notice is mailed or delivered,
 - (b) identify the place where and the times and dates when zoning bylaws are available for public inspection, and
 - (c) if the local government adopts a bylaw under section 548 that will terminate the land use contract, inform the owners that they may apply to a board of variance for an exemption under section 543 [variance or exemption to relieve hardship].

(3) The obligation to deliver a notice under subsection (2) (a) is satisfied if a reasonable effort was made to mail or otherwise deliver the notice.

Discharge of terminated land use contract

- **550** (1) This section applies despite any enactment or law to the contrary.
 - (2) If a land use contract is registered as a charge against a title to land and the land use contract is terminated under section 547 [2024 termination] or 548 [early termination], the charge is deemed to be discharged as of the date of the termination of that land use contract.
 - (3) The following are conclusive proof that a land use contract is terminated:
 - (a) before June 30, 2024,
 - (i) this Act, and
 - (ii) a certified copy of the bylaw under section 548 that terminates the land use contract;
 - (b) on or after June 30, 2024, this Act.
 - (4) The registrar of land titles is not required to inquire whether a bylaw under section 548 has been made in accordance with this Part before cancelling registration of a charge that is discharged by operation of that bylaw and subsection (2) of this section.

Division 17 — Regulation of Farm Businesses in Farming Areas

Agriculture minister may set standards for farm bylaws

- **551** (1) In this Division, "agriculture minister" means the minister responsible for the administration of the Farm Practices Protection (Right to Farm) Act.
 - (2) The agriculture minister may establish, publish and distribute standards in relation to farming areas for the guidance of local governments in the preparation of zoning bylaws and bylaws under this Division.
 - (3) Standards under subsection (2) may differ for different parts of British Columbia.

Farming area bylaws

- **552** (1) This section does not apply unless a regulation under section 553 declares that it applies.
 - (2) A local government may make bylaws in relation to farming areas as follows:
 - (a) respecting the conduct of farm operations as part of a farm business;
 - (b) respecting types of buildings, structures, facilities, machinery and equipment that are prerequisite to conducting farm operations specified by the local government and that must be utilized by farmers conducting the specified farm operations;

unis algundulus and A

itivernitini ilikilikini ilu. esimuden pu

Santal Color Color

and a light that the contraction of the contraction

ffini gerid fillikklikke, "prilader", 1885 - 1882 Historikke, 'in 1886 - 1882 - 1882 - 1882 - 1882 - 1882 - 1882 - 1882 - 1882

meskindirba establishing "bavaldpar")

or market

museum the number pality, pursuant to seation the municipal ast, may, notwithstanding any by law in the municipal ast, may, notwithstanding any by law in the municipal ast the municipal ast the municipal ast conditions a land use contract containing such terms, and conditions for the use and development of land as may be appressing with a developer, and thereafter the use and development of land shall be in accordance with the land use contractions.

MUNICIPAL Council consider the criteria set out in section 702(2) and 702A(1) in arriving at the terms, conditions and consideration contained in a land use contract;

Registered lim 31. Day of 12. Application Received at the Time Written or Stamped on the Application.

n word

69

niida Aharahannakaka alaa

oav tob

in in the second of the second

Meskingarpa osapsalagie "parajabor")

on and sufficient

Migration Migrated the Municipality, pursuant to Seation in the Municipal Act, may, actuithat anding any by law at the Migration, or Section 718 or 713 of the Municipal Act, send July a lend use contract containing such terms, and confidence for the use and development of land as may be appaid upon with a developer, and thereafter the use and developments of land as hall be in accordance with the land use contracts.

MUNICIPAL Council consider the criteria set out in Section 702(2) and 702A(1) in arriving at the terms, conditions and considers tion contained in a land use contract;

<u>Arish anome migratum ang dikiriki kanan madalak dikirika dikirika</u>

5009

Min indications of the consideration becomes the besides of the consideration becomes on the consideration because of the considerati

AND WIMBIAS the Council of the Municipality.

Middle of the Municipality.

Season of the Municipal Act, have agreed to the Municipal Act, have agreed the Municipal A

AND WHENEX if the land is within a rulius of changes mile of the intersection of a controlled access higher way and another highway, the approval of the Minister of Highway to the hereof must be obtained.

AND WHEREAS the land is within a development areas

acknowledge that the Council of the Municipality and the Developer both acknowledge that the Council of the Municipality could not enter into this Agreement, until the Council hald a nublic hearing in relation to this Agreement, and considered any opinions expressed at such hearing, and unless at least two-thirds of all of the members of the Council present at the meeting at which the vota is taken and entitled to vote on the by-law voted in favour of the by-law authorizing the Municipality to enter into this Contract;

emotivated to the transmission of the state of the state

7

ikte novalendin into englestan into englestan it dinik isik into Pasadangi englesi dinik saligendia edinggadian elimbe sepadahin gibida Pasadan into englesi englesi ang dinik into englesi englesi englesi Pasadan into englesi dinik into englesi englesi englesi englesi englesi englesi englesi englesi englesi englesi

("Lend") and distribution "Land")

no proposite than the becales the a

the Land mpy to anomal of the approving of the approving

the paveloper shall in his use and development of the Land comply with all of the by-laws of the Municipality.

5. The Developer shall dedicate by the Plan of Bubdivision referred to in section 3 and 9 hereof as read the easterly there feat (12') of Lots 3 and 4 of Plan 3815 and shall cause the area dedicated to be cleared of trees and shrubs where directed to do so by the Municipality.

The form of the fill the fill of the fill of the second and the fill of the second of the second of the second of the second the second of the

It is indeputable and agreed the illie spirits in a least the spirits of the spir


Tive the period of the content of th

Differential the Contract.

The Developer shall pay to the Municipality, in stiffation to the monies specified in section 6, and 11 hereof, in cost, at the time of the execution of this Agreement, the sum of one Thousand One Hundred and Seventy-five (\$1,175.00) DOLLARS fixt the new lot created by the subdivision more particularly shown in Schedule "A". It is understood and agreed that this sum is made up of Three Mundred and Seventy-five (\$375.00) DOLLARS being the estimated additional cost to the Municipality of providing water works, Five Hundred (\$500.00) DOLLARS as the additional sum required by the Municipality for the provision of drainage work, and Three Hundred (\$300.00) DOLLARS as the additional sum required by the Municipality for providing the park space required to properly service the subdivision.

.. ..vistidiidiidii

A. 10 .



Kara inga ar i si si s

physician mente rum han die jaesone of: 11 nordingert, Pentri evert niinikoski Tarrett n. Wengs Tarrett e europe Barrett e europe Barrett n. 2029 Shushar ave Barrett n. 2029 Shushar 二十八八八 of the property of the propert APPROVED UNDER THE CONTROLLED ACCESS HIGHWAYS ACT THIS AS DAY OF AUGUST 1977.

APPRIOTING OFFICER, MINISTRY OF

7.5

upo vorceperentiales per do con existenciales. Actualista do documenta estados polícios

overpensisses spall pay no the ministration of the company of the

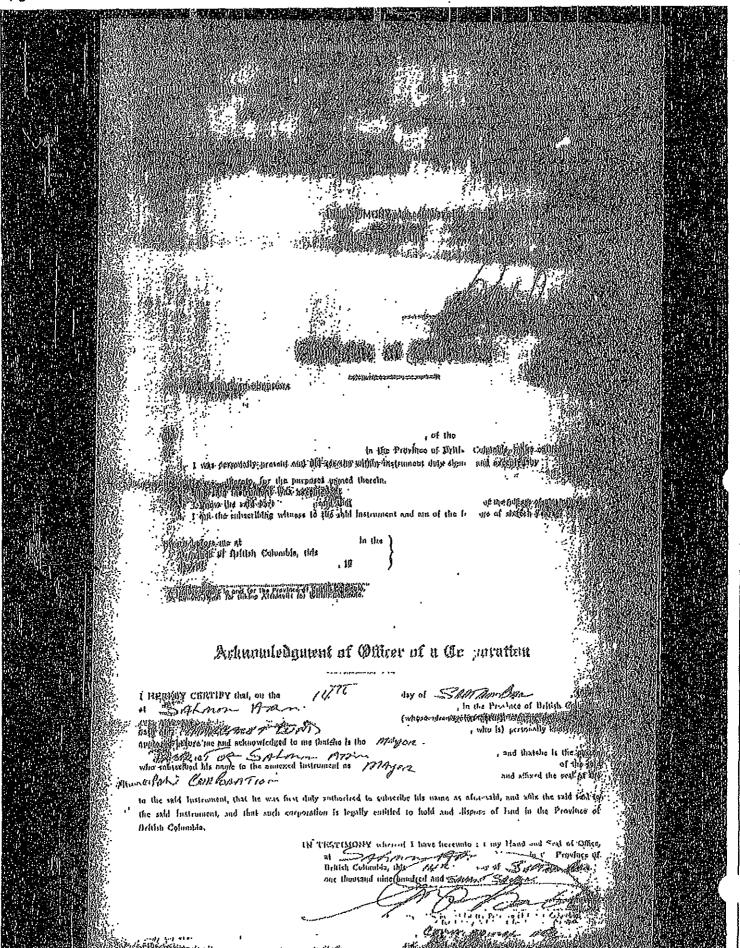
Andria de la composita de la c

To the confidence and account the post of the contract of the


This Agreement shall be construed as runding with the Land and shall be registered in the Land Registry of the Manicipality pursually to the Manicipality pursually to the Manicipal Act.

Whenever the singular or masouline is used harden, the same shall be construed as meaning the plural, femiliar or hody corporate or politic where the centers or big., purities so require.

16. Except as hereinafter provided this Agreement shall enure to the benefit of and be binding upon the parties hereko and their respective heirs, executors, successors and assigns.

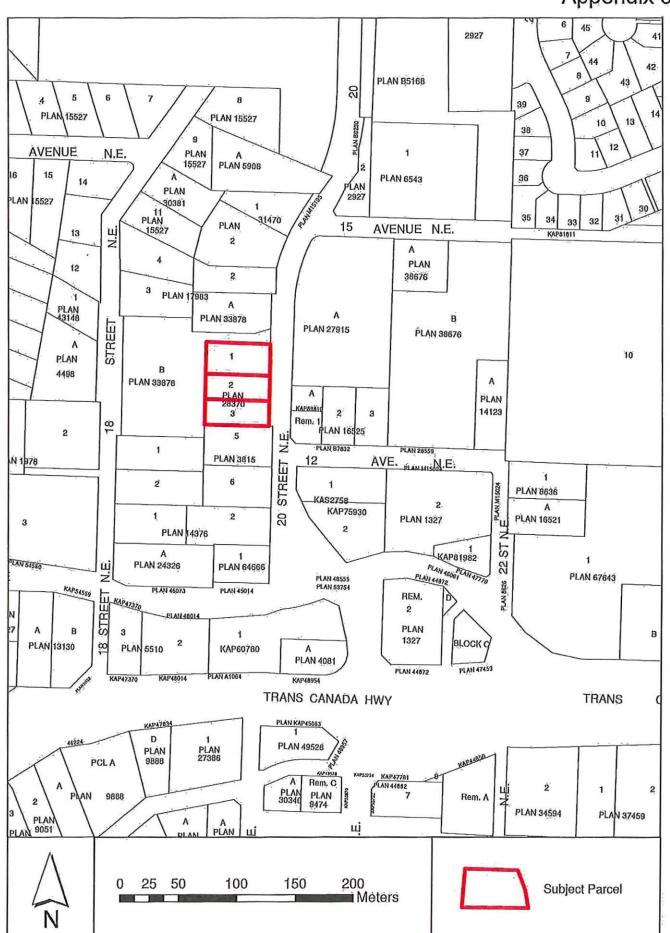


					ľ
	er og forskriver for som for Velgelspelde og den er se som Landelspelde og den er se som for som for se		**************************************		
	Addaillaidhnacann Mondal an pasaidhna a Stadaidhnacar agullan	A Vijeleka vijeka je dokaza senega jek da a dan jeka jeka jeka	ik diduku die o		
		i kan kan ang pag-an Kan kan ang pag-an	julijan da Hagaile Julijan da Hagaile		
	A A Michigally Control of the Anton Control of the	Salas de la constante de la co			
	alian aranjandara en	highid dinterescent	l-ngrkalf boligitur	pe tight.	
	in initation accessors of the particular standard and the party of the standard the control of the standard of the the control of the standard of the the control of the standard of the stand	highigang proces Highigang proces	sly of P.B. Hild Te governie tyd Igo neodboary to		
4/5-1 47-4	Maky law may be etto Books, 1977",	d 18. allukuren or	: Salqon Arm Lau	a nas contri	
, <u>, , , , , , , , , , , , , , , , , , </u>	nydyy gighd Linu chta Tydyy gigond Linu chta Tydyy bitel Link chte	17th day of	July	, 1977. , 1977. , 1977.	
,	GEONSLODERED, PINALLY P.) by the Distric	t Gouncil og	1 cm : :
Life Care in Care in Contract Oy. Com	Figurity the foregoin is correct copy of By-1. is Phistrict of Salwon is Ny-100 No. 12, 1977' tall on the 22nd day of	nw No, 1210 Arm Land Use as adopted August, 1977.	"L.M. land" Nayor	and the state of t	entrophysics
	at Halmon Arm, B.C. thi Nor, 1977.	s 6th day of	119.19. Spang Glark	EH	دستان و مارونان المارونان و الرونان و المارونان و المارونان و المارونان و المارونان و المارونان و المارونان و



Pay 771 My water Mills BULBER Manual Ro. Texaspania Salmon & LAND DESCRIPTION Lestern 24 min Loge 10 Rge 10 When K. 10. 9 Destruct of Latinon loss : Negge deposited: Bodorsements: Fruit C. - M. 6/302. MONICIPAL ACT AM10/17

S\$4 (59)-974-1-17 f71



Provide Information Summary eDAS File Number: 2020-00578

Details:

Date Submitted:

Wednesday, April 29, 2020 08:58:26

Information Provided: Reason: Bylaw 4375 For approval

Attachments:

Filename

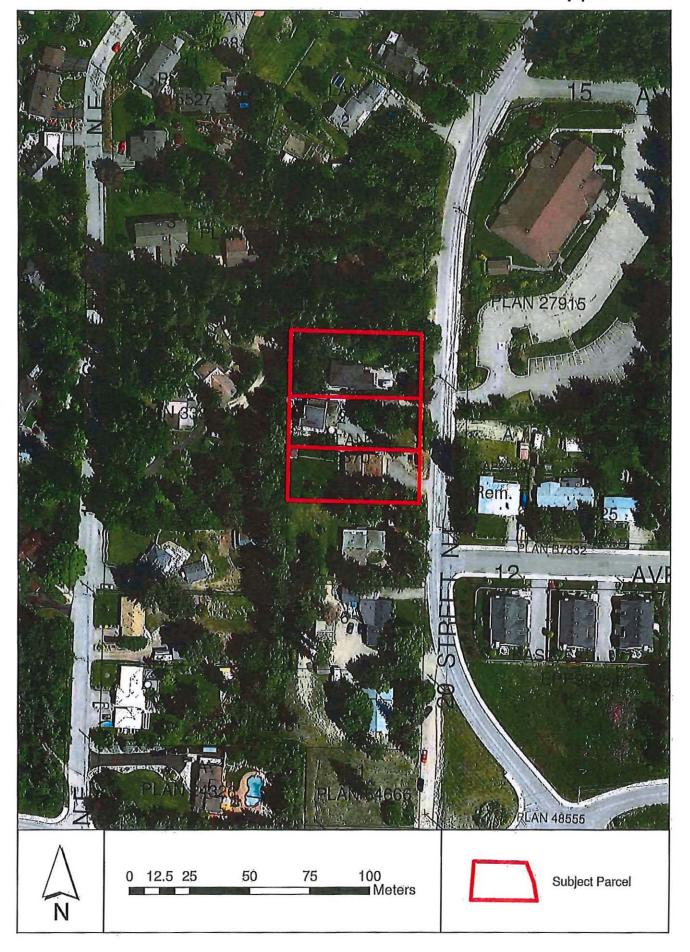
File Description

Classification

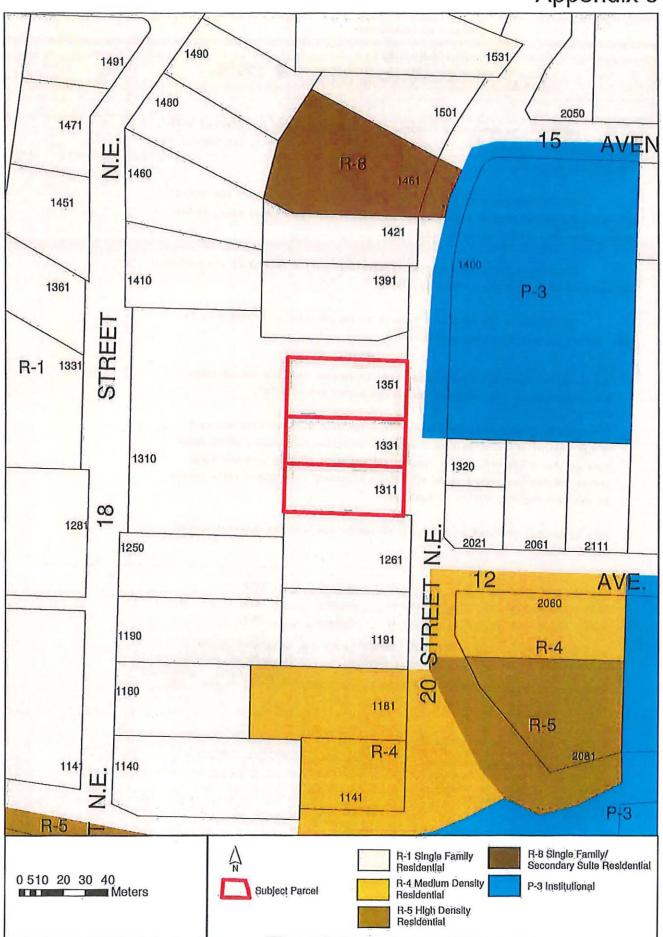
Bylaw 4375.pdf

Bylaw 4375

Document



Appendix 5



DISTRICT OF SALMON ARM

MY-LAW NO. 1186

Being a by-law to authorize the District of Salmon Arm to enter futo a Land Bue Contract. M 17793

WHEREAS it is considered desirous to enter into a Land Use Contract with Hiller Homes Ltd. pertaining to the development of Lot 2, Plan 1511, NB4 Section 13, Township 20, Range 10:

AND WHEREAS pursuant to Section 702A(3) of the Municipal Act the Council may, upon the application of an owner of land within the development area, or his agent, enter into a land use contract;

AND WHEREAS the public hearing required by Section 702A(6) of the Municipal Act was hold on the 6th day of January, 1977;

NOW THEREFORE the Municipal Council of the Distalet of Salmon Arm, in open meating assembled, enacts as follows:-

- The Mayor and Clerk are hereby authorized to execute the Land Use Contract with Hiller Homes Ltd. attached hereto and marked Schodule $^{\rm H}\Lambda^{\rm H}$.
- 2. The Clerk is hereby authorized to register the said hand Use Contract as a charge against the aforementioned property of Hiller Lomes Ltd., which shall have the force and effect of a restrictive covenant running with the land, and is further authorized to do all things necessary to complete registration in the Land Registry Office in Kamloops.
- 3. This by-law may be cited as "District of Salmon Arm Land Use Contract By-law No. 1, 1977".

	READ A FIRST TIME this 24th day of January , 1977.
2	READ A SECOND TIME this 24th day of January , 1977.
6. C.	READ A THIRD TIME this 24th day of January , 1977.
	APPROVED BY THE PROVINCIAL HIGHWAYS MINISTRY under the Controlled Recess Highways Act on the 26 day of MARCH , 1974 Sum
	RECONSIDERED, PINALLY PASSED AND ADOPTED by the District Council on the 7th
4	day of February , 1977.

I HERRBY CERTIFY the foregoing to be a true and correct copy of By-Law No. 1186 cited as "District of Salmon Arm Land Use Contract By-Law No. 1, 1977" as adopted by Council on the 7th day of Pebruary, 1977.

00.2000

CONSENT

KNOW	ALL	HEN	bv	these	presents	that

. CENTRAL MORUĞÂĞE AND HOUSI	of	
Kelowna, British Columbia		being
the holder of a charge by way of _	Mortgage	registered
in the Land Registry Office at	Kamloops	under
Number <u>M07503</u> agai	inst all and singular that certain	parcel or
tract of land and premises being i	in the <u>nistrict of Salmon Arm</u>	
In the Province of British Columbi	a and known and described as:	
LOT 3 Section 13 Township 20 Range 10 West of the 6th Me Kamloops Division 1		•

In consideration of the sum of One Dollar (\$1.00) hereby agrees and consents to the registration of a Land Use Contract, made between the registered owner of the said Lands and the <u>District of Salmon Arm</u> dated the 31st day of December, 1976, against the aforementioned Lands in priority to the said charge in the same manner and to the same effect as if it had been dated and registered prior to the said charges.



CENTRAL MORTGAGE AND HOUSING TORPORATION

Dierlor of Administration

STATUTORY DECLARATION OF ATTORNEYS

We, Thomas Bernard Smith and Joseph Rene Danis Fontaine
of the City of Vancouver in the Province of British Columbia,
SEVERALLY DO SOLEMNLY DECLARE:

- 1. That we are the attorneys for The Royal Bank of Canada,
- 2. That we are the persons who subscribed the name of The Royal Bank of Canada in the annexed instrument as the maker thereof.
- That at the time of the execution of the said instrument the power of attorney had not been revoked by or on behalf of The Royal Bank of Canada and we had not received any notice or information of the bankruptcy or dissolution of The Royal Bank of Canada.
- 4. That we know the contents of the said instrument and subscribed the name of the said The Royal Bank of Canada thereto voluntarily as the free act and deed of the said The Royal Bank of Canada.

AND WE make this solemn declaration conscientiously believing it to be true, and knowing that it is of the same force and effect as if made under oath and by virtue of the "Cangga Evidence Act".

SEVERALLY DECLARED before me at the City of Vancouver, in the Province of British Columbia,

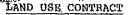
this 10 day of February A.D. 19 77.

. Show and the state

直观, HENSON

CONSENT.

		of		
	Salmon Arm	beln		
	the holder of a ch	registered		
	in the Land Regist	under		
	Number <u>M3567</u>	t certain parcel or		
		almon Arm		
in the Province of British Columbia and known and described as:				
	,	*.		
	1/.	•		
	in consideration o	of the sum of One	. Dollar (či 00) baroby a	orest and concepts
	to the registration of the said Lands the day to the said charge dated and register IN WITNESS WHEREON	on of a Land Use and the of 1976, a in the same man ed prior to the	Dollar (\$1.00) hereby a Contract, made between to District of Salmon Arm against the aforementioner and to the same effects ald charges. of Canada has caused these that behalf at Vancouver	he registered owner dated ned Lands in priori ct as if it had bee presents to be sign
	to the registration of the said Lands the day to the said charge dated and register IN WITNESS WHEREON	on of a Land Use and the 1976, of 1976, in the same man red prior to the Table Royal Bank of the Atlantages in Atlantages 1977	Contract, made between to District of Salmon Arm against the aforementioner and to the same effect said charges. of Canada has caused these that behalf at Vancouver	he registered owner dated ned Lands in priori ct as if it had bee presents to be sign



THIS AGREEMENT made the T day of Fellmany, A.D., 197.

Between:

DISTRICT OF SALMON ARM, a municipal corporation having its place of business at 8640 Harris Street, Salmon Arm, in the Province of British Columbia;

(hereinafter called the "Municipality")

OF THE FIRST PART

AND:

HILLER HOMES LTD. a body corporate duly incorporated under the laws of British Columbia and having its chief place of business at 50 Avenue North East, Salmon Arm, in the Province of British Columbia;

(hereinafter called the "Developer")

OF THE SECOND PART

WHEREAS:

- A. The Municipality, pursuant to Section 702A of the Municipal Act, may, notwithstanding any by-law of the Municipality, or Section 712 or 713 of the Municipal Act, enter into a land use contract containing such terms and conditions for the use and development of land as may be agreed upon with a developer, and thereafter the use and development of the land shall be in accordance with the land use contract;
- B. The Municipal Act requires that the Municipal Council consider the criteria set out in Section 702(2) and 702A(1) in arriving at the terms, conditions and consideration contained in a land use contract;
- C. The Daveloper has presented to the Municipality a scheme of use and development of the within described lands and premises that would be in contravention of a by-law of the Municipality, of Section 712 or 713 of the Municipal Act or both, and has requested that the Council of the Municipality enter into this contract under the terms, conditions and for the consideration hereinafter set forth;
- D. The Council of the Municipality, having given due consideration to the oriteria set forth in Sections 702(2) and 702A(1) of the Municipal Act, have agreed to the terms, conditions and consideration herein contained;

Registered the Porv of an ived at the interior on the Application.

Ensel Ind

ጓ **በ** ሀለተ 77

- E. The land is within a radius of one-half mile of the intersection of a controlled access highway and another highway, and the approval of the Minister of Highways to the terms hereof must be obtained;
- F. The land is within a development area of the Municipality;
- G. The Municipality and the Developer both acknowledge that the Council of the Municipality could not enter into this agreement, until the Council held a public hearing in relation to this agreement, and considered any opinions expressed at such hearing, and unless at least two-thirds of all of the members of the Council present at the meeting at which the vote is taken and entitled to vote on the by-law, voted in favour of the by-law authorizing the Municipality to enter into this contract.

NOW THEREFORE THIS AGREEMENT WITNESSETH that in consideration of the premises and the conditions and covenants hereinafter set forth, the Municipality and the Developer covenant and agree as follows:

1. OWNER

The Daveloper is the registered owner of an estate in fee simple of all and singular that certain parcel or tract of land and premises, situate, lying and being in the District of Salmon Arm, in the Province of British Columbia, and being more particularly known and described as:

Lots 1, 2 and 3, Section 13, Township 20, Range 10, West of the 6th Meridian, Kamloops Division Yale District, Plan 27623 (formerly known as:

First: That part shown as Parcel "A" on Plan "B"7098 of Lot 2, except those parts included in Plans 7032 and 20121.

Secondly:

Lot 2, except those portions: (1) shown as Parcel 30 on Plan "A"1064(2) included on Plans "B"7098 and 7032, All of Section 13, Township 20, Range 10, West of the 6th Meridian, Kamloops Division Yale District, Plan 1151, District of Salmon Arm.)

(hereinafter called the "Land)

2. CONSENTS

The Developer has obtained the consent of all persons having a registered interest in the Land as set out in the schedule prefacing the consents to the use and development set forth herein consents are attached hereto.

3. DEVELOPMENT

- 3.1 The Land is to be, or has been, subdivided strictly in accordance with the Plan of Subdivision annexed hereto as Schedule "A" (herein called the "First Subdivision") subject to the approval of the Approving Officer of the Municipality, which approval shall be, or has been, granted on compliance with the following conditions:
 - (a) The Developer shall sell and the Municipality shall purchase from the Developer the Lot shown as Lot 2 on the Plankof Subdivision of the First Subdivision for use as a school site, for the purchase price of \$40,000.00; and
 - (b) The Developer shall complete all services in connection with the frontage road shown lying to the North of the lot shown as Lot 1 on the Plan of Subdivision of the First Subdivision, such services to be completed to Municipal standards save and except only for paving, which is to be completed by the Developer in the manner hereinafter set forth and contained in paragraph 8 hereof, the services and standards are more particularly set out in Schedule "R";

Gard Joh

LAND USE CONTRACT

Schedule of Persons Having a Registered Interest In the Land Whose Consents are Required

Full Name	. Address	Oxempation .	Nature of Charge
Central Mortgage and Housing Corporation	Suite 202-Capri Office Tower, Kelowna, B.C.	Federal Government Lending Institution	First Mortgage
Royal Bank of Canada	P.O. Box 670, Salmon Arm, B.C.	Chartered Bank	Second Mortgage Debentura

provided that if the matter referred to in subparagraph 3.1 (a) has been completed, such approval shall be, or has been, granted on deposit by the Developer of the letter of credit referred to in paragraph 10 hereof, covering the cost of completion of the services referred to in subparagraph 3.1 (b) hereof.

- 3.2 It is agreed that upon completion of the First Subdivision the lot shown as Lot 3 on the Plan of Subdivision of the First Subdivision may be further divided into five lots strictly in accordance with the Plan of Subdivision annexed hereto as Schedule "B" (hereinafter called the "Second Subdivision") subject to the approval of the Approving Officer of the Municipality, which approval shall be granted on compliance with the following conditions:
 - (a) The Developer shall complete in accordance with Schedule "B", all services in connection with the road lying to the South of the lot shown as Lot 3 on the Plan of Subdivision of the First Subdivision known as Fifth Avenue, North East, save and except for paving which is to be completed by the Developer in the mnamer hereinafter set forth and contained in paragraph 8 hereof;
 - (b) The Developer shall completed in accordance with Schedule "E", all services in connection with the road running from the said Fifth Avenue, North East, through the lot shown as Lot 3 on the Plan of Subdivision of the First Subdivision, known as 24th Street, up to the lot known as Lot 5 on the Plan of Subdivision of the Second Subdivision, save and except only for paving which shall be done by the Developer in the manner hereinafter set forth and contained in paragraph 8 hereof;
 - (c) The Developer shall dedicate by the Plan of Subdivision of the Second Subdivision to the Municipality an eight foot strip lying to the North of and immediately adjacent to the said Fifth Avenue, North East, along the entire length of the said Lot 3;
 - (d) The Developer shall convey to the Municipality, for the sum of \$1.00, the lot shown as Lot 5 on the Plan of Subdivision of the Second Subdivision for drainage and park purposes;
 - (e) The Developer shall construct the off-site drainage facility in accordance with the plans and specifications and to the standards set out in Schedule "H";

provided that if the matters referred to in subparagraphs 3.2 (c) & 3.2 (d) hereof have been completed, such approval shall be granted on deposit by the Developer of the letter of credit referred to in paragraph 10 hereof, covering the cost of completion of services referred to in subparagraphs 3.2 (a), 3.2 (b) and 3.2 (e) hereof. 3.3 It has further been agreed between the Municipality and the Developer that the Developer may construct and develop on Lots 1, 2, 3 & 4 of the five lots created by the Second Subdivision, four separate and distinct condominium developments pursuant to the Strata Titles Act of British Columbia, subject always to statutory approvals (which said condominium developments are hereinafter called the "Condominium Developments"). The Condominium Developments shall be sited and developed in compliance with the site plan showing the siting of buildings and maximum densities permitted for each Condominium Development all as contained in Schedule "C". The first Condominium Development shall be constructed according to the plans and specifications for such development as set out in Schedule "C", except that it is agreed that it has been necessary for the Developer to construct a 4' X 8' meter room attaching to the closest building to the property line, which will

Esse Ja

nów cause the said building to be not more than 16' from the said property line. The siting of buildings and construction details for Condominium Developments 2, 3 and 4 may be varied or modified from the provisions of Scehdule "C" but only on the written consent of the Municipality. It is understood and agreed that the Condominium Developments may either be sold to Purchasers for occupancy by those Purchasers, sold to Purchasers for rental purposes or retained by the Developer for rental purposes, in the discretion of the Developer.

- 3.4 The first of the Condominium Developments shall be constructed and developed on the lot shown as Lot 1 on the Plan of Subdivision of the Second Subdivision (which said Condominium Development is hereinafter called the "First Condominium Development"). The First Condominium Development shall be commenced by the Developer forthwith on receipt of building permits in that regard from the Municipality, and the Developer covenants and agreed that the First Condominium Development will be completed on or before November 1st, 1977. 3.5 The second, third and fourth of the Condominium Developments shall be constructed and developed on those lots shown as Lots 2, 3 & 4 on the Plan of Subdivision of the Second Subdivision respectively (and the Condominium Developments are hereinafter called the "Second Condominium Development", and "Third Condominium Development" and "Fourth Condominium Development" respectively). Subject to Mortgage funds being available and there being a demand for housing units of the type proposed for the Second Condominium Development, Third Condominium Development and Fourth Condominium Development, the Developer aniticipate that these Condominium Developments will be commenced and completed on the following dates respectively:
 - (a) The Second Condominium Development The Developer anticipates that the Second Condominium Development will be commenced on or before August 1st, 1978 and anticipates that it will be completed on or before January 1st, 1979;
 - (b) The Third Condominium Development The Developer anticipates that the Third Condominium will be commenced on or before June 1st, 1979 and the Developer anticipates that it will be completed on or before November 1st 1979; and
 - (c) The Fourth Condominium Development The Developer anticipates that the Fourth Condominium Development will be commenced on or before March 1st, 1980 and anticipates that it will be completed on or before September 1st, 1980.

The above dates for commencement and completion of the Second, Third and Fourth Condominium Development are to be taken as statements of the Developers present intent, and shall not be construed as binding commitments by the Developer.

3.6 Notwithstanding anything hereinbefore set forth and contained, it is understood and agreed that the Developer may, should he so desire, and subject to meeting Municipal requirements as herein set forth and contained, commence and complete the Condominium Develop ments as one entire project, rather than developing each of the Condominium

and Tol

Developments according to the time limits referred to in paragraphs 3.4 & 3.5 hereof.

3.7 The Municipality agrees, subject to the Developer's compliance with the terms hereof and all by-laws of the Municipality, to issue building permits to the Developer in respect of the units to be built in the First Condominium Development, forthwith on the Developer's execution hereof, providing however that no occupancy permits for the First Condominium Development will be issued by the Municipality to the Developer until those conditions for approval of the Plan of Subdivision of the Second Subdivision referred to in subparagraphs 3.2 (a), 3.2 (b), 3.2 (c), 3.2 (d) & 3.2 (e) hereof are duly complied with by the Developer, when the said occupancy permits will be issued if all other Municipal by-laws regarding occupancy have been otherwise complied with.

4. COMPLIANCE

Except as hereinafter specifically provided the Developer shall in his use and development of the Land comply with all of the by-laws of the Municipality.

5. EXTRA OFF-SITE COSTS

5.1 The Municipality acknowledges that as a result of the Developer paying the costs hereinafter specified, the proposed Development will not create an excessive cost to be borne by the Municipality at this time. It is further acknowledged by the parties hereto that the impact of the proposed development on present and future public costs has to a large extent been eliminated as a result of the Developer providing the funds hereinafter specified and carrying out the works provided for in this agreement.

5.2 The Developer shall pay to the Municipality in respect of all units contained in the First Condominium Development, and (if commenced prior to November 1st, 1977), in respect of the Second Condominium Development, an impost fee of \$500.00 per unit, it being understood and agreed that such impost fee is made up of the estimated additional costs to the Municipality of providing off-site waterworks and drainage works, and of acquiring park land essential to all new residential development. Notwithstanding the foregoing, it is agreed that the Developer shall be required to pay to the Municipality in cash, at the time of issuance of the building permits in respect of the First Condominium Development, and (if commenced prior to November 1st, 1977), in respect of the Second Condominium Development, the sum of \$100.00 per unit in each development, which said sum shall be applied by the Municipality toward payment of the aforesaid impost fee of \$500.00 per unit. It is understood and agreed that the Municipality has applied, or will apply under the Assisted Home Ownership Program of the Federal Government and the

eur Jal

Municipal Incentive Grant Program of the Provincial Government for grants totalling \$1,500.00 per unit to be developed by the Developer in the Condominium Developments. The Municipality agrees to notify the Developer in writing forthwith on notification from the Provincial and Federal Governments, as to whether or not the Municipality is eligible for the said grants. The Developer agrees that within Thirty days of receipt of notification from the Municipality that it is not eligible for the said grants, either in respect of the First Condominium Development or (if commenced prior to November 1st, 1977) the Second Condominium Development, as the case may be, the Developer will pay the balance of impost fees then owing (being \$400.00 per unit) for which building permits have been issued; provided however that should the Municipality be eligible for the said grants and receive same, then and in such an event, the Developer shall not be required to pay the balance of the said impost fees, being \$400.00 per unit in respect of which building permits have been issued.

5.3 Impost fees for the Second Condominium Development if commenced later than November 1st, 1977 and in respect of the Third and Fourth Condominium Developments shall be based upon the rate of Municipal impost fees in effect at the date of application for building permits in respect of those latter mentioned Condominium Developments; provided however that the Municipality agrees to consider reduction of such impost fees in the event that Provincial and/or Federal Government grants are obtained in respect of the Second, Third or Fourth Condominium Developments.

6. ON-SITE SERVICES

- 6.1 The Developer shall provide to each of the Condominium Developments at his sole expense, the on-site services more particularly set forth and contained in Schedule "D" hereto, which said on-site services shall be constructed by the Developer to the standards set forth and contained in the said Schedule "D" hereto.
 6.2 It is understood and agreed that the said on-site services shall be constructed by the Developer in the course of construction by him of the respective Condominium Developments. No occupancy permit shall be granted for any Condominium Development until all on-site services have been completed for such development, save and except for landscaping and paving, which the Developer covenants and agrees to complete within one year of the completion of all other on-site services.
- 6.3 On-site services for each Condominium Development shall be located in accordance with Schedule "D" except where approval for modification is granted in writing by the Municipality.
- 6.4 The Developer specifically covenants and agrees to complete those on-site services indicated in yellow on Schedule "D" hereto

RIEN J.S

(herein called the "Municipal On-Site Services") in the course of construction of the Condominium Developments to which such Municipal On-Site Services relate; that is to say that the Municipal On-Site Services relating to the First Condominium Development shall be completed in the course of construction of the First Condominium Development and the balance of the Municipal On-Site Services shall be constructed in the course of the construction of the balance of the Condominium Developments respectively.

7. OFF-SITE SERVICES

- 7.1 In connection with the Condominium Developments generally, the Developer shall provide and construct, at his sole expense, all the off-site services as more particularly set forth and contained in Schedule "E" hereto, which said off-site services shall be constructed by the Developer to the standards set forth and contained in the said Schedule "E" hereto.
- 7.2 Prior to approval by the Municipality of the Plan of Subdivision of the Second Subdivision, the Developer shall have completed those off-site services referred to in subparagraphs 3.2 (a) & 3.2 (b) hereof, which are also more particularly described in Schedule "P" hereto.
- 7.3 Prior to the issuance by the Municipality of any occupancy permit for the Second Condominium Development, the Developer shall have completed all off-site services as described in Schedule "E" hereto, except paving, which shall be completed by the Developer in the manner hereinafter set forth and contained, in paragraph 8 hereof, and in particular, the Developer shall have completed those off-site services on that portion of 24th Street, North East, lying between the school site to be located on Lot 2 of the Plan of Subdivision of the First Subdivision and the South boundary of Lot 5 on the Plan of Subdivision of the Second Subdivision.

8. PAVING

It is expressly provided however that all off-site highways shown on the Plans of Subdivision of the First and Second Subdivisions need not be paved until one year after completion of all other off-site servicing to be completed by the Developer in relation to the services to be located in such highway pursuant hereto and the Developer agrees to pave the said highway within one year of such date. In lieu of the above, the Developer agrees to pay to the Municipality at the time of execution of this agreement, the cost of paving such highways as estimated by the approving officer of the Municipality on the understanding that the Municipality shall, within the time periods above specified, pave the highways, and should the cost of paving exceed the amount of money deposited pursuant to this paragraph, the Developer shall pay the balance

ess JJ

Municipality will notify the Bank upon which the said letter is drawn that the said letter of credit may be further reduced by an amount equal to:

- (c) The amount referred to in subparagraph 10.3 (a) hereof; plus
- (d) 85% of the amount referred to in subparagraph 10.3 (b) hereof;

so that the balance then remaining secured by the said letter of credit is equal to 15% of the total cost of paving; provided however that if the Developer does not duly maintain the said off-site services and complete paving during the said one year period, then and in such event, at the expiry of the said period, the Municipality may draw down the amounts referred to in subparagraphs 10.3 (a) & 10.3 (b) hereof remaining under the said letter of credit and apply same towards the costs of maintenance and paving, and should the cost of such maintenance and paving exceed the amount remaining under subparagraphs 10.3 (a) & 10.3 (b) hereof, the Developer shall pay the balance of the cost to the Municipality within thirty days of being invoiced therefore; and further provided that should the cost of maintenance and paving be less than the said amount remaining under the said letter of credit, the Municipality shall repay such excess amount to the Developer within thirty days of completing such maintenance and paving 10.4 The amount referred to in subparagraph 10.3 (d), (being 15% of the total cost of paving) shall remain outstanding under the said letter of gredit for a period of one year after the completion of paving to ensure maintenance of the said paving by the Developer and shall be reduced and discharged, or applied, as the case may be, in the manner referred to in paragraph 10.3 hereof. 10.5 Should the Developer not have completed those off-site services relating to that part of 24th Street, North East, lying between Lot 2 on the Plan of Subdivision of the First Subdivision prior to requiring occupancy permits for those units contained in the Second Condominium Development, then and in such event, the Municipality shall not issue such occupancy permits for units contained in the Second Condominium Development until the Developer has either completed the said off-site services or deposited with the Municipality a letter of credit for 100% of the cost of completing the said off-site services, to be held by the Municipality on the same terms and conditions as the letter of credit held by the Municipality pursuant to subparagraphs 10.1, 10.2, 10.3 and 10.4 hereof. 10.6 Prior to the issuance of building permits in respect of the

individual Condominium Developments, the Developer shall either have completed that portion of the Municipal On-Site Services relating to the Condominium Developments in respect of which such building permits are requested, or the Developer shall have deposited with

FRU JJ

in an amount equal to 100% of the cost of the off-site services to be constructed by the Developer prior to the approval of the Plan of Subdivision of the Second Subdivision, in accordance with paragraph 3.1(b) and 3.2 hereof, which said letter of credit shall be held by the Municipality to ensure the performance by the Developer of all his covenants contained herein relating to the construction of such off-site services as set out in and according to the specifications contained in Schedule "E". Should the Developer fail to duly complete the said off-site services during the time and in the manner hereinbefore set forth and contained, then and in such event, the Municipality shall notify the Developer in writing of such default. If within thirty days of receipt of such notification the Developer has failed to remedy such default, the Municipality may, at its option, draw down on the said letter of credit to the extent required in order to remedy such default. Should the costs to the Municipality of remedying such default exceed the amount then secured by the letter of credit, then the Developer shall pay the amount of such deficiency to the Municipality forthwith on being invoiced therefore; provided however that should such costs be less than the amount secured by the letter of credit at that time, then any excess shall be returned by the Municipality to the Developer forthwith.

10.2 From time to time during the installation and construction of the said off-site services by the Developer, the Municipality agrees that it will notify the bank upon which the said letter of credit is drawn, when so requested by the Developer, that the amount secured by the said letter of credit may be reduced by an amount equal to the cost of such off-site services installed and constructed by the Developer to the satisfaction of the Municipality at that time.

10:3 When all off-site services required to be completed by the Developer pursuant to paragraph 3.1(b) and 3.2 hereof have been duly completed, the Municipality shall notify the Bank upon which the said letter of credit is drawn that the total amount secured by the said letter of credit may be reduced to an amount equal

- (a) 15% of the total cost of the said off-site servicing excluding paving; plus
- (b) The total cost of the said paving.

 The sum referred to in subparagraphs 10.3 (a) & 10.3 (b) shall remain outstanding for a period of one year from the date of completion of the said off-site services to ensure that the Developer maintains the said off-site services and completes paving during that period. If the Developer duly maintains the said off-site services and completes the paving during the said one year period, then forthwith on the expiry thereof, the

gest The

of such costs to the Municipality within thirty days of being invoiced therefore, and should the costs of paving be less than the amount deposited by the Developer, the Municipality shall pay such excess amount to the Developer within thirty days of completion of the paving.

9. RIGHTS OF WAY AND EASEMENTS

- 9.1 The Developer shall, at his cost, cause plans of rightof-way or easements to be prepared by a British Columbia Land
 Surveyor which Plans shall set out all the rights-of-way or
 easements required over the Lands for the purpose of installing
 and maintaining the off-site and on-site services (and in
 particular, the Municipal On-Site Services) as set out in Schedules
 "D" and "E".
- 9.2 The Developer will assist and cooperate with the Municipality in obtaining rights-of-way or easements required by the Municipality in connection with the Condominium Developments from persons other than the Developer, provided however that if such rights-of-way or easements must be expropriated, then all costs in connection with the expropriation shall be the Developer's; provided however that should such other party demand an unconscionable sum for any such right-of-way or easement then the Municipality agrees to put the matter to arbitration in accordance with statutory provisions governing any such expropriation.
- 9.3 The Developer shall cause right-of-way agreements in the form of agreement set out in Schedule "F" hereto to be entered into by all of the owners or persons holding registered charges against the Land crossed by such rights-of-way (and in particular in respect of the Municipal On-Site Services) and will deliver the same up to the Municipality for registration in the Land Registry Office at Kamloops.
- 9.4 Any and all easements and rights-of-way required by the Municipality pursuant to this paragraph 9 shall be registered concurrently with the registration of the Plan of Subdivision of the Second Subdivision.
- 9.5 The Developer agrees to guarantee access to the water course contained in Lot 5 in the Plan of Subdivision of the Second Subdivision by way of a 10 foot walkway from 22nd Street, North East to such water course, such access to be in the form of document annexed hereto as Schedule "G".

10. SECURITY

10.1 Forthwith on execution of this agreement, the Developer shall deposit with the Municipality in respect of the Condominium Developments an irrevocable letter of credit in the form set forth in Schedule "H" hereto, drawn on a Chartered Bank of Canada

EBH The

the Municipality in respect of such portion of the Municipal On-Site Services, an irrevocable letter of credit in the form set forth in Schedule "H" hereto, drawn on a chartered bank of Canada in an amount equal to 100% of the cost of that portion of the Municipal On-Site Services. The said letter of credit shall be held by the Municipality to ensure the construction and installation by the Developer of that portion of the Municipal On-Site Services as set out in and according to the specifications contained in Schedule "D". The said letter of credit shall be held by the Municipality on the same terms and conditions as those relating to the letter of credit held by the Hunicipality nursuant to paragraphs 10.1, 10.2, 10.3 & 10.4 hereof. Further, on completion that portion of the Municipal On-Site Services, the said letter of credit shall be reduced by 85% thereof, and the balance of 15% shall be held and applied by the Municipality on the same terms and conditions as the 15% holdback referred to in paragraph 10.3 hereof.

11. OWNERSHIP

All off-site works and services and the Municipal On-Site Services constructed by the Developer pursuant to the provisions of this contract shall upon their completion and final acceptance by the Municipality in writing, become the property of the Municipality free and clear of any claim by the Developer or any person claiming through the Developer and the Developer shall save harmless the Municipality from any such claim.

12. PLANS AND SPECIFICATIONS

The Developer shall construct to the satisfaction of the Municipality the on-site services and the off-site services strictly in accordance with the engineering plans and specifications annexed hereto as Schedule "D" and "E",

13. AS-BUILT DRAWINGS

The Developer covenants and agrees to:

13.1 Maintain all of the said off-site services to be built pursuant to this agreement in complete repair for a period of one year from the completion thereof to the satisfaction of the Municipal Engineer.

13.2 Remedy any defects appearing within a period of one year from the date of such completion of the said off-site services and pay for any damage to other property or work resulting therefrom save and except for defects caused by reasonable wear and tear, negligence of the Municipality, its servants or agents or acts of God;

13.3 The Developer agrees that if the works specified herein and in the Schedules hereto are not completed pursuant to the provisions of this contract, the Municipality may complete the works at the cost of the Developer and deduct from the security held by the

ens IS

Municipality the cost of such completion, and the balance of the security shall be returned to the Developer less any administration fees required. If there is no money on deposit or insufficient money on deposit with the Municipality, then the Developer will pay such cost or deficiency to the Municipality immediately upon receipt of invoice therefore and the Municipality may do such work either by itself or by contractors employed by the Municipality. If the works are completed as herein provided then the deposit less administration fees, shall be returned to the Developer.

14. ACCEPTANCE

The Municipality covenants and agrees that upon satisfactory completion by the Developer of all of the off-site services and the Municipal On-Site Services required to be constructed pursuant to this agreement, such services shall, provided the same are constructed according to the terms of this agreement including the Schedules hereto, be accepted by the Municipality and one year from the date of acceptance, provided the same have been maintained and are functioning properly, they shall be finally accepted by the Municipality and shall become the responsibility of the Municipality; provided the Municipality shall not be required to maintain the same to any greater extent than services of a like nature paid for out of the general Municipal revenue.

15. INSPECTION FEES

The Developer shall pay to the Municipality as inspection fees, the amount of \$20.00 per unit in each of the Condominium Developments.

16. LEGAL FEES

The Developer shall pay to the Municipality any legal costs incurred by the Municipality in the preparation or registration of this contract.

17. INCORPORATION

The Schedules "A" to "H" are hereby incorporated into and made a part of this Agreement.

18. REPRESENTATIONS

It is understood and agreed that the Municipality has made no representations, covenants, warranties, guarantees, promises or agreements (verbal or otherwise) with the Developer and the Developer has made no representations, covenants, warranties, guarantees, promises or agreements (verbal or otherwise) with the Municipality in either case other than those in the contract.

19. REGISTRATION

This agreement shall be construed as running with the Land and shall be registered in the Land Registry Office, Kamloops, British Columbia by the Municipality pursuant to the provisions of Section 702A(4) of the Municipal Act.

EBH J.D

20. INTERPRETATION

Whenever the singular or masculine is used herein, the same shall be construed as meaning the plural, feminine or body corporate or politic where the context or the parties so require.

BINDING

Except as hereinafter proveded this Agreement shall enure to the benefit of and be binding upon the parties hereto and their respective heirs, executors, successors and assigns.

<u>DISCH</u>ARGE

It is further understood and agreed by the parties hereto that upon acceptance by the Municipality of all of the off-site services required to be provided by the Developer and following the one year maintenance period and upon payment of all fees and charges required to be paid by the Developer and upon completion and issuance of occupancy permits of all the Condominium Developments contemplated by this Agreement this contract shall be discharged by the Municipality by the registration in the Land Registry Office at Kamloops of a Quit Claim Deed referring to the registration of this contract.

A public hearing on this contract was held on the day

THIS AGREEMENT WAS APPROVED by an affirmative vote of at least two-thirds of the members of the Council of the Municipality present at the meeting at which the vote is taken and entitled to vote on the by-law authorizing this contract on the 1 th

IN WITNESS WHEREOF the said parties to this Agreement have hereunto set their hands and seals the day and year first above written.

THE CORPORATE SEAL OF THE DISTRICT OF SALMON ARM WAS hereunto affixed in the presence of:

c/s

THE CORPORATE SEAL OF HILLER HOMES LTD. was hereunto affixed in the presence of:

DAY OF

APPROVED UNDER THE CONTROLLED ACCESS HIGHWAYS ACT THIS.) 25 MARCH 1917

APPROVING OFFICER, MINISTRY OF HIGHWAYS & PUBLIC WORKS

c/s

IIII'S INDERTURE mode the

day of

, 197

OR IMPERT

(hereinafter called the "Grantor")

OF THE FIRST PART

AND:

DISTRICT OF SALMON ARM, a manicipal corporation having its offices at 8640 Harris Street, Salmon Arm, British Columbia

(hereinafter called the "Grantee")

OF THE SECOND PART

WHEREAS the Grantor is the registered owner or is entitled to become the registered owner of an estate in fee simple of ALL AND SINGULAR those certain parcels or tracts of land and premises situate, lying and being in the District of Salmon Arm, in the Province of British Columbia and being more particularly known and described as:

(hereinafter called the "Lunds of the Grantof")

AND MREREAS to facilitate the Installation of a system of sewerage works, and/or waterworks, and/or drainage works, and/or gas works including all pipes, valves, fittings and facilities in connection therewith and/or hydro electric works including all wires, conduits, poles and other facilities in connection therewith:

(hereinafter called the "Works")

The Grantor has agreed to permit the construction by the Grantee of the aforementioned Works on a portion of the said Land and to grant for that purpose the right-of-way hereinafter described:

Schedule FORK

NOW THEREFORE THIS INDENTURE WITNESSETH that In consideration of the sum of Dollars

(\$) of lawful money of Canada, now paid by the Grantee to the Grantor (the receipt and sufficiency of which is hereby acknowledged by the Grantor), and in consideration of the covenants and conditions hereinafter contained to be observed and performed by the Grantee and for other valuable consideration;

1.0 THE GRANTOR DOTH HEREBY:

1.1 Grant, convey, confirm and transfer, in perpetuity, unto the Grantee the full, free and uninterrupted right, license, liberty, privilege, permission and right-of-way to lay down, install, construct, entrench, operate, maintain, inspect, alter, remove, replace, bury, cleanse, string, and otherwise establish one or more systems of Works upon, over, under and across that part of the Land of the Grantor as shown outlined in red on Right-of-Way Plan number

(hereinafter called the "Perpetual Right-of-Way")

- 1.2 Covenant and agree to and with the Grantee that for the purposes aforesald and upon, over, under and across the Perpetual Right-of-Way the Grantee shall for itself and its servants, agents, workmen, contractors and all other licensees of the Grantee together with machinery, vehicles, equipment, and materials be entitled at all times to enter, use, pass and repass, labour, construct, erect, install, dig, carry away soil or other surface or subsurface materials, clear of all trees, growth, buildings or obstruction now or hereafter in existence, as may be necessary, useful, or convenient in connection with the operations of the Grantee in relation to the Works;
- 1.3 Grant, convey, confirm and transfer unto the Grantee for Itself, and its servants, agents, workmen, contractors and all other licensees of the Grantee together with machinery, vehicles, equipment and materials the right at all reasonable times to enter upon and to pass and repass over such of the Lands of the Grantor as may reasonably be required for the purpose of ingress to and egress from the Perpetual Right-of-Way;
- 1.4 Grant, convey, confirm and transfer unto the Grantee for Itself, and
 Its servants, agents, workmen, contractors and all other licensees
 of the Grantee together with machinery, vehicles, equipment and
 materials for a period of days only from the date of
 this Agreement, the full, free and uninterrupted right, license, liberty,
 privilege, permission and right-of-way to enter upon, pass and repass,
 clear, labour, and use for the purpose of ingress and egress to and
 from the Perpetual Right-of-Way and for the purpose of storing machinery,




vehicles, equipment, material or supplies used or to be used in connection with the construction of the Works herein described, and for the purpose of placing or storing the surface or subsurface material to be excavated from the Perpetual Right-of-Way upon and over, but not under that part or parts of the Lands of the Grentor, shown outlined in green on Right-of-Way Plan number

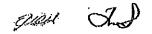
(hereinafter called the "Working Right-of-Way")

Provided always, and it is hereby agreed that nothing herein contained shall permit the Grantee to dig, trench or otherwise disturb the subsurface of the Working Right-of-Way and the Grantee shall only clear such trees and growth and interfere and disturb the surface of the Working Right-of-Way in a manner that is reasonably necessary in the conduct of its operations thereon;

- 2.0 THE GRANTOR HEREBY COVENANTS TO AND AGREES WITH THE GRANTEE, as follows:
- That the Grantor will not, nor permit any other person to erect, place, install or maintain any building, structure, mobile home, concrete driveway or patio, pipe, wire or other conduit on, over or under any portion of the Perpetual Right-of-Way so that it in any way interferes with or damages or prevents access to, or is likely to cause harm to Works authorized hereby to be installed in or upon the Perpetual Right-of-Way;
- 2.2 That the Grantor will not do nor knowingly permit to be done any act or thing which will interfere with or injure the said Works and in particular will not carry out any blasting on or adjecent to the Perpetual Right-of-Way without the consent in writing of the Grantee, provided that such consent shall not be unreasonably withheld:
- 2.3 That the Grantor will not substantially diminish the soil cover over any of the Works installed in the Perpetual Right-of-Way and in particular, without in any way limiting the generality of the foregoing, will not construct open drains or ditches along or across any of the Works installed in the Perpetual Right-of-Way;



- 2.4 That the Grantor will from time to time and at all times upon every reasonable request and at the cost of the Grantee do and execute or cause to be made, done or executed all such further and other lawful acts, deeds, things, devices, conveyances and assurances in law whatsoever for the better assuring unto the Grantee of the rights hereby granted.
- 3.0 THE GRANTEE HEREBY COVENANTS TO AND AGREES WITH THE GRANTOR, as follows:
- 3.1 That the Grantee will not bury any debris or rubbish of any kind in excavations or backfill, and will remove shoring and like temporary structures as backfilling proceeds;
- 3.2 That the Grantee will thoroughly clean all lands to which it has had access hereunder of all rubbish and construction debris created or placed thereon by the Grantee and will leave such lands in a neat and clean condition;
- 3.3 That the Grantee will, as soon as weather and soll conditions permit, and so often as it may exercise its right of entry hereunder to any of the Lands of the Grantor, replace the surface soil as nearly as may be reasonably possible to the same condition as it was prior to such entry, in order to restore the natural drainage to such lands. PROVIDED HOWEVER that nothing herein contained shall require the Grantee to restore any trees or other surface growth but the Grantee shall leave such lands in a condition which will not inhibit natural regeneration of such growth;
- 3.4 . That the Grantee will, as far as reasonably possible, carry out all work in a proper and workmanlike manner so as to do as little injury to the Lands of the Grantor as possible;
- 3.5 That the Grantee will make good at its own expense all damage or disturbance which may be caused to the surface soil of the Lands of the Grantor in the exercise of its rights hereunder;
- The Grantee will, as far as reasonably possible, restore any fences, lawns, flower beds, at its cost as nearly as may be reasonably possible to the same condition that they were in prior to any entry by the Grantee upon the Lands.



- 4.0 THE PARTIES HERETO EACH HEREBY COVENANT TO AND AGREE WITH THE OTHER, as follows:
- 4.1 The said Works referred to above, together with all pipes, valves, conduits, wires, casings, fittings, lines, meters, appliances, facilities, attachments or devices used in connection therewith shall constitute the Works;
- 4.2 Notwithstanding any rule of law or equity to the contrary, the Works brought on to, set, constructed, laid, erected in, upon or under the Perpetual Right-of-Way by the Grantee shall at all times remain the property of the Grantee notwithstanding that the same may be annexed or affixed to the freehold and shall at any time and from time to time be removable in whole or in part by the Grantee;
- 4.3 In the event that the Grantee abandons the Works or any part thereof the Grantee may, If It so elects, leave the whole or any part thereof in place;
- 4.4 That no part of the title in fee simple to the soil shall pass to or be vested in the Grantee under or by virtue of these presents and the Grantor may fully use and enjoy all of the Lands of the Grantor subject only to the rights and restrictions herein contained;
- 4.5 That the covenants herein contained shall be covenants running with the land and that none of the covenants herein contained shall be personal or binding upon the parties hereto, save and except during the Grantor's seisin or ownership of any interest in the Lands of the Grantor, and with respect only to that portion of the Lands of the Grantor of which the Grantor shall be seised or in which he shall have an interest, but that the Lands of the Grantor, nevertheless, be and remain at all times charged therewith;
- 4.6 If at the date hereof the Grantor is not the sole registered owner of the Lands of the Grantor, this Agreement shall nevertheless bind the Grantor to the full extent of his interest therein, and if he shall acquire a greater or the entire interest in fee simple, this Agreement shall likewise extend to such after-acquired interests;

See The

- 4.7 Where the expression "Grantor" includes more than one person, all covenants herein on the part of the Grantor shall be construed as being several as well as joint;
- 4.8 This Agreement shall enure to the benefit of and be binding upon the parties hereto and their respective heirs, administrators, executors, successors and assigns as the case may be and wherever the singular or masculine is used, it shall be construed as if the plural or the feminine or neuter, as the case may be, had been used, where the parties or the context hereto so require and the rest of the sentence shall be construed as if the grammatical and terminological changes thereby rendered necessary had been made.

IN WITNESS WHEREOF the parties hereto have executed these presents in the manner and on the date hereinafter appearing.

SIGNED, SEALED AND DELIVERED by the Grantor this day of 197 in the presence of:) } } } (Seal
Signature of Witness	\(\)
•	<u>}</u>
Address	}. }
1	} :
Occupation (as to all signatures of , Grantor)	}
The Corporate Seal of the Grantor was hereunto affixed this day of 197 in the presence of:	} }
	Seal
	{ }
The Corporate Seal of the) ·
was hereunto day of 197	Seal
Smargaret Rund	}
Clerk	} }

Excummendment or Avanse.

•		•	,	
1 HEREBY CERTIFY that, on the		day of	in the Province	, 19 , at c of British Columbia
oath of before me and acknowledged to me that maker thereof, and whose name thereof, and that executed the s	the person subscribed the same voluntarily, an), who i mention hereto as part	s personally know ed in the annexe that know	d by the evidence on own to me, appeared ed instrument as the the contents e of nineteen years.
	IN TESTIMONY wi	hereofThave her	ounto set my Ha	nd and Scal of Office, in the Province of
•	British Columbia	a, this,	day of	19 .
	•	•		
A STATE OF S		• •		
•	• •			•
		A Notuy Pu	ille by and for the Pravia nee for 1211/18 Allidarias	to of British Columbia,
@6	albande Le		,	are all here were all a second
XII	ringinit oi		EBB	
אומוטונסס הפודעופ עס בסאועסהי				t
TO WIT:		•		•
, .		15	•	• •
II,	•	', of the		
of 1. Y was personally present and di-				ke oath and say:
2. The said instrument was executed as I know the said part and the subscribing witness to Sworn before me at Province of British Columbia, this	and that the said instrument in the	t and am of the		igo of ninsteen years, en years,
day of	, 19	•		
.A Notary Public in and for the Province of B A Commissioner for taking Affideville for De	dilih Columbia:	•		
٠ - س	. •	۸.	,	
Acknowledgm	ent of Gläci	er of a C	aiparatio	n
I HEREBY CERTIFY that, bn the	•	day of	, in the Province	, 19 of British Columbia,
oath of			y has been prove	d by the evidence on roonally known to me,
appeared before me and acknowledged to me who subscribed his name to the annexed lust			, and	of that he'ls the person of the said
Muo apprended the terms to the supersed inst	·		and	affixed the seal of the
to the said Instrument, that he was first du the said Instrument, and that such corpora British Columbia,				
. IN	•	reof I have here	unto set my Ha	nd and Seal of Office,
	nt' British Columbia, one thousand nin		day of	in the Province of
•) interest	Notary Public in a	nd for the Province toking Affingylis for	of Britis Columbia. or Britis Columbia.

रोहर करसंबर्धि क्रुवेसीत पहेरी बर्क्सोक्स देनेकेन्स्यम ५३ क्षेत्रकारा रूप चुप्तकार एक नाम कन्दारमा करनाई होते बहुनीहरू के

er tift muste fie ab.

CONSENT TO GRANT OF RIGHT-OF-WAY

KNOW ALL MEN BY THESE PRESENTS that

. is the registered holder of a charge by way of against the within described property which said charge is registered in the Land Registry Office, City of Kamloops, , for and in consideration of the sum of One under number Dollar (\$1.00) paid by the to the said Chargeholder (the receipt whereof is hereby acknowledged), agrees with the its successors and assigns, that the within Right-of-Way shall be an encumbrance upon the within described property in priority to the said charge in the same manner and to the same effect as if it had been dated and registered prior to the said charge.

IN WITNESS WHEREOF the parties hereto have caused these presents to be signed, sealed and delivered in the presence of or in the presence of its duly authorized officers this , 197

SIGNED, SEALED AND DELIVERED by the Grantor this day of In the presence of: (Seal Signature of Witness Address Occupation (as to all signatures of Grantor) The Corporate Seal of the Grantor was hereunto affixed day of this (Seal 197 in the presence of:

SCHEDULE "G"

THIS INDENTURE made the

day of

, 197 .

BETWEEN:

HILLER HOMES LTD., Land Developer of Salmon Arm, in the Province of British Columbia

(hereinafter called the "Grantor")

OF THE FIRST PART

AND:

DISTRICT OF SALMON ARM, a municipal corporation having its offices at 8640 Harris Street, Salmon Arm, British Columbia

(hereinafter called the "Grantee")

OF THE SECOND PART

WHEREAS the Grantor is the registered owner of an estate in fee simple of ALL AND SINGULAR those certain parcels or tracts of land and premises situate, lying and being in the District of Salmon Arm, in the Province of British Columbia and being more particularly known and described as:

> Lot 4 Section 13 Township 20 Range 10 West of the Sixth Meridian Kamloops Division Yale District Plan

(hereinafter called the "Lands of the Grantor")

AND WHEREAS the Grantee is the registered owner of an estate in fee simple of ALL AND SINGULAR those certain parcels or tracts of land and premises situate, lying and being in the District of Salmon Arm, in the Province of British Columbia and being more particularly known and described as:

> Lot 5 Section 13 Township 20 Range 10 West of the Sixth Maridian Kamloops Division Yale District Plan

(hereinafter called the "Lands of the Grantee")

SCHEDULE "G"

AND WHEREAS the Grantor has by land use contract agreed to grant to the Grantee a right-of-way in perpetuity to permit the Grantee access from 22nd Street north-east to the Lands of the Grantee, across the Lands of the Grantor;

NOW THEREFORE THIS INDENTURE WITNESSETH that in consideration of the sum of One-parameters of Canada, now paid by the Grantee to the Grantor (the receipt and sufficiency of which is hereby acknowledged by the Grantor), and in consideration of the covenants and conditions hereafter contained to be observed and performed by the Grantee and for other valuable consideration:

- 1.0 THE GRANTOR DOTH HEREBY:
- 1.1 Grant, convey, confirm and transfer, in perpetuity, unto the Grantee, its successors and assigns, the owner for the time being of the Lands of the Grantee and its employees, agents, servants, workmen, citizens, and all other persons, at all times by day or night, with or without motor vehicles of any and all description, the full, free and uninterrupted right, license, liberty, privilege, permission and right-of-way to enter, use, go, return, pass-over and on that portion of the Lands of the Grantor more particularly shown outlined in red on plan annexed hereto (hereinafter called the "Right-of-Way") for the purpose of gaining access to the Lands of the Grantee.
- 2.0 THE GRANTOR HEREBY COVENANTS TO AND AGREES WITH THE GRANTEE, as follows:
- 2.1 That the Grantor will not, nor permit any other person to erect, place, install or maintain any building, structure, or obstruction over or under any portion of the Right-of-Way so that it in any way interferes with or damages or prevents access to the Right-of-Way or any Works installed upon the Right-of-Way by the Grantee.
- 3.0 THE GRANTEE HEREBY COVENANTS TO AND AGREES WITH THE GRANTOR, as follows:
- 3.1 The Grantee shall Keep the Right-of-Way clean and free of rubbish;
- 4.0 THE PARTIES HERETO EACH HEREBY COVENANT TO AND AGREE WITH THE OTHER, as follows:
- 4.1 The Grantee may fence the Right-of-Way and if the Right-of-Way is so fenced the Grantee shall maintain the fence;
- 4.2 The Grantee may, if it so desires, pave the Right-of-Way and if it does it shall maintain the pavement;

EBH J.

- 4.3 That no part of the title in fee simple to the soil shall pass to or be vested in the Grantee under or by virtue of these presents and the Grantor may fully use and enjoy all of the Lands of the Grantor subject only to the rights and restrictions herein contained;
- 4.4 That the covenants herein contained shall be covenants running with the Land and that none of the covenants herein contained shall be personal or binding upon the parties hereto, save and except during the Grantor's selsin or ownership of any interest in the Lands of the Grantor, and with respect only to that portion of the Lands of the Grantor of which the Grantor shall be selsed or in which he shall have an interest, but that the Lands of the Grantor, nevertheless, be and remain at all times charged herewith;
- 4.5 This Agreement shall enure to the benefit of and be binding upon the parties hereto and their successors and assigns, and their heirs and administrators respectively;
- 4.6 This Indenture shall be construed into a covenant running with the Land.

IN WITNESS WHEREOF the parties hereto have executed these presents in the manner and on the date hereinafter appearing.

SIGNED, SEALED AND DELIVERED by the Grantor this day of	} { (Seal)
, 197 In the presence of:	
Name:	
Address:	
Clty:	
Occupation: (as to all signatures of Grantor)	
THE CORPORATE SEAL OF THE GRANTOR was hereunto affixed this day of 197 in the presence of:	(Seal)
THE CORPORATE SEAL OF THE DISTRICT OF SALMON ARM was hereunto affixed this day of , 197 in the presence of:	(Seal)
Emargant Rund	

DATED:

BETWEEN:

ELMER BENNIE HILLER

AND:

DISTRICT OF SALMON ARM

RIGHT-OF-WAY AGREEMENT

J. GALT WILSON Barrister and Solicitor

#1 - 246 Lawrence Avenue Kelowna, B.C. VIY 6L3



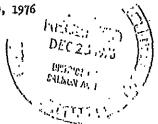
THE ROYAL BANK OF CANADA

INTERNATIONAL CENTRE PER BOX 1133 VANCOUVER, BUTTISTE CREATIMBEA VOE DET

December 20, 1976

The Corporation of the District of Salmon Arm P.O. Box 40 . Salmon Arm, B.C.

Dear Sira:



TRREVOCABLE COMMERCIAL LETTER OF OREDIT NO. 4990/G23

We hereby authorize you to draw on THE ROYAL BANK OF CANADA, INTERNATIONAL CENTRE, VANCOUVER, B.C. V6E 3F3, for account of Hiller Homes Ltd., Salmon Arm, B.C. up to an aggregate amount of C\$13\dagger,500.00 (ONE HUNDRED AND THIRTY-FOUR THOUSAND, FIVE HUNDRED CANADIAN DOLLARS) available by drafts at sight for 100% of value.

COVERING SERVICES TO PARCEL "A" ON PLAN "B" 7098 OF LOT 2, EXCEPT PARTS INCLUDED IN PLANS 7032 AND 20121 AND LOT 2 EXCEPT THOSE PORTIONS:

- 1. SHOWN AS PARCEL 30 ON PLAN "A" 1064
 2. INCLUDED ON PLANS "B" 7098 AND 7032 ALL OF S 13, T 20, R 10, PLAN 1511.
- 1. Drawings are to be made in writing to THE ROYAL BANK OF CANADA, INTERNATIONAL CENTRE, VANCOUVER, B.C. Partial drawings may be made.
- The bank will not inquire as to whether or not the Corporation has a right to make demand on the Letter of Credit.
 This Letter of Credit is irrevocable up to the expiry date.

DRAFTS MUST BE DRAWN AND NEGOTIATED NOT LATER THAN DECEMBER 31, 1977.

The drafts drawn under this Credit are to be endorsed hereon and shall state on their face that they are drawn under THE ROYAL BANK OF CANADA, INTERNATIONAL CENTRE, VANCOUVER, B.C. Letter of Credit No. 4990/G23.

Counteratened,

· -- ::;--: (122)......

I.J. Jenkine

Latters of Credit Officer

I.M. Dunlop

Assistant Manager

Letters of Credit Department

kt.

!

FORM NO. 206 ACKNOWLEDGMENT BY OFFICEN OF A CORPORATION.

Acknowledgment of Officer of a Corporation

	ا بر شد			
I HEREBY CERTIRY that; on the	2(5)	day of	March	, 1977
# Salmon Arm Kanladis			, in the Pr	ovince of British Columbia,
onthol appeared before me and acknowledged District of Salmon I	سيمسما	(whose-li	lend <mark>iy-liks-baon</mark>	proved by-the evidence-on-
in him of	runk bullman	S 1.0. 40 B	, wi∤m-l	a) perionally known to me,
appeared before me and acknowledged	to me that the line	withy on .	and clink	. FAIRMATTER OF
District of Salmon A	(rm	, , ,		oug this grant the beirous
truo, annacionori bitti turilelia bila mantel.	ên tilbitrillelit 192 1	tiegolye ke sakh	olenky to	Modern or me will
DIRECTOR OF DETINOUS	gri tiir	1		and affixed the seal of the
said District of Satto to the said Instrument, that he said	LMOR ARM			f and not the told real to
the said Instrument, and that such c	orporation is legally	entitled to hold	and dispose of	land in the Province of
British Columbia.				
	in testimony	whereof I have	hereginto set in	y Hand and Seal of Office,
/				in the Province of
<i>[</i> .	British Colu	mbia, this 🚁	Er h day o	i March
	one thousan	d oine liundred o	nd geventy	r֊even .
N, BRUCE K	ULLA	/· ×	~ A	V (1 /)
N. 63 Saya	01184	<u> </u>	C Much	Ali XXX
Keinjoshal	3. Q.,	A Holory Robil	e to dod for the Pr	ovika of Delyki Colimbia
m. s.esa fi Si	ที่เป็ญ	w datuntigradie	et real tribing wither	date to estima combitor

NOTE ... where the person making the activation to be described to the oppicer taking the same, benike out the words in bracket.

Atknowledgment of Maker

1 HERBBY CERTIFY that, on the	day of	in the Province of Briti	19 , at sh Golumbia
), v the person men ubscribed thereto as p	entity has been proved by the who is personally known to a tioned in the annexed instru art that know of the full age of nin	ne, appeared iment as the the contents
pt '	TIMONY whereof I have	hereunio set my Hand and in ti day of	Scal of Office, se Province of 19
		`.·.	
CY on the	. بەمىنە مىلىن بىلىنى . مارى	ery Public in and for the Prophets of Bildsh unlestance for to Noy Allidevils for Bildsh C	Calumbia. Alumbia.
Liftida	bit or Eath	tness	
Aimedide of birthe of the controls of the control			•
I, I was personally present and did see the		British Columbia, make oath	and says
the park thereto, for the purposes name. 2. The said instrument was executed at 3. I know the said part , and that 4. I am the subscribing witness to the said	ŧ	of the full age of nh the full age of sixteen years	
Sworn before me at Province of British Columbia, this day of , 19	in the }	•	<i>!</i>
A Notary Public in ond for the Province of British Coto A Commissioner for toxing Afficavits for British Coton	uible.	**	,
Acknowledgment n	f Other of a	Corporation	
1 HEREBY CERTIFY that, bit the 21 Elmen Benne	ALTIK.	Garch AD, in the Province of Britis	
appeared belore me and acknowledged to me that he spicared belore me and acknowledged to me that he who abscribed his name to the annivered instrument a come form of the said Instrument, that he was first duly alshow	the Provident that the transfer to	personally i and that he	cnown to me, of is the person of the said
the said Instrument, and that such corporation is British Columbia.	legally entitled to hold	and dispose of land in the	Province of
ค้า / Britis	h Columbia, this 1 600 housand ripe. hundred in	They of name of the state of th	L'AD.



THE ROYAL BANK OF CANADA

INTERNATIONAL CINERS PO BOX 1151 VARCORVER BRITISH COLOMBA S6F UPI

December 20, 1976;

The Corporation of the District of Salmon Arm P.O. Box 40 Salmon Arm, B.C.

Dear Sirs:

IRREVOCABLE COMMERCIAL LETTER OF CHEDIT NO. 1990/024

We hereby authorize you to draw on THE ROYAL BANK OF CANADA, INTERNATIONAL CENTRE, VANCOUVER, B.G. VER 3P3, for account of Hiller Romes Limited, Saligon Arm, B.C. up to an aggregate amount of GAN\$36,000.00 (MIRRY-SIX THOUSAND CANADIAN DOLLARS) available by drafts at eight for 100% of value.

COVERING BERVIOES TO PARCEL "A" ON PLAN "B" 7028 OF LOT 2, EXCEPT PARTS INCLUDED IN PLANS 7032 AND 20121 AND LOT 2 EXCEPT THOSE PORTIONS:

1. SHOWN AS PARCED 30 ON PLAN "A" 1064
2. INCLUDED ON PLANS "B" 7090 AND 7032 ALL OF \$13, T 20,

'R 10, PLAN 1511,

Drawings are to be made in uniting to THE ROYAL BANK OF CANADA, INTERNALIZABLE CENTRE, VANCOUVER, B.C. Partial Chayings may be made.

The bank will not inquire as to whether or not the Corporation has a right to make demand on the Letter of Credit. This letter of Credit is irrevocable up to the expiry date.

DRAFTS MUST BE DRAWN AND NEGOTIATED NOT LATER THAN DECEMBER 31, 1977.

The drafts drawn under this Oredit are to be endorsed bereon and shall state on their face that they are drawn under TIM ROYAL BANK OF JANADA, INTERNATIONAL CENTER, VANCOUVER, B.C. Letter of Credit No. 1990/G21.

Countersigned,

L.J. Jenisina

Lettera of Credit Officer

kt/

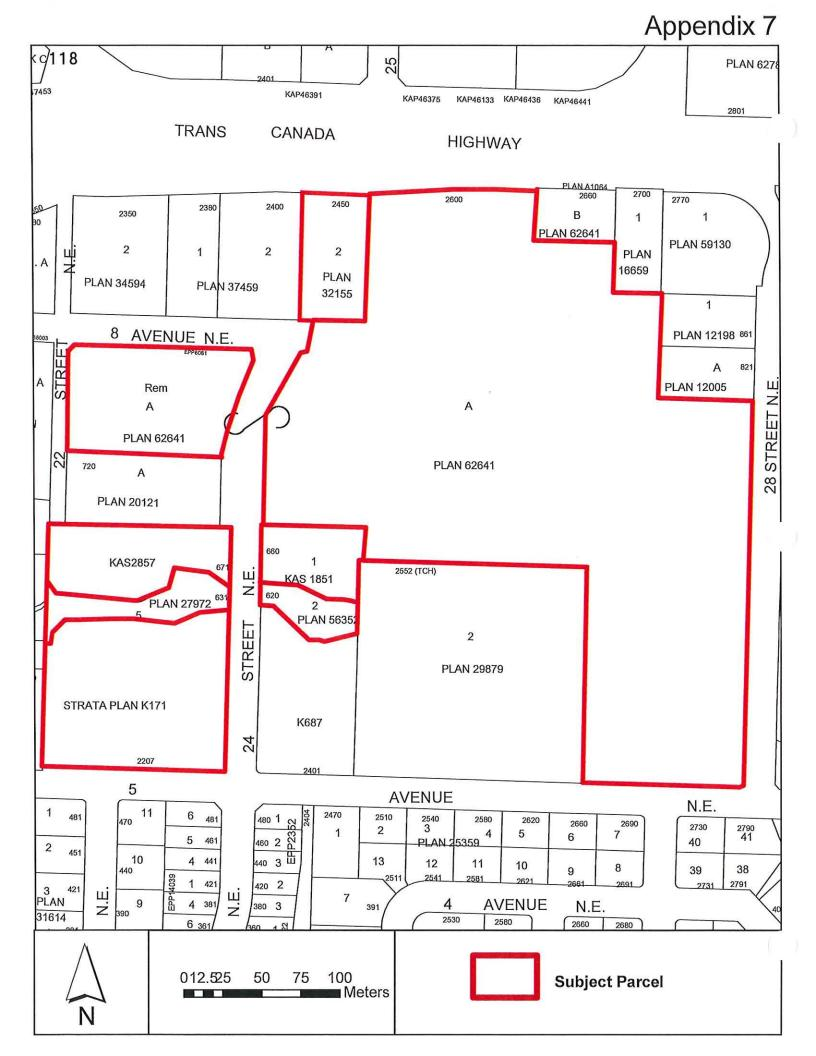
Yours (truly

I.M. Dunlop

Assistant Kanager

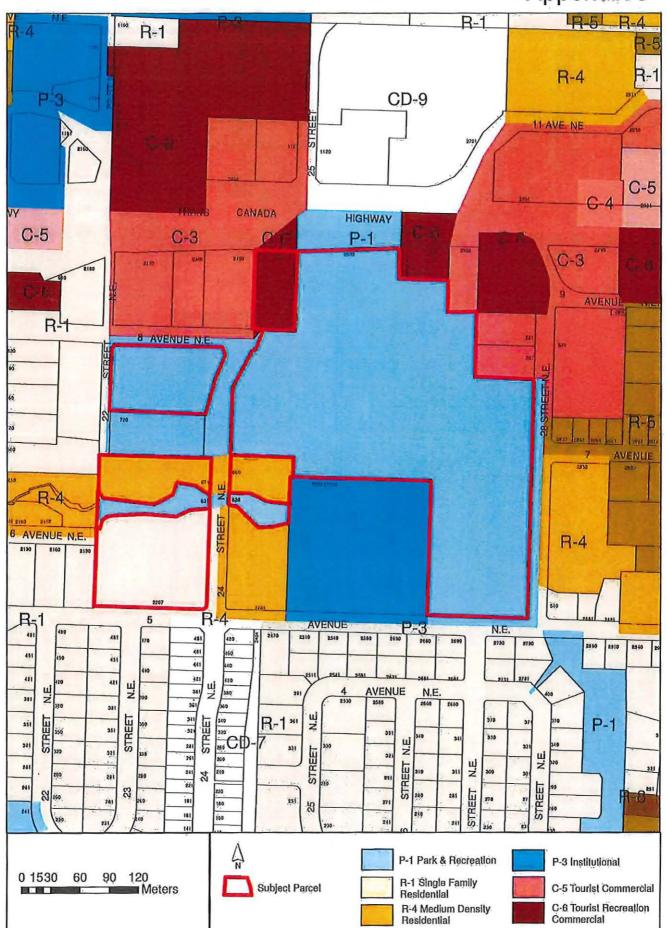
Lotters of Credit Department


ad go





Appendix 9





LAND USE CONTRACT

THIS AGREEMENT made the ITA day of Scotlamber, 1977,

BETWEEN:

DISTRICT OF SALMON ARM, a municipal corporation having its place of business at 8640 Harris Street, Salmon Arm, in the Province of British Columbia,

(hereinafter called the "Municipality")

OF THE FIRST PART

AND:

RALPH EDMUND LUND, "Forester", General Delivery, Canoe, B.C.,

(hereinafter called the "Developer")

OF THE SECOND PART

WHEREAS the Municipality, pursuant to Section 702A of the Municipal Act, may, notwithstanding any by-law of the Municipality, or Section 712 or 713 of the Municipal Act, enter into a land use contract containing such terms and conditions for the use and development of land as may be agreed upon with a developer, and thereafter the use and development of the land shall be in accordance with the land use contract;

AND WHEREAS the Municipal Act requires that the Municipal Council consider the criteria set out in Section 702(2) and 702A(1) in arriving at the terms, conditions and considerations contained in a land use contract;

AND WHEREAS the Council of the Municipality, having given due consideration to the criteria set forth in Sections 702(2) and 702A(1) of the Municipal Act, have agreed to the terms, conditions and considerations herein contained;

AND WHEREAS If the land is within a radius of one-half mile of the intersection of a controlled access highway and another highway, the approval of the Minister of Highways to the terms hereof must be obtained;

AND WHEREAS the land is within a development area of the

Municipality;

BRECKARD & KIEHLBAUCH

DISTRICT OF SALMON ARM EN SERVI Nominal_ Paternesis Ever

LAUD USE CONTRACT

AND WHEREAS the Municipality and the Developer both acknowledge that the Council of the Municipality could not enter into this Agreement until the Council held a public hearing in relation to this Agreement, and considered any opinions expressed at such hearing, and unless at least two-thirds of all of the members of the Council present at the meeting at which the vote is taken and entitled to vote on the by-laws voted in favour of the by-law authorizing the Municipality to enter into this Contract;

NOW THEREFORE THIS AGREEMENT WITNESSETH that In consideration of the premises and the conditions and covenants hereinafter set forth, the Municipality and the Developer covenant and agree as follows:

1. The Developer is the registered owner of an estate in fee simple of all and singular that certain parcel or tract of land and premises, situate, lying and being in the District of Salmon Arm, in the Province of British Columbia, and being more particularly known and described as:

Lot "A"
Section 5
Township 21
Range 9
West of the 6th Meridian
Kamioops Division Yale District
Plan 13942
District of Salmon Arm

Hereto Is annexed Easement 107231E over that part of Lot 2, Plan 1795 shown outlined in green on Plan 13942, see 261487F

(hereinafter called the "Land")

CONSENTS

2. The Developer has obtained the consent of all persons having a registered interest in the Land as set out in the schedule prefacing the consents to the use and development set forth herein which consents are attached hereto.

DEVELOPMENT

3. The Land may be subdivided strictly in accordance with the Plan of Subdivision annexed hereto as Schedule "A" subject to the approval of the Approving Officer of the Municipality.

COMPLIANCE

4. Except as hereinafter specifically provided, the Developer shall in his use and development of the Land comply with all of the by-laws of the Municipality.

EXTRA OFF-SITE COSTS

5. It is acknowledged that as a result of the Developer paying the funds hereinafter specified, the Municipality acknowledges that the development proposed will not create an excessive cost to be borne by the Municipality at this time. It is further acknowledged by the parties

hereto that the impact of the proposed development on the present and future public costs has to a large extent been eliminated as a result of the Daveloper providing the funds hereinafter specified and carrying out the works provided for in this Contract, and providing the restrictive covenants as herein provided. The Developer shall pay to the Municipality, in cash, at the time of the execution of this Agreement the sum of THREE HUNDRED (\$300.00) DOLLARS for new lot created by the subdivision more particularly shown in Schedule "A", it being understood and agreed that this sum is required by the Municipality as impost fee which has been set by by-law of the Municipality. The District further agrees that it will bear the cost of that portion of the survey required to plant the iron post referred to on Schedule "A" denoted as witness iron post.

ON-SITE SERVICES

6. The parties agree that there are no on-site services required to be provided by the Developer, and the Developer agrees to provide at his own expense a restrictive covenant in accordance with Section 24(a) of the Land Registry Act for the purpose of restricting further subdivision of the land, and further, to provide that no future demand shall be made by any owner of the land to extend any services of the District to the land which have not as of the date of this Agreement already been extended to the land, the that attached hereto and marked Schedule "B" Is the restrictive covenant to give effect to the same.

OFF-SITE

7. There are no off-site services required.

SERVICES

ACCESS

8. The Developer covenants and agrees that there shall be no cost to the Municipality for any driveways required by the Developer to provide access to the two parcels to be created by the subdivision plan.

INSPECTION

FEE

9. The Developer shall pay to the Municipality any legal costs incurred by the Municipality in the preparation and registration of this Contract.

NCORPORATION

10. The Schedules "A" and "B" are hereby incorporated into and made a part of this Agreement.

REPRESENTATIONS 11.

it is understood and agreed that the Municipality has made no representations, covenants, warranties, guarantees, promises or agreements (verbal or otherwise) with the Developer and the Developer has made no representations, covenants, warranties, guarantees, promises or agreements (veral or otherwise) with the Municipality in either case other than those in this Contract.

REGISTRATION

12. This Agreement shall be construed as running with the Land and shall be registered in the Land Registry Office, Kamloops, British Columbia, by the Municipality pursuant to the provisions of Section 702A(4) of the Municipal Act.

INTERPRETATION

Whenever the singular or masculine is used herein, the same shall be construed as meaning the plural, feminine or body corporate or politic where the context or the parties so require.

BINDING

Except as hereinafter provided, this Agreement shall enure 14. to the benefit of and be binding upon the parties herato and their respective heirs, executors, successors and assigns.

DISCHARGE

It is further understood and agreed by the parties hereto that in the event the subdivision herein provided at any future date conforms to all District by-laws and all services deemed necessary by the District are provided to the subdivided lands, this Contract shall be discharged by the Municipality by the registration in Land Registry Office at Kamloops of a Quit Claim Deed referring to the registration of this Contract.

THIS AGREEMENT WAS APPROVED by an affirmative vote of at least two-thirds of all the members of the Council of the Municipality present at the meeting at which the vote is taken and entitled to vote on the by-law authorizing this Contract on the 24.4 day of Acelej..., A.D. 1977.

IN WITNESS WHEREOF the said parties to this Agreement have hereunto set their hands and seals the day and year first above written.

THE CORPORATE SEAL OF THE DISTRICT OF SALMON ARM was hereunto affixed in the presence of:

(seal)

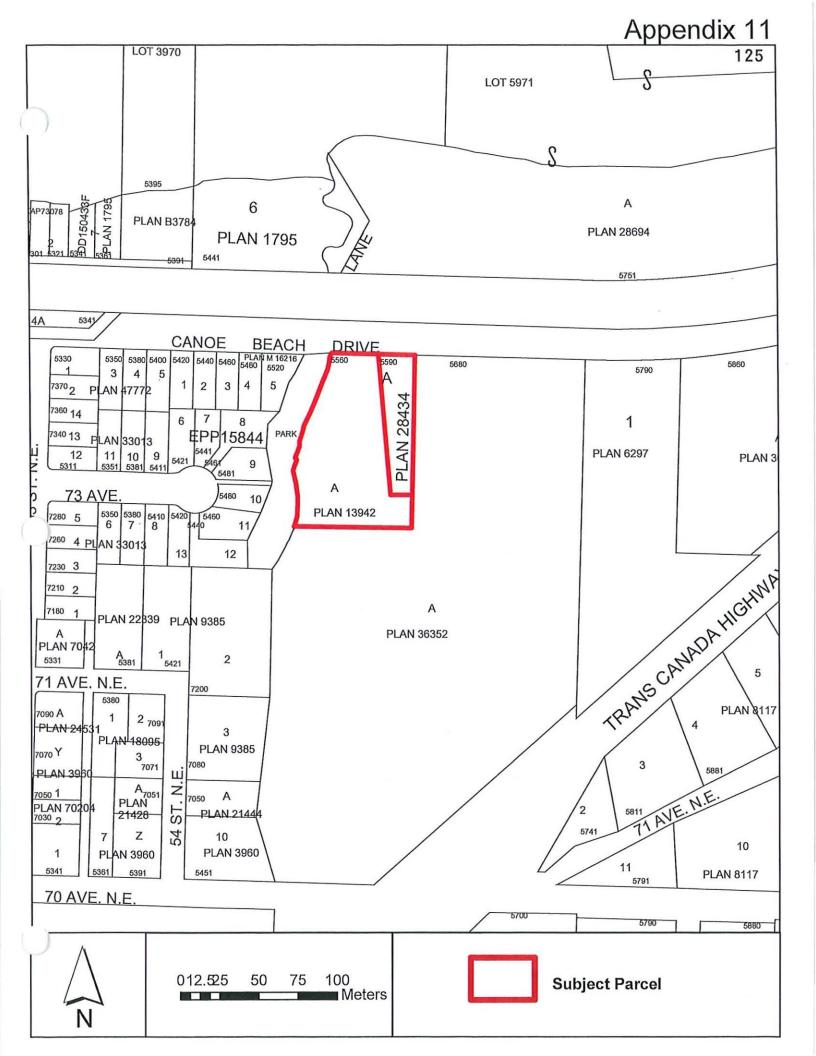
RALPH EDMUND LUND

APPROVED UNDER THE CONTROLLED ACCESS HIGHWAYS ACT THIS 24

goewer.

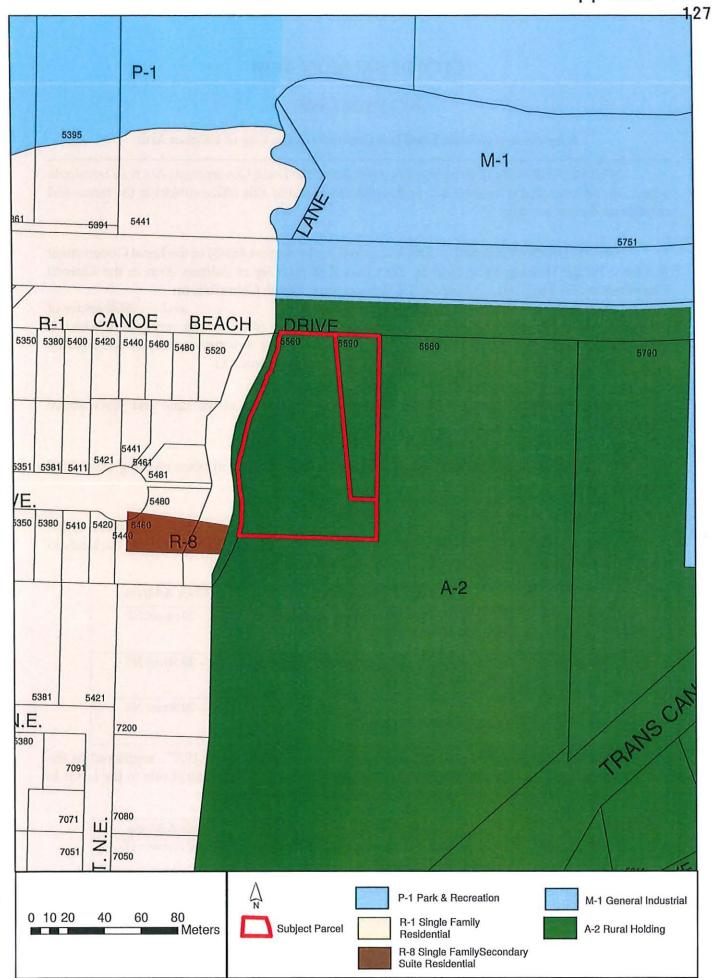
DAY OF

APPROVING OFFICER, MINISTRY OF HIGHWAYS & PUBLIC WORKS



126 PLAN 28 PLAN 6 PLAN 36352 120 Meters 60 90 15 30 Subject Parcel

Appendix 13



CITY OF SALMON ARM

BYLAW NO. 4400

A bylaw to terminate Land Use Contracts in the City of Salmon Arm

WHEREAS the City of Salmon Arm pursuant to the Local Government Act may terminate a land use contract that is entered into and registered in a land title office subject to the terms and conditions therein set out;

AND WHEREAS mandatory notice required under section 466(5) of the Local Government Act for a Public Hearing to be held by the Council of the City of Salmon Arm in the Council Chambers at City Hall, 500 – 2 Avenue NE, Salmon Arm, British Columbia, on

, 2020 at the hour of 7:00 p.m. and was published in the and , 2020 issues of the Salmon Arm Observer and delivered at least 10 days prior of all parcels, any part of which is subject to the land use contract that the bylaw will terminate or is within a distance specified by bylaw from that part of the area that is subject to that land use contract.;

AND WHEREAS the said Public Hearing was duly held at the time and place above mentioned;

NOW THEREFORE the Council of the City of Salmon Arm in open meeting assembled enacts as follows:

1. That "District of Salmon Arm Land Use Contract Bylaw No. 12, 1977", registered in the Kamloops Land Title Office under document number M61302 against title to the lands in the table below and further shown on Schedule 'A', is terminated:

PID	Legal Description	Civic Address
004-562-241	Lot 3, Section 24, Township 20, Range 10, W6M, KDYD, Plan 28370	1311 – 20 Street NE
004-562-224	Lot 2, Section 24, Township 20, Range 10, W6M, KDYD, Plan 28370	1331 – 20 Street NE
004-562-208	Lot 1, Section 24, Township 20, Range 10, W6M, KDYD, Plan 28370	1351 - 20 Street NE

2. That "District of Salmon Arm Land Use Contract Bylaw No. 1, 1977", registered in the Kamloops Land Title Office under document number M17793 against title to the lands in the table below and further shown on Schedule 'B', is terminated:

PID	Legal Description	Civic Address
003-512-223	Lot 2, Section 13, Township 20, Range 10,	2450 - 10 Avenue (TCH)
	W6M, KDYD, Plan 32155	NE
024-233-536	Lot A, Section 13, Township 20, Range 10, W6M, KDYD, Plan KAP62641, Except Plan	2600 - 10 Avenue (TCH)
	W6M, KDYD, Plan KAP62641, Except Plan	NE
	EPP6081	

004-659-848	Lot 5, Section 13, Township 20, Range 10, W6M, KDYD, Plan 27972, Except Plan KAP56352	631 – 24 Street NE
023-333-201	Lot 2, Section 13, Township 20, Range 10, W6M, KDYD, Plan KAP56352	620 – 24 Street NE
002-613-719	Strata Lot 1, Section 13, Township 20, Range 10, W6M, KDYD, Strata Plan KAS171	2207 - 5 Avenue NE
002-613-727	Strata Lot 2, Section 13, Township 20, Range 10, W6M, KDYD, Strata Plan KAS171	2213 5 Avenue NE
002-613-751	Strata Lot 3, Section 13, Township 20, Range 10, W6M, KDYD, Strata Plan KAS171	2221 - 5 Avenue NE
002-613-760	Strata Lot 4, Section 13, Township 20, Range 10, W6M, KDYD, Strata Plan KAS171	2229 – 5 Avenue NE
002-613-778	Strata Lot 5, Section 13, Township 20, Range 10, W6M, KDYD, Strata Plan KAS171	2299 – 5 Avenue NE
002-613-786	Strata Lot 6, Section 13, Township 20, Range 10, W6M, KDYD, Strata Plan KAS171	2291 – 5 Avenue NE
002-613-794	Strata Lot 7, Section 13, Township 20, Range 10, W6M, KDYD, Strata Plan KAS171	2285 – 5 Avenue NE
002-613-808	Strata Lot 8, Section 13, Township 20, Range 10, W6M, KDYD, Strata Plan KAS171	2277 - 5 Avenue NE
002-613-816	Strata Lot 9, Section 13, Township 20, Range 10, W6M, KDYD, Strata Plan KAS171	2235 - 5 Avenue NE
002-613-832	Strata Lot 10, Section 13, Township 20, Range 10, W6M, KDYD, Strata Plan KAS171	2241 - 5 Avenue NE
002-613-841	Strata Lot 11, Section 13, Township 20, Range 10, W6M, KDYD, Strata Plan KAS171	2249 - 5 Avenue NE
002-613-859	Strata Lot 12, Section 13, Township 20, Range 10, W6M, KDYD, Strata Plan KAS171	2255 – 5 Avenue NE
002-613-867	Strata Lot 13, Section 13, Township 20, Range 10, W6M, KDYD, Strata Plan KAS171	2263 – 5 Avenue NE
002-613-875	Strata Lot 14, Section 13, Township 20, Range 10, W6M, KDYD, Strata Plan KAS171	2269 – 5 Avenue NE
002-613-883	Strata Lot 15, Section 13, Township 20, Range 10, W6M, KDYD, Strata Plan KAS171	523 - 24 Street NE
002-613-891	Strata Lot 16, Section 13, Township 20, Range 10, W6M, KDYD, Strata Plan KAS171	519 - 24 Street NE
002-613-913	Strata Lot 17, Section 13, Township 20, Range 10, W6M, KDYD, Strata Plan KAS171	515 - 24 Street NE
002-613-921	Strata Lot 18, Section 13, Township 20, Range 10, W6M, KDYD, Strata Plan KAS171	511 - 24 Street NE
002-613-930	Strata Lot 19, Section 13, Township 20, Range 10, W6M, KDYD, Strata Plan KAS171	507 - 24 Street NE
002-613-948	Strata Lot 20, Section 13, Township 20, Range 10, W6M, KDYD, Strata Plan KAS171	503 – 24 Street NE
002-613-956	Strata Lot 21, Section 13, Township 20, Range 10, W6M, KDYD, Strata Plan KAS171	527 - 24 Street NE
002-613-972	Strata Lot 22, Section 13, Township 20, Range 10, W6M, KDYD, Strata Plan KAS171	531 - 24 Street NE
002-613-981	Strata Lot 23 Section 13, Township 20, Range 10, W6M, KDYD, Strata Plan KAS171	535 - 24 Street NE

Strata Lot 24, Section 13, Township 20, Range 10, W6M, KDYD, Strata Plan KAS171	539 – 24 Street NE
Strata Lot 25, Section 13, Township 20, Range	543 - 24 Street NE
	FAT DACE
10, W6M, KDYD, Strata Plan KAS171	547 – 24 Street NE
Strata Lot 27, Section 13, Township 20, Range 10, W6M, KDYD, Strata Plan KAS171	579 – 24 Street NE
Strata Lot 28, Section 13, Township 20, Range	583 – 24 Street NE
Strata Lot 29, Section 13, Township 20, Range	587 – 24 Street NE
Strata Lot 30, Section 13, Township 20, Range	591 – 24 Street NE
Strata Lot 31, Section 13, Township 20, Range	595 – 24 Street NE
Strata Lot 32, Section 13, Township 20, Range 10, W6M, KDYD, Strata Plan KAS171	599 – 24 Street NE
Strata Lot 33, Section 13, Township 20, Range 10, W6M, KDYD, Strata Plan KAS171	555 – 24 Street NE
Strata Lot 34, Section 13, Township 20, Range 10, W6M, KDYD, Strata Plan KAS171	559 – 24 Street NE
Strata Lot 35, Section 13, Township 20, Range 10, W6M, KDYD, Strata Plan KAS171	563 – 24 Street NE
Strata Lot 36, Section 13, Township 20, Range 10, W6M, KDYD, Strata Plan KAS171	567 – 24 Street NE
Strata Lot 37, Section 13, Township 20, Range	571 – 24 Street NE
Strata Lot 38, Section 13, Township 20, Range	575 – 24 Street NE
Strata Lot 1, Section 13, Township 20, Range	#1, 671 – 24 Street NE
Strata Lot 2, Section 13, Township 20, Range	#2, 671 - 24 Street NE
Strata Lot 3, Section 13, Township 20, Range 10, W6M, KDYD, Strata Plan KAS2857	#3, 671 – 24 Street NE
Strata Lot 4, Section 13, Township 20, Range 10, W6M, KDYD, Strata Plan KAS2857	#4, 671 – 24 Street NE
Strata Lot 5, Section 13, Township 20, Range 10, W6M, KDYD, Strata Plan KAS2857	#17, 671 – 24 Street NE
Strata Lot 6, Section 13, Township 20, Range 10, W6M, KDYD, Strata Plan KAS2857	#18, 671 – 24 Street NE
Strata Lot 7, Section 13, Township 20, Range 10, W6M, KDYD, Strata Plan KAS2857	#5, 671 – 24 Street NE
Strata Lot 8, Section 13, Township 20, Range 10, W6M, KDYD, Strata Plan KAS2857	#6, 671 – 24 Street NE
Strata Lot 9, Section 13, Township 20, Range 10, W6M, KDYD, Strata Plan KAS2857	#7, 671 – 24 Street NE
Strata Lot 10, Section 13, Township 20, Range 10, W6M, KDYD, Strata Plan KAS2857	#8, 671 – 24 Street NE
	10, W6M, KDYD, Strata Plan KAS171 Strata Lot 25, Section 13, Township 20, Range 10, W6M, KDYD, Strata Plan KAS171 Strata Lot 26, Section 13, Township 20, Range 10, W6M, KDYD, Strata Plan KAS171 Strata Lot 27, Section 13, Township 20, Range 10, W6M, KDYD, Strata Plan KAS171 Strata Lot 28, Section 13, Township 20, Range 10, W6M, KDYD, Strata Plan KAS171 Strata Lot 29, Section 13, Township 20, Range 10, W6M, KDYD, Strata Plan KAS171 Strata Lot 30, Section 13, Township 20, Range 10, W6M, KDYD, Strata Plan KAS171 Strata Lot 31, Section 13, Township 20, Range 10, W6M, KDYD, Strata Plan KAS171 Strata Lot 31, Section 13, Township 20, Range 10, W6M, KDYD, Strata Plan KAS171 Strata Lot 32, Section 13, Township 20, Range 10, W6M, KDYD, Strata Plan KAS171 Strata Lot 33, Section 13, Township 20, Range 10, W6M, KDYD, Strata Plan KAS171 Strata Lot 34, Section 13, Township 20, Range 10, W6M, KDYD, Strata Plan KAS171 Strata Lot 35, Section 13, Township 20, Range 10, W6M, KDYD, Strata Plan KAS171 Strata Lot 36, Section 13, Township 20, Range 10, W6M, KDYD, Strata Plan KAS171 Strata Lot 36, Section 13, Township 20, Range 10, W6M, KDYD, Strata Plan KAS171 Strata Lot 37, Section 13, Township 20, Range 10, W6M, KDYD, Strata Plan KAS171 Strata Lot 38, Section 13, Township 20, Range 10, W6M, KDYD, Strata Plan KAS171 Strata Lot 38, Section 13, Township 20, Range 10, W6M, KDYD, Strata Plan KAS171 Strata Lot 38, Section 13, Township 20, Range 10, W6M, KDYD, Strata Plan KAS2857 Strata Lot 4, Section 13, Township 20, Range 10, W6M, KDYD, Strata Plan KAS2857 Strata Lot 5, Section 13, Township 20, Range 10, W6M, KDYD, Strata Plan KAS2857 Strata Lot 6, Section 13, Township 20, Range 10, W6M, KDYD, Strata Plan KAS2857 Strata Lot 6, Section 13, Township 20, Range 10, W6M, KDYD, Strata Plan KAS2857 Strata Lot 6, Section 13, Township 20, Range 10, W6M, KDYD, Strata Plan KAS2857 Strata Lot 7, Section 13, Township 20, Range 10, W6M, KDYD, Strata Plan KAS2857 Strata Lot 6, Section 13, Township 20, Range 10, W6M, KDYD, Strata Plan KAS2857 Strata Lot

026-535-173	Strata Lot 11, Section 13, Township 20, Range 10, W6M, KDYD, Strata Plan KAS2857	#15, 671 – 24 Street NE
026-535-181	Strata Lot 12, Section 13, Township 20, Range	#16, 671 – 24 Street NE
020-000-101	10, W6M, KDYD, Strata Plan KAS2857	#10, 071 - 2± 5deet 14L
007 757 070		414 (71 OACI - LNIF
026-756-978	Strata Lot 13, Section 13, Township 20, Range	#14, 671 – 24 Street NE
	10, W6M, KDYD, Strata Plan KAS2857	
026-756-986	Strata Lot 14, Section 13, Township 20, Range	#13, 671 – 24 Street NE
	10, W6M, KDYD, Strata Plan KAS2857	
026-756-994	Strata Lot 15, Section 13, Township 20, Range	#12, 671 - 24 Street NE
	10, W6M, KDYD, Strata Plan KAS2857	
026-757-001	Strata Lot 16, Section 13, Township 20, Range	#11, 671 - 24 Street NE
	10, W6M, KDYD, Strata Plan KAS2857	
026-757-010	Strata Lot 17, Section 13, Township 20, Range	#10, 671 - 24 Street NE
	10, W6M, KDYD, Strata Plan KAS2857	
026-757-028	Strata Lot 18, Section 13, Township 20, Range	#9, 671 - 24 Street NE
	10, W6M, KDYD, Strata Plan KAS2857	,
023-658-240	Strata Lot 1, Section 13, Township 20, Range	#1, 660 - 24 Street NE
	10, W6M, KDYD, Strata Plan KAS1851	,
023-658-258	Strata Lot 2, Section 13, Township 20, Range	#2, 660 – 24 Street NE
020 000 200	10, W6M, KDYD, Strata Plan KAS1851	" " " " " " " " " " " " " " " " " " "
023-658-266	Strata Lot 3, Section 13, Township 20, Range	#3, 660 – 24 Street NE
020-050-200	10, W6M, KDYD, Strata Plan KAS1851	#5, 000 - 24 Sucet NL
023-658-274	Strata Lot 4, Section 13, Township 20, Range	#4, 660 – 24 Street NE
025-050-274	10, W6M, KDYD, Strata Plan KAS1851	#4,000 - 24 Sacet NE
023-868-066	Strata Lot 5, Section 13, Township 20, Range	#5, 660 - 24 Street NE
023-000-000		#5,000 ~ 24 Siteet NE
000 000 001	10, W6M, KDYD, Strata Plan KAS1851	#6 660 04 Chin -1 NTF
023-868-091	Strata Lot 6, Section 13, Township 20, Range	#6, 660 – 24 Street NE
	10, W6M, KDYD, Strata Plan KAS1851	U= 440 - 400 - 335
023-868-112	Strata Lot 7, Section 13, Township 20, Range	#7, 660 – 24 Street NE
	10, W6M, KDYD, Strata Plan KAS1851	
023-868-121	Strata Lot 8, Section 13, Township 20, Range	#8, 660 – 24 Street NE
	10, W6M, KDYD, Strata Plan KAS1851	
023-869-267	Strata Lot 9, Section 13, Township 20, Range	#9, 660 ~ 24 Street NE
	10, W6M, KDYD, Strata Plan KAS1851	
023-869-275	Strata Lot 10, Section 13, Township 20, Range	#10, 660 - 24 Street NE
	10, W6M, KDYD, Strata Plan KAS1851	
023-869-283	Strata Lot 11, Section 13, Township 20, Range	#11, 660 - 24 Street NE
	10, W6M, KDYD, Strata Plan KAS1851	
023-869-291	Strata Lot 12, Section 13, Township 20, Range	#12, 660 - 24 Street NE
	10, W6M, KDYD, Strata Plan KAS1851	,
	20/11/20/19/20 20/10/20/20/20/20/20/20/20/20/20/20/20/20/20	

3. That "District of Salmon Arm Land Use Contract Bylaw No. 11, 1977", registered in the Kamloops Land Title Office under document number M66216 against title to the lands in the table below and further shown on Schedule 'C', is terminated:

PID	Legal Description	Civic Address
004-555-619	Lot A, Section 5, Township 21, Range 9,	5590 Canoe Beach Drive NE
	W6M, KDYD, Plan 28434	
009-149-856	Lot A, Section 5, Township 21, Range 9,	5560 Canoe Beach Drive NE
	W6M, KDYD, Plan 13942, Except Plan	
	28434	

4. The Mayor and Corporate Office are hereby authorized to execute any documents necessary to terminate, release and discharge the Land Use Contracts above mentioned.

5. SEVERABILITY

132

If any part, section, sub-section, clause of this bylaw for any reason is held to be invalid by the decisions of a Court of competent jurisdiction, the invalid portion shall be severed and the decisions that it is invalid shall not affect the validity of the remaining portions of this bylaw.

6. ENACTMENT

Any enactment referred to herein is a reference to an enactment of British Columbia and regulations thereto as amended, revised, consolidated or replaced from time to time.

7. EFFECTIVE DATE

This bylaw shall come into full force and effective one year and one day from the date of adoption.

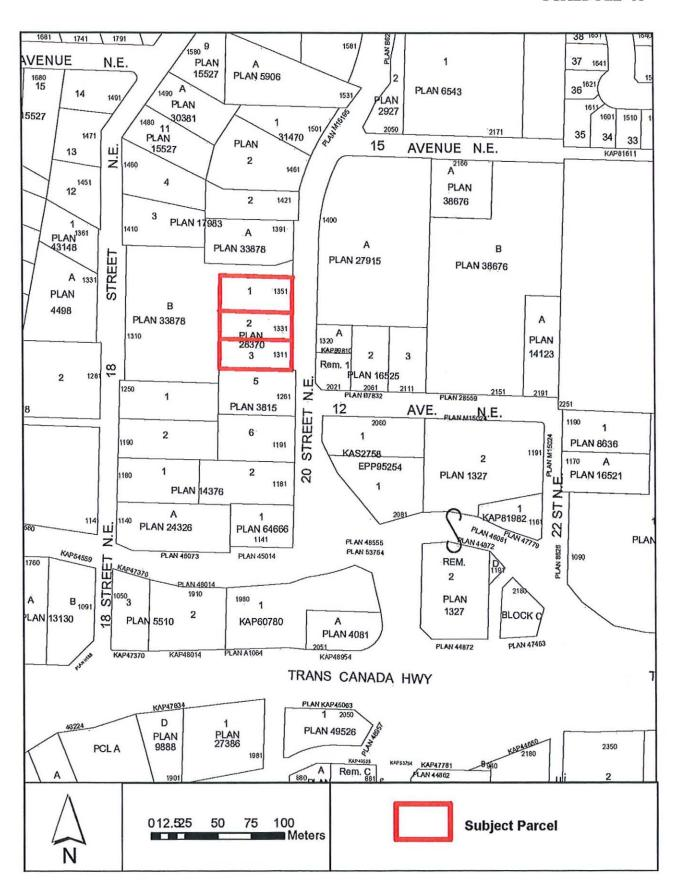
8. CITATION

This bylaw may be cited as "City of Salmon Arm Land Use Contract Termination Bylaw No. 4400"

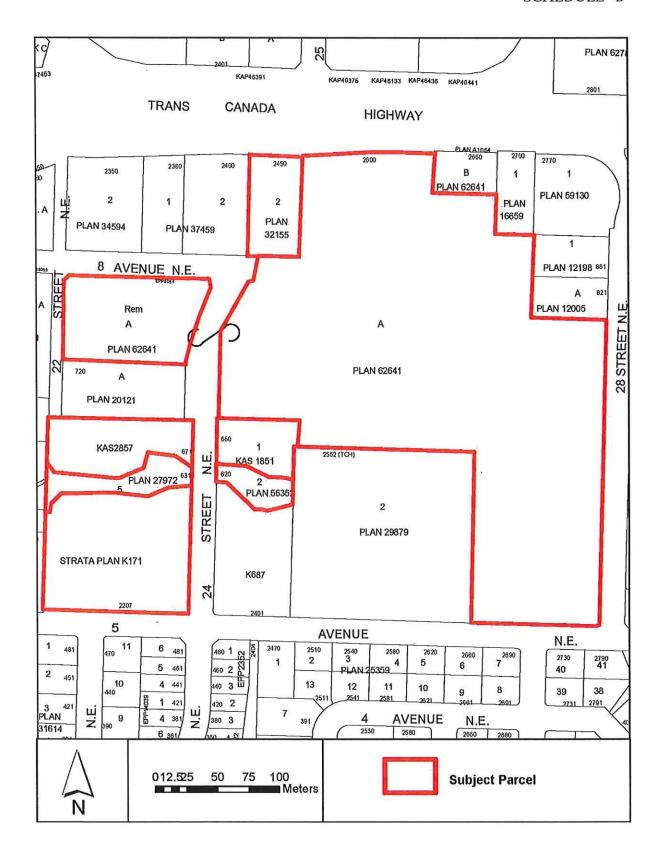
READ A FIRST TIME THIS	DAYOF	2020
READ A SECOND TIME THIS	DAYOF	2020
READ A THIRD TIME THIS	DAYOF	2020
ADOPTED BY COUNCIL THIS	DAYOF	2020

MAYOR

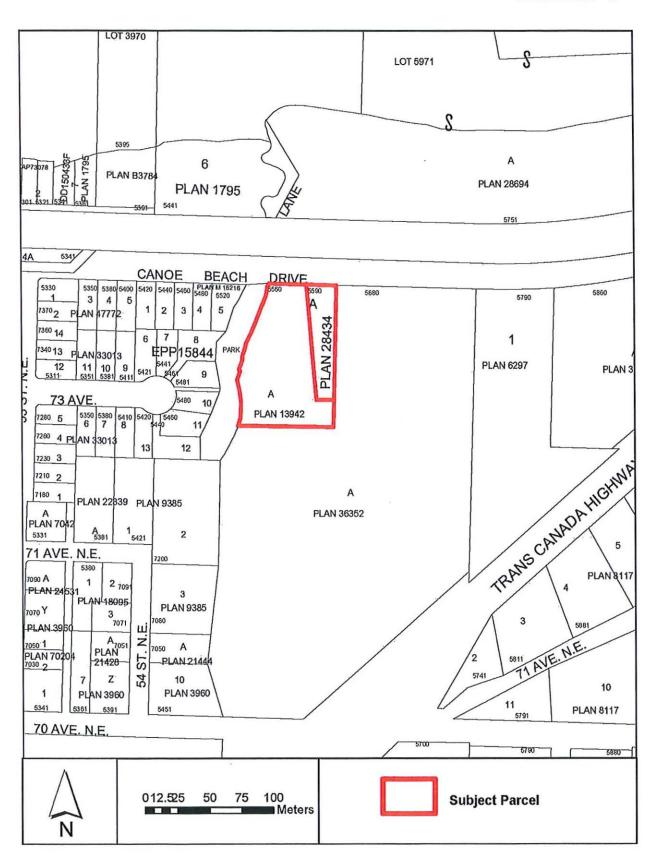
SCHEDULE "A"



SCHEDULE "B"



SCHEDULE "C"



THIS PAGE INTENTIONALLY LEFT BLANK

Item 10.2

CITY OF SALMON ARM

Date: July 13, 2020

Moved: Councillor

Seconded: Councillor

THAT: the bylaw entitled City of Salmon 2020 Tax Sale Deferral Bylaw No. 4402 be read a first, second and third time.

Vote Record

- □ Carried Unanimously
- □ Carried
- □ Defeated
- Defeated Unanimously Opposed:
 - Harrison
 - Cannon
 - □ Eliason
 - □ Flynn
 - □ Lavery
 - □ Lindgren
 - □ Wallace Richmond

SALMONARM

Date:

July 2, 2020

To: From: Mayor Harrison and Members of Council Tracy Tulak, Acting Chief Financial Officer

Subject:

2020 Tax Sale Deferral Bylaw

Recommendation:

THAT: Bylaw No. 4402 cited as the "City of Salmon Arm Defer Tax Sale for the year 2020 Bylaw No. 4402" be given three readings.

Background:

On May 15, 2020, the Minister of Public Safety and Solicitor General issued a Local Government Finance (COVID-19) Order. The order ensures that certain financial measures be authorized so that local governments have operating funds during the emergency and the impacts of the emergency are lessened by varying, extending, or deferring requirements.

From the Ministry Order, Division 4 – Annual Tax Sales 15 provides Council the option to defer the sale to September 27, 2021.

Parts of the order include:

- 15 (1) A council of a municipality may, by bylaw adopted on or before August 31, 2020, defer the annual tax sale for 2020, provided for under Division 7.
- (2)(i)The annual tax sale for 2020 has been deferred to September 27, 2021.

Tax Sale

Properties with a delinquent balance for three years are sold at a tax sale. The tax sale is held annually, according to the Province of British Columbia's Local Government Act. In 2020, the delinquent taxes represent taxes and utility charges owed from 2018.

The annual tax sale takes place at 10:00 am on the last Monday in September in the Council Chambers. Properties which may be included in the annual tax sale are listed in the local newspaper the week preceding the tax sale. If the delinquent taxes are paid before 10:00 am on the tax sale day, they will be removed from the list of properties.

The City has not had a tax sale in the nineteen (19) years that the undersigned has been employed with the City. Staff remain diligent in contacting those property owners that currently owe delinquent taxes, with payment options, and open lines of communication. As of June 30, 2020, there are less properties on the delinquent tax owing list, than in 2019.

Page 2

Communication

Written notice must be sent within two weeks of the bylaw's adoption to the property owner of a property that is subject to the deferred annual tax sale advising the owner that:

(i) The annual tax sale for 2020 has been deferred to September 27, 2021,

(ii) Any taxes that are delinquent will remain delinquent for 2021, with applicable interest charges, and

(iii)Unless the delinquent taxes are paid before the start of the tax sale on September 27, 2021, the property will be subject to tax sale on September 27, 2021.

Conclusion

Staff recommend the 2020 Tax Sale be deferred to September 27, 2021. Staff will continue to be diligent in contacting property owners with delinquent taxes and encourage payment.

Respectfully Submitted,

Tracy Tulak, CPA, CMA

CITY OF SALMON ARM

BYLAW NO. 4402

A bylaw to Defer Tax Sale for the year 2020

WHEREAS in accordance with Division 4 of Local Government Finance (Covid-19) Ministerial Order No. M159 Council may, by bylaw adopted on or before August 31, 2020 defer the annual tax sale for 2020 until September 27, 2021, with the effect that the annual tax sale would be on that date in respect of the upset price described in section 649 of that Local Government Act;

NOW THEREFORE the Council of the City of Salmon Arm, in the Province of British Columbia, in an open meeting assembled, hereby enacts as follows:

1. DEFINITIONS

"arrears taxes" means outstanding property taxes plus applicable penalties and interest that are unpaid on December 31 in the year they were imposed.

"delinquent taxes" means taxes in arrears remaining unpaid on December 31, in the year following the year in which they became taxes in arrears.

2. TAX SALE 2020

- a) The annual tax sale for 2020 is deferred to September 27, 2021.
- b) All delinquent taxes on properties within the City of Salmon Arm at September 28, 2020 will remain as delinquent taxes for 2021 with applicable interest charges.

3. CITATION

This bylaw may be cited for all purposes as "City of Salmon Arm 2020 Tax Sale Deferral Bylaw No. 4402".

READ A FIRST TIME THIS	DAY OF	2020
READ A SECOND TIME THIS	DAY OF	2020
READ A THIRD TIME THIS	DAY OF	2020
ADOPTED BY COUNCIL THIS	DAY OF	2020

MAYOR
CORPORATE OFFICER

Item 10.3

CITY OF SALMON ARM

Date: July 13, 2020

Moved: Councillor

Seconded: Councillor

THAT: the bylaw entitled City of Salmon Arm Zoning Amendment Bylaw No. 4398 be read a first and second time.

[ZON-1177; Wood Creek Construction Ltd./Zimmerman, V; 1181 17 Avenue SE; R1 to R-8]

۷c	ote Record	
a	Carried Unanim	ously
	Carried	
	Defeated	
	Defeated Unani	mously
	Opposed:	•

- □ Eliason
 □ Flynn
 □ Lavery
 □ Lindgren
- □ Wallace Richmond

Harrison Cannon

SALMONARM

To:

His Worship Mayor Harrison and Members of Council

Date:

June 19, 2020

Subject:

Zoning Bylaw Amendment Application No. 1177

Legal:

Lot 34, Section 12, Township 20, Range 10, W6M, KDYD, Plan

EPP83069

Civic:

1181 - 17 Avenue SE

Owner/Applicant:

Wood Creek Construction Ltd. / V. Zimmerman

MOTION FOR CONSIDERATION

THAT:

a bylaw be prepared for Council's consideration, adoption of which would amend Zoning Bylaw No. 2303 by rezoning Lot 34, Section 12, Township 20, Range 10, W6M, KDYD, Plan EPP83069 from R-1 (Single Family Residential Zone) to R-8 (Residential Suite Zone)

Suite Zone).

STAFF RECOMMENDATION

THAT:

The Motion for Consideration be adopted.

PROPOSAL

The subject parcel is located at 1181 – 17 Avenue SE, in the new Byersview Subdivision (Appendix 1 & 2). The proposal is to rezone the parcel from R-1 (Single Family Residential) to R-8 (Residential Suite) to permit a secondary suite within a new single family dwelling.

BACKGROUND

The subject parcel is designated Low Density Residential in the City's Official Community Plan (OCP) and zoned R-1 (Single Family Residential) in the Zoning Bylaw (Appendix 3 & 4). The neighbourhood is largely comprised of R-1 zoned parcels containing single family dwellings. There are two other lots in the subdivision that have been rezoned to R-8 to permit a secondary suite in a new house, one in 2017 and one in late 2019. There are still many larger rural properties zoned A-2 to the south and east of Byersview. Recently in 2019, a large A-2 zoned parcel to the east was rezoned to R-8 in preparation for a future subdivision.

The subject parcel is a corner lot with an area of approximately 0.104 hectares (.25 acres). The parcel fronts 17 Avenue SE and although the east parcel line is adjacent to 12 Street SE, 12 Street is a closed road and considered a proposed greenway in the OCP. Thus, this parcel line is treated as an interior side parcel line and not an exterior parcel line. The size and width of the subject property can meet the conditions as specified within the proposed R-8 Zone.

The applicant wishes to construct a new house with a secondary suite on the lower level. Site photos and building plans have been submitted, see Appendices 5 & 6. The lower level floor plan indicates the proposed suite to be 83.6 m² (900 ft²) and the site plan shows a double car garage and driveway. Thus, the size of the suite is within the maximum 90 m² (968.8 ft²); and, the provision to provide an additional off-street parking stall for the suite can be fulfilled.

Secondary Suites

Policy 8.3.25 of the OCP provides for the consideration of secondary suites in all residential designated areas subject to compliance with the Zoning Bylaw and the BC Building Code.

COMMENTS

Engineering Department

No concerns.

Building Department

BC Building Code will apply. No concerns with proposed zoning.

Fire Department

No concerns.

Planning Department

The proposed R-8 zoning of the subject parcel is consistent with the OCP; and, the plans provided indicate that the requirements specified in the R-8 Zone can be achieved, including the provision of onsite parking. Therefore, this application is supported by staff. Development of a single family dwelling with an associated secondary suite requires a building permit and is subject to meeting Zoning Bylaw and BC Building Code regulations.

Prepared by: Denise Ackerman Planner, Development Services

Reviewed by: Kevin Pearson, MCIP, RPP Director of Development Services




 \bigwedge_{N}

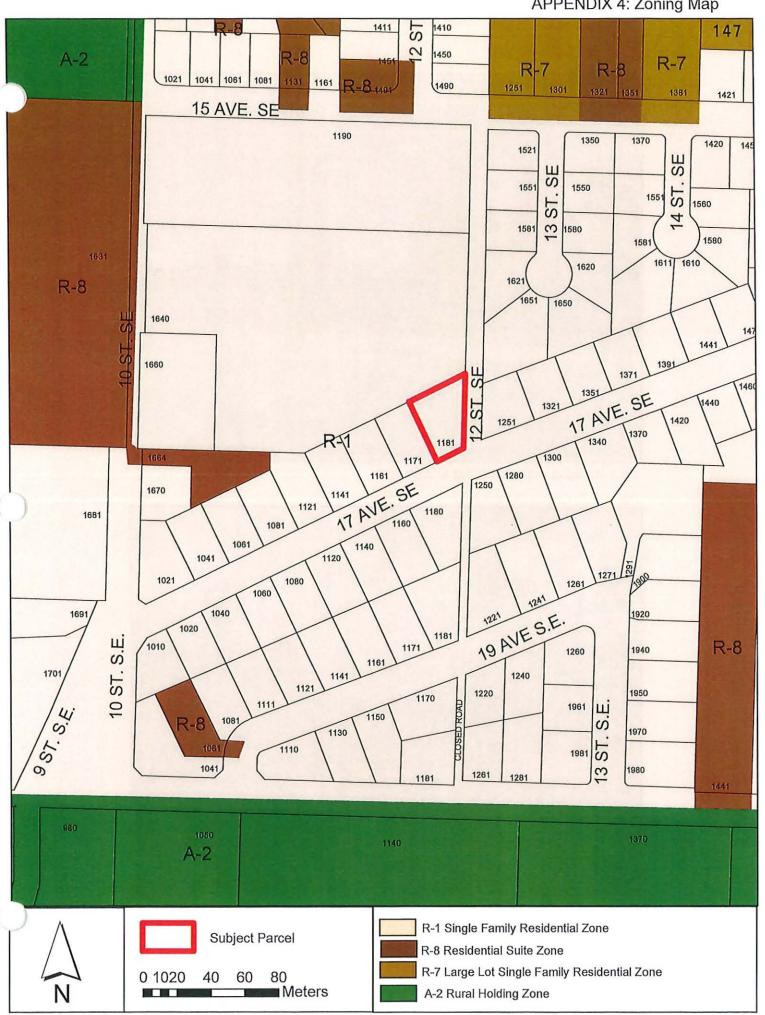
012.525 50 75 100 Meters




Subject Parcel



APPENDIX 4: Zoning Map





View of subject property looking southeast



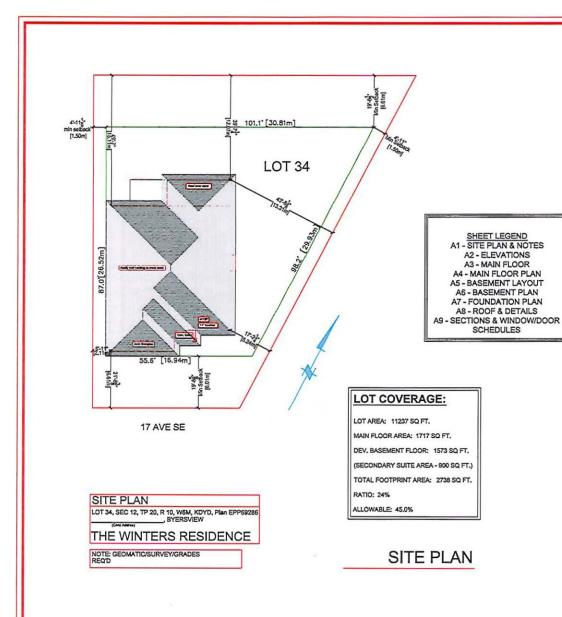
View of subject property looking southwest



View of subject property looking southeast



View of subject property



GENERAL NOTES

- ALL CONSTRUCTION MATERIALS & WORKMANSHIP TO BE IN ACCORDANCE WITH THE CURRENT EDITION OF THE B.C. BUILDING CODE PLUMBING CODE, ELECTRICAL CODE, AND ALL OTHER CODES, ZONING, AND BYLAWS THAT MAY APPLY.
- THE CONTRACTOR AND ALL SUB-TRADES ARE RESPONSIBLE FOR
 THE REVIEW OF ALL DRAWINGS AND SITE CONDITIONS PRIOR TO
 COMMENCING WORK OR ORDERING ANY MATERIAL, AND SHALL
 REPORT AND DISCREPANCIES THAT AFFECT DESIGN TO WOOD
 CREEK IMMEDIATELY
- ALL FRAMING MATERIAL TO BE S.P.F. #2 OR BETTER WITH THE EXCEPTION OF WALL STUDS
- CONCRETE FOOTINGS AND WALLS TO BE A MINIMUM 28MPA @28 DAYS. FLOOR SLABS AND SIDEWALKS TO BE MINIMUM 32MPA @ 28 DAYS.
- ALL CONCRETE FOOTINGS TO BE PLACED ON ORIGINAL UNDISTURBED GROUND, FREE OF ALL ORGANIC, FROZEN OR FROSTY MATERIAL.
- DAMP PROOF FOUNDATION WALLS BELOW GRADE WITH 2 COATS OF BITUMINOUS MATERIAL.
- 6 MIL, ULTRAVIOLET RESISTANT POLY VAPOUR BARRIER ON A.) 4" OF GRANULAR COMPACTABLE FILL UNDER EXTERIOR OR GARAGE SLABS. OR B.) 4" OF 3" DRIN ROCK OR OTHER MATERIAL SUITABLE FOR MOVEMENT OF RADON GAS UNDER INTERIOR SLABS.
- ALL FOUNDATION DRAINS TO BE 4" PERFORATED P.V.C. WITH FILTER CLOTH AND MINIMUM 6" DRAIN ROCK, DRAINED TO MUNICIPAL SERVICES ACCORDING TO LOCAL STANDARDS.
- 9. GRADE TO BE SLOPED AWAY FROM BUILDING AT ALL LOCATIONS ADJACENT
- ALL TRUSSES I-JOISTS, BEAMS OR OTHER STRUCTURAL MEMBERS NOT COVERED IN B.C. BUILDING CODE TO BE DESIGNED AND ENGINEERED BY TRUSS MANUFACTURER OR STRUCTURAL ENGINEER PRIOR TO ANY FABRICATION.
- CONTRACTOR TO VERIFY ALL PROPERTY AND FOUNDATION LINES WITH A LEGAL LAND SURVEYOR PRIOR TO PLACING FOOTINGS OR RUNNING SERVICES WITHIN BUILDING ENVELOPE.
- ALL ROOF SPACES TO BE VENTILATED WITH SOFFIT AND ROOF VENTS WITH A MINIMUM DISTRIBUTION AREA OF 1/200. A MINIMUM OF 25% OF VENTS TO BE LOCATED AT ROOF. MINIMUM 25% TO BE LOCATED AT SOFFIT.
- 13. DOOR FRAMES AT ENTRANCES AND EXTERIOR SPACES TO DWELLING UNITS SHALL BE SOLIDLY BLOCKED BETWEEN DOOR FRAME AND STUDS AT THE HEIGHT OF THE DEADBOLT TO RESIST SPREADING.
- ALL GLASS IN DOORS, SIDELITES OR WINDOWS WITHIN 12" OF FINISHED FLOOR TO BE CONSTRUCTED OF SAFETY GLASS.
- RAIN WATER LEADERS NOT SHOWN ON PLAN. CONTRACTOR TO DETERMINE EXACT LOCATION SUITABLE TO SITE AND MUNICIPAL DRAINAGE.
- 16. ELECTRICAL LOCATIONS TO BE DETERMINED BY ELECTRICAL CONTRACTOR WITH THE APPROVAL OF THE HOME OWNER OR GENERAL CONTRACTOR AND IN ACCORDANCE WITH CURRENT ELECTRICAL CODE.
- APPROVED SMOKE ALARMS TO BE INSTALLED WITH LOCATION APPROVED BY APPROPRIATE LOCAL MUNICIPALITY.
- 18. REFER TO LAOUTS AND SPECIFICATIONS FROM STRUCTURAL ENGINEER, FLOOR JOIST SUPPLIER, AND ROOF TRUSS MANUFACTURER FOR BEAM, POST, FOOTING LOCATIONS AND SIZES, ENSURE PROPER BEARING IS PROVIDED FOR ALL POINT LOADS. ANY STRUCTURAL SPECIFICATIONS SHOWN ON WOOD CREEK PLANS ARE ESTIMATES ONLY AND MAY NOT ACCURATELY REPRESENT LOADING AND SIZING, OR MAY NOT INCLUDE POINT LOADS OR STRUCTURAL MEMBERS DESIGNED BY OTHERS.

NOTE: ALL CONSTRUCTION SHALL CONCOMENT ON ALL APPLICABLE LOCAL CONCOMENT OF THE CONCO

_	-			
_	-			
_	-			
	100			
	4			
_				
_				
_	_			
_	_	_		
_	-	_		
	-			
	-			
_	_			
	_			
_	-			
_	-			
	-			
	-			
	-			
**	-	MINOWING		
_	804			
	ee/a			

	4	-1	4	L	
	٠,	š	Ž		
w	_	7	0.		
YV		D	7	CCI	<

-Bulding with Confidence

LOT 34, SEC 12, TP 20, R 10, WIM

WINTERS

SITE PLAN & GENEREAL NOTES

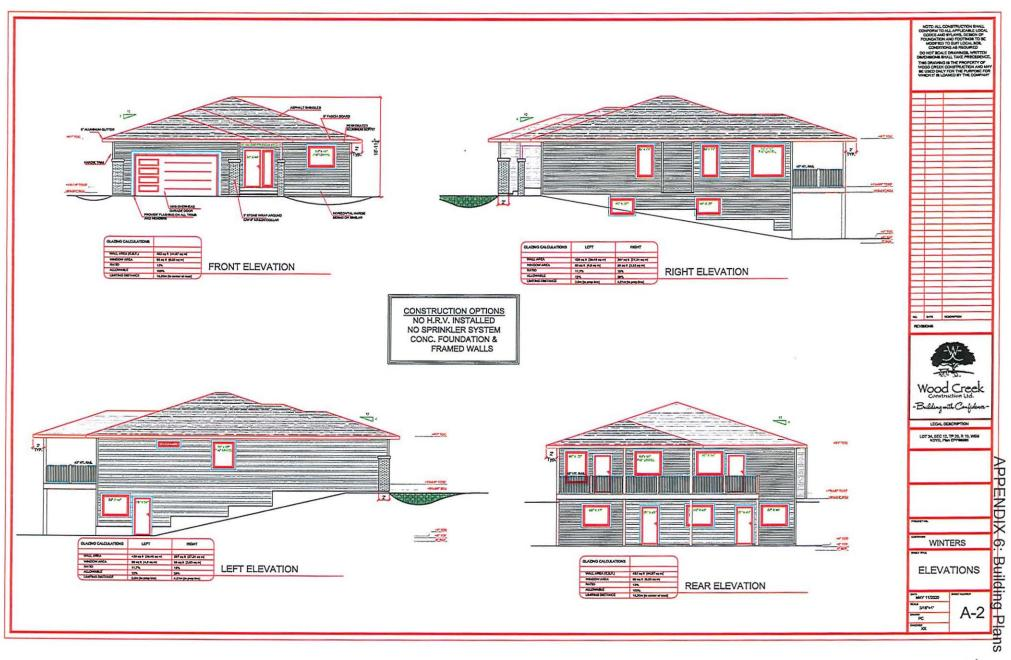
MAY 11/2020	ľ
3/32/+1"	1
PC	1
04040	1

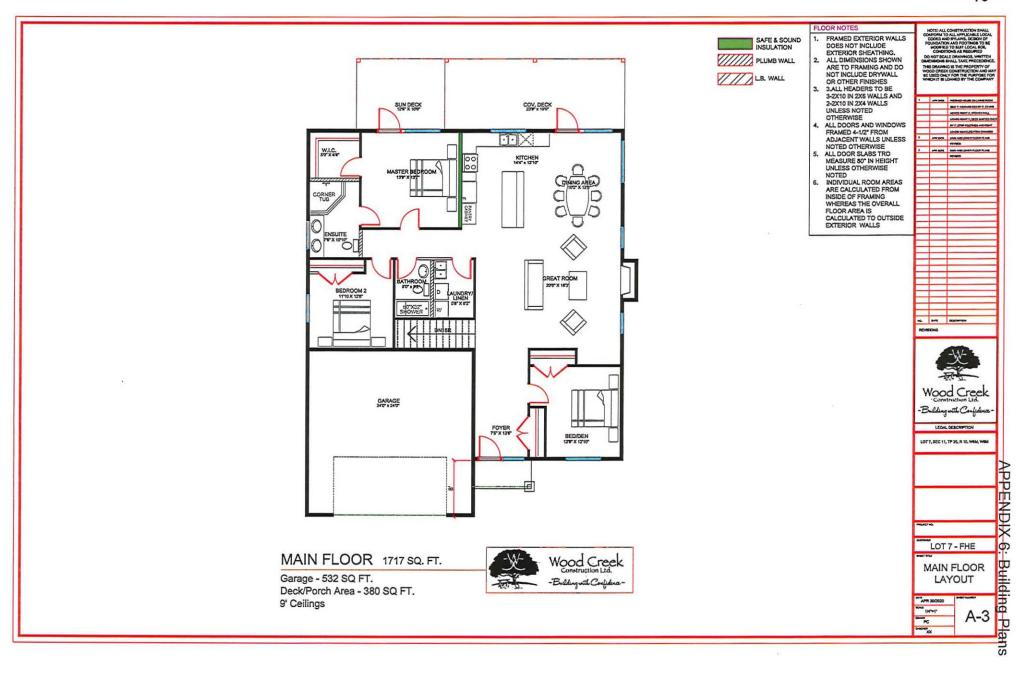
A-1

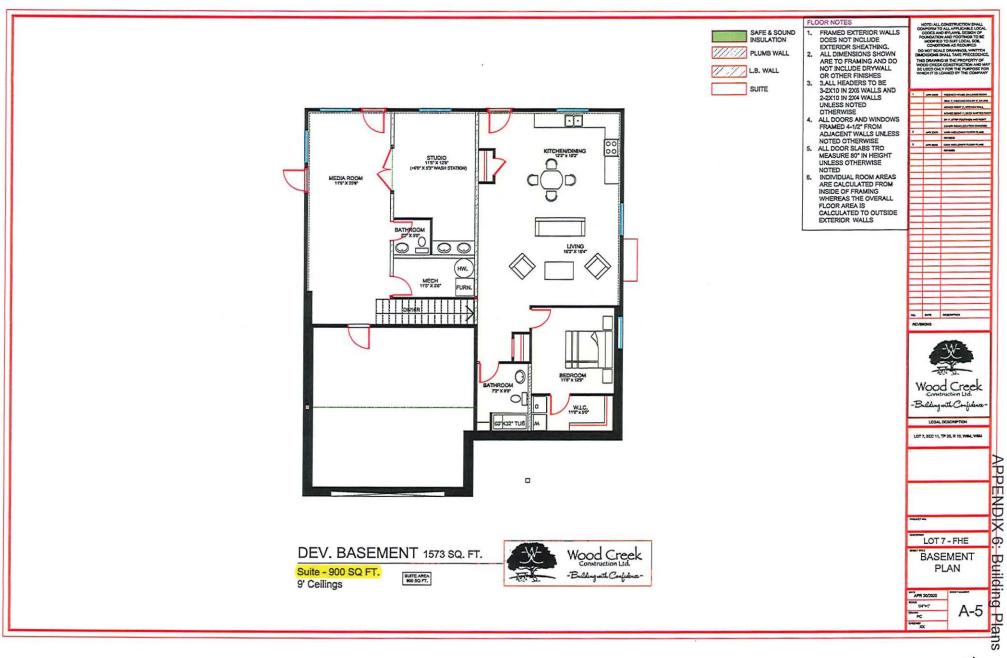
PPENDIX

0

Building P







CITY OF SALMON ARM

BYLAW NO. 4398

A bylaw to amend "District of Salmon Arm Zoning Bylaw No. 2303"

WHEREAS notice of a Public Hearing to be held by the Council of the City of Salmon Arm by electronic means as authorized by Ministerial Order M192, British Columbia, on , 2020 at the hour of 7:00 p.m. was published in the and , 2020 issues of the Salmon Arm Observer;

AND WHEREAS the said Public Hearing was duly held at the time and place above mentioned;

NOW THEREFORE the Council of the City of Salmon Arm in open meeting assembled enacts as follows:

1. "District of Salmon Arm Zoning Bylaw No. 2303" is hereby amended as follows:

Rezone Lot 34, Section 12, Township 20, Range 10, W6M, KDYD, Plan EPP83069 from R-1 (Single Family Residential Zone) to R-8 (Residential Suite Zone), attached as Schedule "A".

2. SEVERABILITY

If any part, section, sub-section, clause of this bylaw for any reason is held to be invalid by the decisions of a Court of competent jurisdiction, the invalid portion shall be severed and the decisions that it is invalid shall not affect the validity of the remaining portions of this bylaw.

3. ENACTMENT

Any enactment referred to herein is a reference to an enactment of British Columbia and regulations thereto as amended, revised, consolidated or replaced from time to time.

4. EFFECTIVE DATE

This bylaw shall come into full force and effect upon adoption of same.

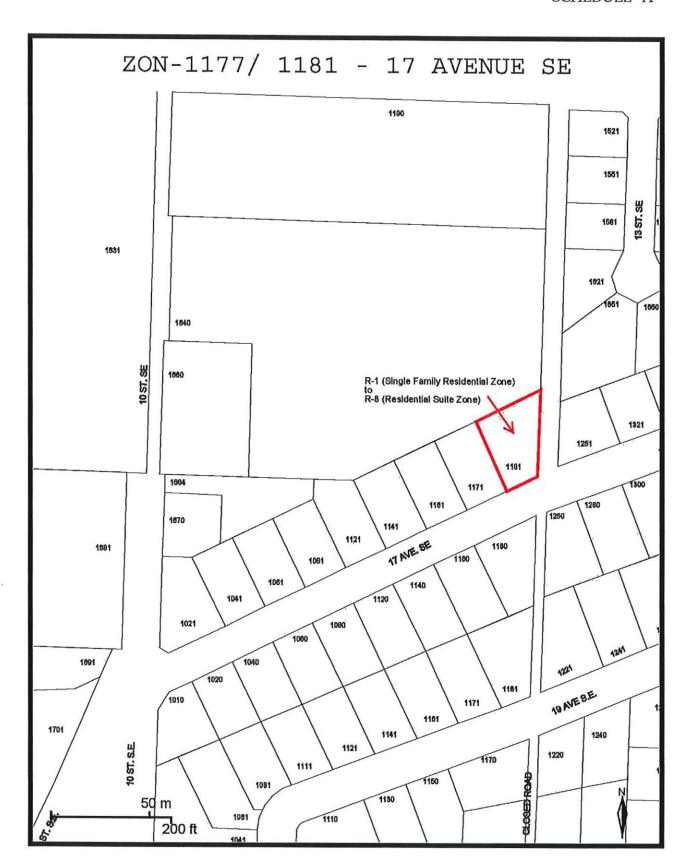
5. CITATION

This bylaw may be cited as "City of Salmon Arm Zoning Amendment Bylaw No. 4398"

READ A FIRST TIME THIS	DAYOF	2020
READ A SECOND TIME THIS	DAYOF	2020
READ A THIRD TIME THIS	DAYOF	2020
ADOPTED BY COUNCIL THIS	DAYOF	2020

MAYOR

CORPORATE OFFICER



INFORMATIONAL CORRESPONDENCE – JULY 13, 2020

1.	Building Department – Building Statistics – June 2020	N
2.	Building Department - Building Permits - Yearly Statistics	N
3.	A. Carson - email dated July 7, 2020 - Cemetery Marker	Α
4.	J. Reimer, Salmon Arm Mennonite Church – email dated June 25, 2020 – Request for	Α
	tent meetings in Blackburn Park	
5.	A. Morris, Salmon Arm Ecumenical KAIROS Committee - emails dated June 26 and 30,	Α
	2020 and attachments - Formal Invitation from CNANW	
6.	L. McCulloch – email dated July 8, 2020 – Marine Park	Α
7.	Interior Health Authority - News Release dated June 29, 2020 - Multi-phase upgrades	N
	to Arrow Lakes Hospital now complete	
8.	M. Tait, President, Union of British Columbia Municipalities - letter dated June 17,	N
	2020 – Gas Tax Agreement Community Works Fund Payment	
9.	B. Butterworth-Carr; Tr'injà shär njit dintlät, Assistant Deputy Minister and Director of	R
	Police Services, Policing Security Branch, Ministry of Public Safety and Solicitor	
	General – letter dated June 18, 2020 – Auxiliary Program	
10.	Union of British Columbia Municipalities – email dated July 2, 2020 – 2020 UBCM	R
	Convention Meeting Requests with Premier Horgan and Provincial Cabinet Ministers	
	and the Minister of Municipal Affairs and Housing	
11.	L. Jones, Executive Vice President and S. Howard, Senior Director of B.C. – letter dated	Α
	June 19, 2020 – Showing you support for small business recovery by promoting	
	#SmallBusinessEveryDay	
12.	J. X. Cote, Mayor, City of New Westminster – letter dated July 6, 2020 – Disaggregated	N
	COVID-19 Data Collection	

THIS PAGE INTENTIONALLY LEFT BLANK

Item 14.1

CITY OF SALMON ARM

Date: June 8, 2020

Presentation 4:00 p.m. (approximately)

NAME: Staff Sergeant West, Salmon Arm RCMP Detachment

TOPIC: Quarterly Policing Report April – June 2020

Vote Record

- □ Carried Unanimously
- □ Carried
- Defeated
- Defeated Unanimously Opposed:
 - □ Harrison
 - Cannon
 - □ Eliason
 - □ Flynn
 - Lavery
 - □ Lindgren
 - □ Wallace Richmond



Gendarmerie royale du Canada

Security Classification/Designation Classification/designation securitaire

NCO i/c Salmon Arm Detachment 1980 11th Ave NE, Salmon Arm, BC. V1E 2V5

Your File - Votre référence.

Our File - Notre référence

195-7

Date

July 7, 2020

Mayor and Council City of Salmon Arm

RE: Salmon Arm RCMP Detachment

Quarterly Policing Report - April 1 through June 30, 2020.

Dear Mayor and Council,

My report this quarter covers the time period from April 1 through June 30, 2020.

Detachment News

Our office like so many has been affected by the COVID 19 Pandemic. We have moved from a fully staffed administrative section to a fully staffed administrative section that has two shifts which is a testament to the Municipal staff as well as the Public Servants commitment to getting our important work done. They have all to work through these times and have ensured the smooth operation of our office.

Our office has a cross section of regular officers, CUPE Staff and PPSC staff. I appreciate our staff, City Human Resources, and CUPE groups' indulgence as the RCMP navigates the safe return to work for all staff.

On a positive note our plan for resumption of regular administrative office shifts has been approved and we are working to bring people back in over the next 2 weeks. We are still awaiting clearances to resume some public services like civil fingerprints.

Our local officers have also illustrated their commitment to the job they do every day during these tough times. They have all put safety first as they try to maintain social distancing in a job that does not lend itself well to doing that, From social distancing to arrests and the cleaning of cars, it has been a tough adjustment. Your police continue to respond to all calls on a priority basis.

Over this quarter the officers responded to 1987 calls for service. Of these calls 1455 calls for service were within the City of Salmon Arm. The calls for service represent 73% of our total file workload, and increased 2% to 3% over 2019 which was up substantially over 2018. So with our population increase we continue to be progressively busier year over year.



Officers continued to be busy in traffic law enforcement despite COVID and logged:

- Over 144 Documented traffic stops.
- Over 5 impaired drivers being removed from our roads.
- 8 Prohibited drivers were prosecuted.
- 15 reportable and injury collisions.

Investigative highlights this past quarter:

- Our investigative team arrested an individual in a break and enter with an arson stemming.
 from an incident in a local mobile home park.
- We coupled with Highway Patrol, Sicamous, our air section and the Police Dog Service to arrest a male in Canoe for possession of a stolen vehicle from Calgary who was driving dangerously on the Trans Canada.
- We arrested two males in Princeton on our Detachments information stemming from a home invasion robbery.
- Property crime is trending near last year's numbers
- Our mental health related calls are up 27 % over last year to 124 calls this quarter.
- Files involving alcohol and drugs are also up over 2019.
- We have responded to 2 files under the "Quarantine Act" in this quarter.
 - o If someone is a dual citizen and follows the rules they can be here.
 - If going to Alaska we call Immigration and Border Services and they can get taken into custody and or issued a \$1000 fine and prohibited entry for 5 years or more.

Looking forward:

We now have a date for Online Crime Reporting, August 26, 2020. If all goes well this will be our go live date. The program will allow the public to down load an app to report crimes with values less than \$5000 which have no witnesses or leads on suspects to pursue. It would include damages to property under \$5000, theft of bicycles under \$5000, theft under \$5000, theft from vehicles under \$5000 and lost property, just to name a few complaints suitable for on line crime reporting that may not require police attendance. People can even up load a picture of their stolen property or damage for our police records. If information comes to light later on that requires further investigation then the matter would go into the hands of an investigator.

I have attached statistics for the City jurisdiction and the rural area that we police. Unfortunately the statistics which I derive my graphs was unavailable.

Yours in Service,

Scott West, S/Sgt.

NCO i/c Salmon Arm RCMP Detachment

Canadä

RCMP GRC 2823 (2002-11) WPT



SALMON ARM RCMP MAYOR'S REPORT QUARTER 2, 2020

Salmon Arm Detachment

1980 11th Ave N.E. Salmon Arm, BC V1E 2V5

Telephone (250) 832-6044 Fax (250) 832-6842

July 6, 2020

City of Salmon Arm

500 2nd Ave N.E. Salmon Arm, BC V1E 4 N2

Dear Mayor Alan Harrison,

RE: Quarterly Crime Statistics - April / May / June

CRIME CATEGORIES	CITY	CITY	RURAL	RURAL
CHIME CATEGORIES	Q2 2019	Q2 2020	Q2 2019	Q2 2020
Homicide / Attempted Homicide	1	0	.0	. 0
Assaults	17	12	3	6
Sexual Offences	7	5	6:	2
Robbery	1	2	0	0
Auto Theft	11	14	6	6
Break and Enters	14	16	5	9
Theft From Motor Vehicle	34	31	3-	.6
Drug Investigations	12	30	1	3
Motor Vehicle Collisions	30	29	18	13
Motor Vehicle Collisions W Fatality	0	0	1	0
Impaired Driving - CC	11	6.	7	6
Impaired Driving - MVA (IRPs)	3	3	3	3
TOTAL PERSONS/VIOLENT CC	66	53	25	-30
TOTAL PROPERTY CC	215	214	55	60
TOTAL OTHER CC	85	119	11	15
TOTAL CRIMINAL CODE (CC)	366	386	91	105

TOTAL CALLS FOR SERVICE	1304	1446	373	520

COMMUNITY	CITY Q2 2019	CITY Q2 2020	RURAL Q2 2019	RURAL Q2 2020
Files with youth negative contacts	10	6	4.	1
Mental Health Related Calls	97	124	19	18
Files involving Alcohol / Drugs	176	224	42	58
Domestic Violence	35:	32	18	14

Should you have any questions or concerns, or should you wish to discuss these statistics, please do not hesitate to contact me at 250-832-6044.

Yours truly,

Scott West, S/Sgt., NCO I/C Salmon Arm RCMP Detachment Item 22.1

CITY OF SALMON ARM

Date: July 13, 2020

Moved: Councillor

Seconded: Councillor

THAT: Development Permit No. 427 be authorized for issuance for Lot B, Section 13, Township 20, Range 10, W6M, KDYD, Plan KAP70506 (1351 10 Avenue NE) in accordance with the elevations and site plan attached in Appendix 5 to the staff report dated June 29, 2020;

AND THAT: Development Permit No. 427 include the following variance to Zoning Bylaw No. 2303:

1. Section 10.9.3 – reduce the northwest interior side parcel line setback from 2.4 metres to 1.4 metres as shown in the site plan attached in Appendix 5 attached to the staff report dated June 29, 2020;

AND FURTHER THAT: Issuance of Development Permit No. 427 be withheld subject to the receipt of an Irrevocable Letter of Credit in the amount of 125% of a landscaper's estimate for completion of landscaping.

[Habitat for Humanity / GTA Architecture Ltd.; 1351 10 Avenue NE]

Vo	te Record	
а	Carried Unanim	ously
	Carried	-
	Defeated	
	Defeated Unanii	mously
	Opposed:	

- □ Eliason
 □ Flynn
 □ Lavery
 □ Lindgren
- □ Wallace Richmond

Harrison Cannon

CITY OF SALMONARM

To:

His Worship Mayor Harrison and Members of Council

Date:

June 29, 2020

Subject:

Development Permit Application No. DP-427 (Multi-Family Residential)

Lot B, Section 13, Township 20, Range 10, W6M, KDYD, Plan

KAP70506

Civic:

1351 10 Avenue NE

Owner/Applicant: Habitat for Humanity / GTA Architecture Ltd.

MOTION FOR CONSIDERATION

THAT: Development Permit No. 427 be authorized for issuance for Lot B, Section 13,

Township 20, Range 10, W6M, KDYD, Plan KAP70506 (1351 10 Avenue NE) in

accordance with the elevations and site plan attached in Appendix 5;

Development Permit No. 427 include the following variance to Zoning Bylaw No. AND THAT:

2303:

Section 10.9.3 – reduce the northwest interior side parcel line setback from 2.4 metres to 1.4 metres as shown in the site plan attached in Appendix 5;

AND FURTHER THAT: Issuance of Development Permit No. 427 be withheld subject to the receipt

of an Irrevocable Letter of Credit in the amount of 125% of a landscaper's

estimate for completion of landscaping.

STAFF RECOMMENDATION

That Council approve the proposed Development Permit drawings attached as Appendix 5, including the requested variance to the Zoning Bylaw.

PROPOSAL

The subject parcel is located at 1351 10 Avenue NE (Appendix 1 and 2), designated High Density Residential in the City's Official Community Plan (OCP), and zoned R-5 High Density Residential Zone in the Zoning Bylaw (Appendix 3 and 4).

This application is to permit a new 20-unit residential development in the form of a multi-family building as shown on the site plans and building elevations attached as Appendix 5. As multi family development is proposed, as specified by the OCP a Development Permit application to guide the form and character is required prior to development. A 3 m wide easement exists over the southern portion of the subject parcel. A variance has been requested related to the north-west interior parcel line setback.

BACKGROUND

The 1,652 square metre vacant parcel (site photos attached as Appendix 6) is within the City's downtown residential area, was zoned R-5 in 2007 (from P-3, under application ZON-855), and was also the subject of an approved Development Permit Application (DP-341) in 2007 with a design for a 5-storey (14.4 m) 24 unit multi family building (Appendix 7), which ultimately did not proceed. Previously the parcel was rezoned from R-5 to P-3 in 2002 to support a proposed assisted living building which also did not proceed. The current application is to permit the development of a unique 5-storey 20 unit multifamily residential building, as shown in the proposed Development Permit drawings.

There is a restrictive covenant registered on the title of the subject property in 2001 that limits the height of any building to four storeys above a basement. The proposed building is a four storey structure above a basement, however the building mass is generally less: 3 storeys above the basement with the fourth storey consisting of elevator and stairway extensions accessing the rooftop patio.

COMMENTS

Building Department

Subject to BC Building Code requirements, Part 3 building requires full professional review at time of development. No concern with variance.

Fire Department

No concerns.

Engineering Department

Engineering comments are attached as Appendix 8.

Design Review Panel

With committees inactive due to the COVID-19 pandemic, the application was not referred to the Design Review Panel (DRP) for review.

Planning Department

OCP Residential Development Permit Area Guidelines

The proposed development is subject to the guidelines of the "Residential Development Permit Area" as described in the OCP, suggesting characteristics under the topics of siting and building, landscape design, as well as access, circulation and parking area guidelines.

Siting and Building

The applicant is proposing a 20 unit development in the unique form of a 5 level building, set towards the north portion of the parcel. The building has a footprint of 1071 square metres in area on the 1,652 square metre parcel (65% parcel coverage), and a maximum height of 14.7 metres above grade. Both the roofline and, as described in the next section, the facades of the buildings are stepped, allowing for visual interest.

The building design is a contemporary style, featuring varied facades providing visual interest, incorporating high quality materials with proposed cladding including stucco, metal, and concrete siding. Multiple balconies and patios serve to further enhance the detailed facades. The building provides an articulated roofline, stepping back above the first storey pedestal / parkade, and then stepping back again after the fourth storey, aligned with the OCP guidelines. The fifth storey is a large roof-top patio, with two relatively minimal extensions for elevator and stair access.

The building features multiple large outdoor patio areas, including a large top level patio, and patios on either side of the building. This allows for relatively generous sightlines around the mass of the building.

Furthermore, an easement existing along the east parcel line was revealed subsequent to the design being submitted. The design will be slightly revised with the lower pedestal wall shifting approximately 55 cm to the west to avoid encroaching on the easement area, as indicated on the drawings of Appendix 5.

Staff note that the building is set into a significant slope and that retaining walls have been identified along the northwest and northeast parcel lines, as well as along a portion of the south east parcel line. Due to their position along the rear of the building along the base of the slope and underground relative to adjacent parcels, they will have limited impact.

Landscape Design

A site plan has been submitted with a range of plantings proposed around the building. A unique landscape wall is proposed on the building's east facing wall. The large outdoor patio areas are additionally proposed to incorporate several planters and a wide range of plantings.

Related to landscaping, the parcel is located on a designated "local road" and is subject to OCP 8.4.28 which requires the planting of a uniform alignment of street trees planted at 10 metre intervals along the public boulevard. Consistent with the streetscape which features a combination of boulevard trees and on-site plantings, the applicant has included boulevard trees, with maple trees proposed on the site plan. Bonding as included in the Motion for Consideration will be held to ensure the completion of landscaping including boulevard trees.

Access, Circulation and Parking Area

Vehicle access proposed is via a single access. 25 parking spaces have been provided as required, all are enclosed parking spots.

Zoning: Land Use, Height, and Setbacks

The proposed development meets the applicable land use requirement of the R-5 zoning regulations contributing to a mixture of residential housing types. The density of the 20 units proposed is supported within the R-5 zone (up to 21 units would be supported). The building is below the maximum permitted height and meets covenant restrictions. However, one variance has been requested for the setback along the northwest interior parcel line.

Staff note the setback variance requested is minimal: 2.4 m decreased to 1.4 m along the north-west interior parcel line. This has been requested to support the parkade and a walkway allowing access to the rear of the property. Staff note that the parkade is nearly entirely underground, and will have limited impact on the adjacent property at the north-west corner of the parcel. As such, staff feel this requested setback variance is reasonable.

CONCLUSION

The applicant is applying for a Development Permit to support a multi family residential development within the Residential Development Permit Area. The proposed building design substantially aligns with the Development Permit Area guidelines as described in the OCP. The setback variance is viewed as minimal and is supported by staff.

The applicant has been forthcoming, presenting their plans and design in local media and on site well in advance of the application. The building design is of high quality. Staff support the proposal including the setback variance as presented.

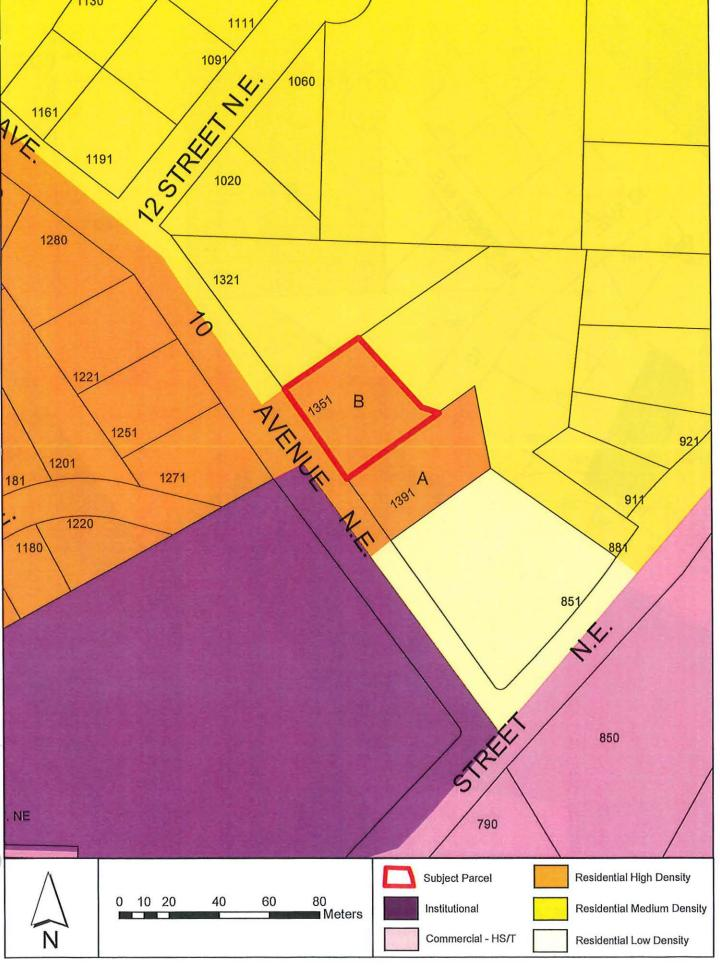
Prepared by: Chris Larson, MCP Planning and Development Officer

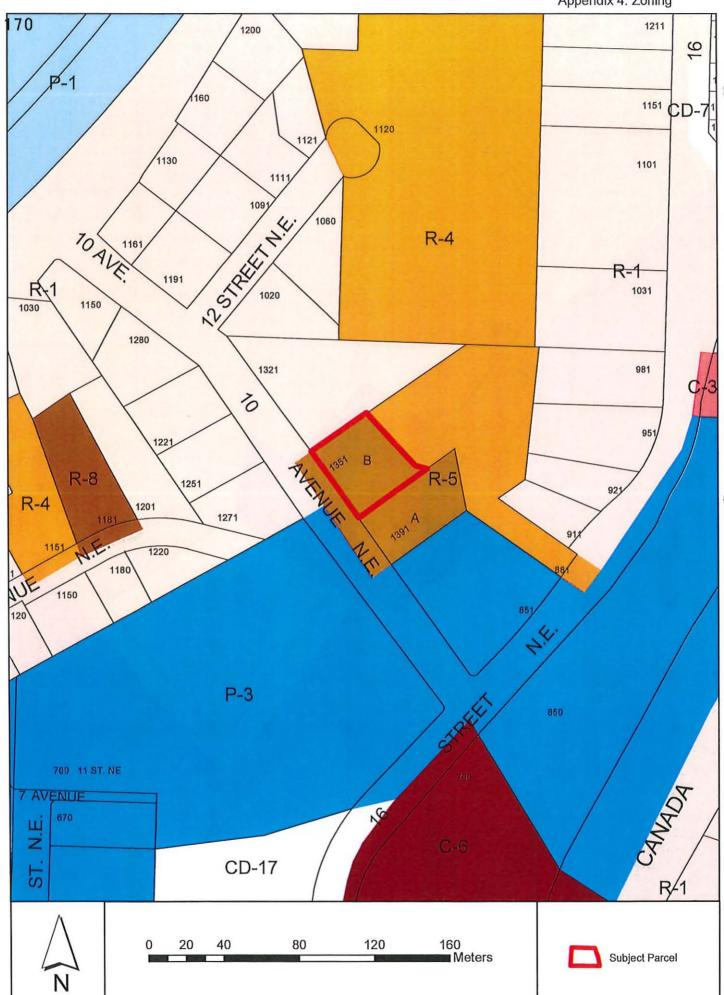
Director of Development Services

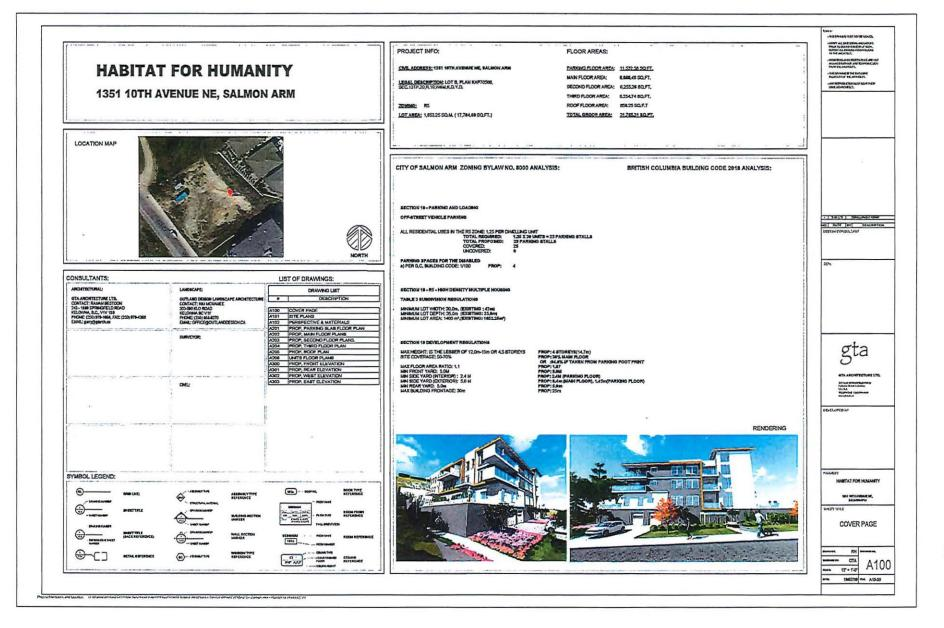
Reviewed by: Kevin Pearson, MCIP, RPP



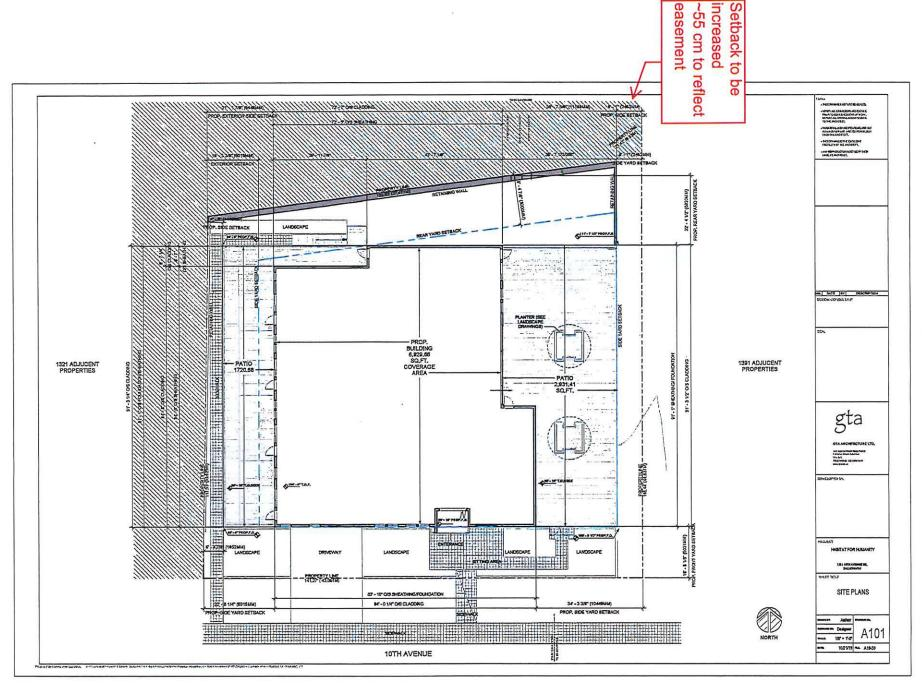




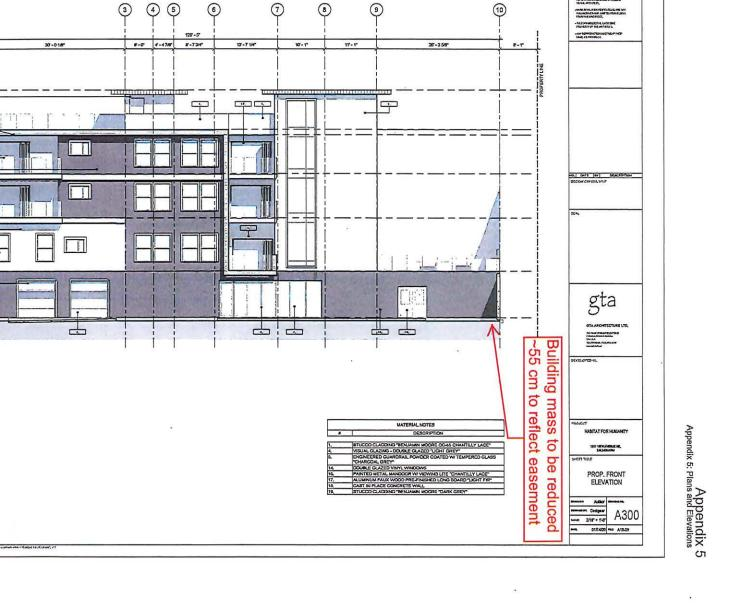












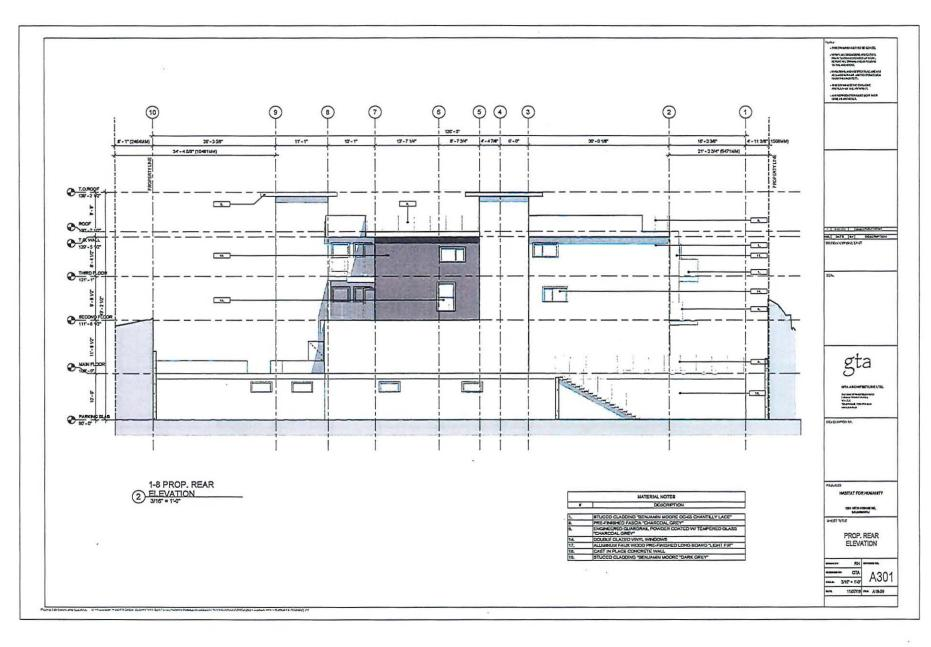
1

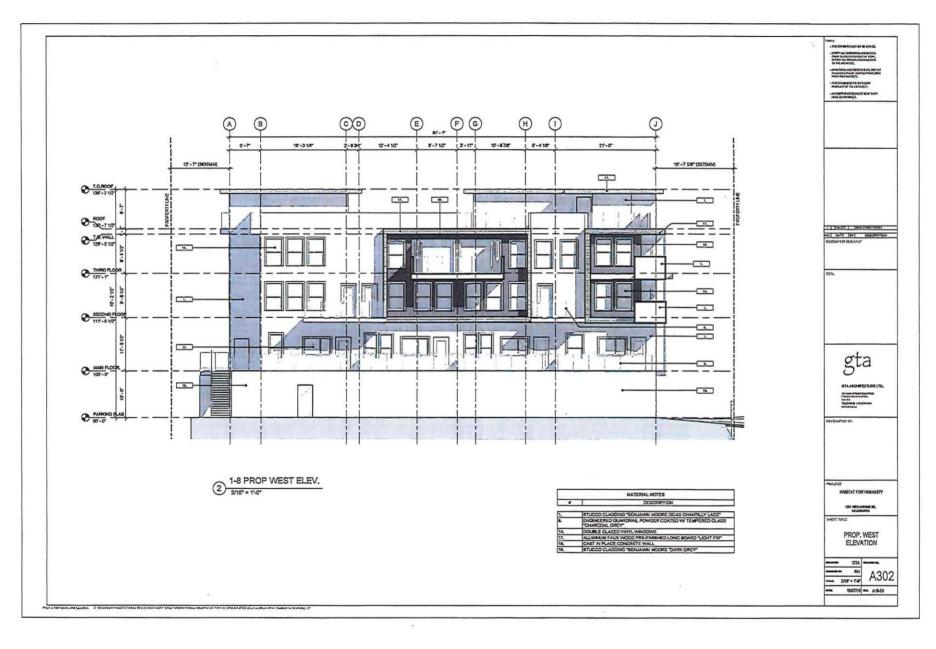
1-8 PROP. FRONT

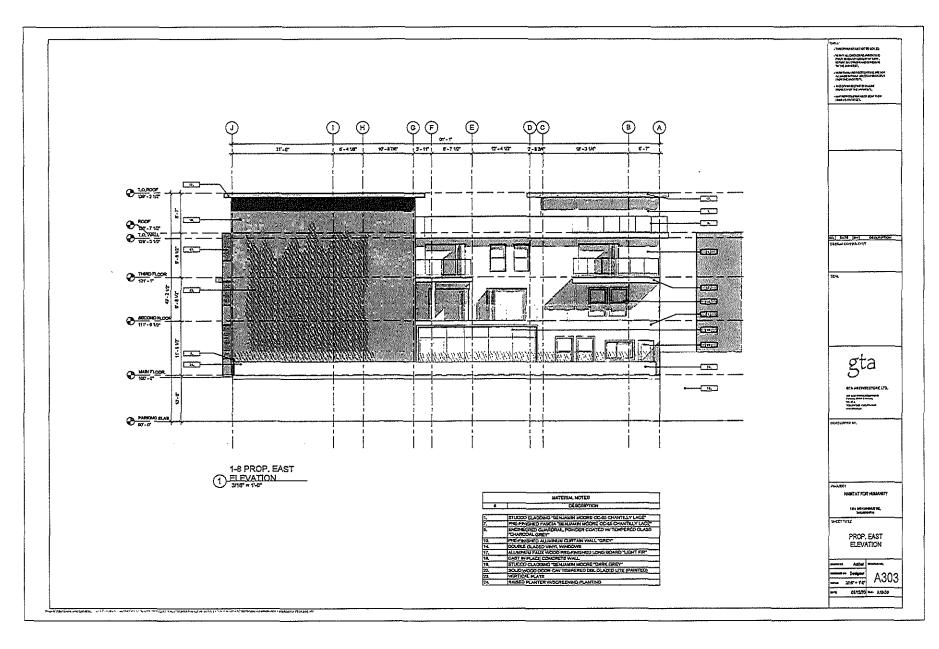
P TOWALL
120'-51/2"

PARKING SLAB

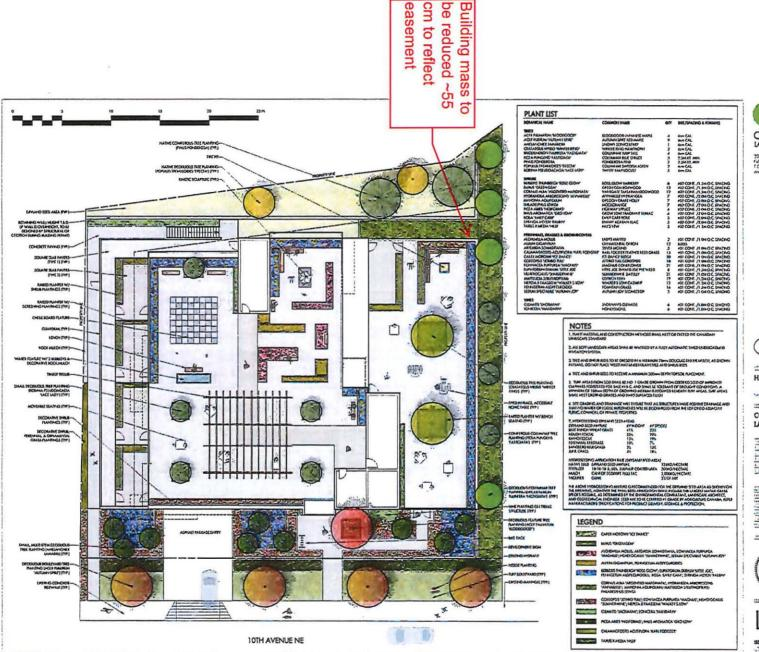
(2)











OUTLAND DESIGN LANDSCAPE ARCHITECTURE

103-350 FIO Feat Fulture: BC VIV 757 F (230) E68 9270

(

HABITAT FOR HUMANITY

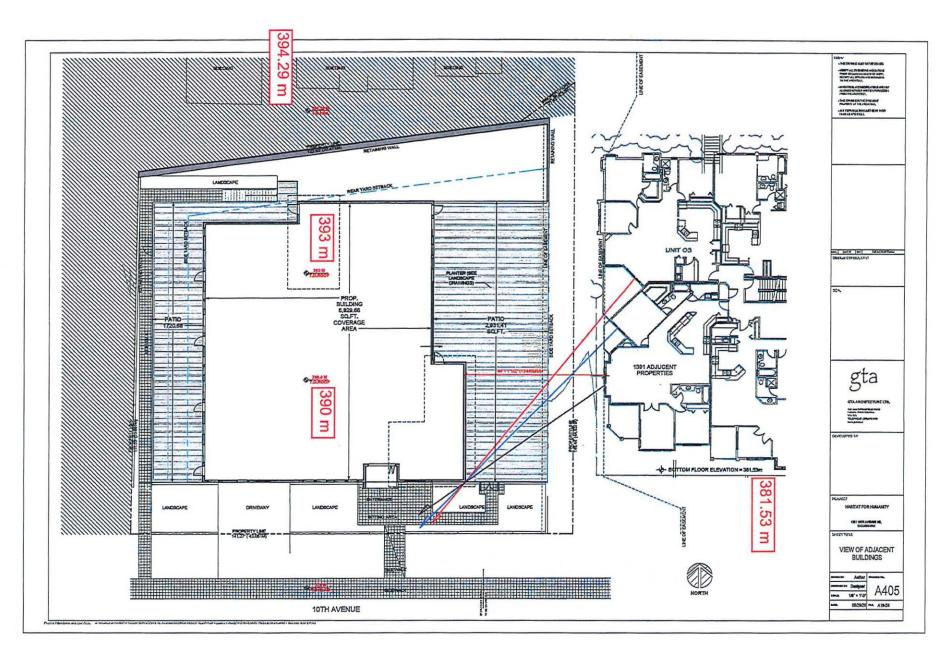
parades 10

CONCEPTUAL LANDSCAPE PLAN

a . tie. \$5	Henry	
dense.	fue	
9		



L 1/1







Chris Larson

From: Sent:

raman@gtarch.ca

To:

June-29-20 1:55 PM Chris Larson

Cc: Subject: 'Victoria Feil' Following up

Hi Chris,

It was really nice to speak with you over the phone,

Below are the high lights for the council that may be a support for our design...

- 1- We required 2.4 M of setbacks form the eastern side of the property line. But we provided 10.5m considering to not obstacle the eastern side view. The parking lot wall is under the ground and can not been seen from the neighbours buildings.
- 2- The HT of the building is lower than the HT of the hill behind the project. So we don't obstacle the view of the neighbour behind the building.
- 3- We provided vertical landscape for the eastern side neighbour.
- 4- The project is designed in a way to have a strong relationship between outside and inside of the building, this is by providing more landscapes-patios and also openings.

Please let me know if you have any questions,

Sincerely,

Raman Bestoon

Intern Architect (AIBC) & Project Manager



ARCHITECTURE


architecture, planning, interior design, building envelope consultation

1889 Springfield Rd, Suite 243 Kelowna, British Columbia. V1Y 5V5

tel: 250.979.1668 ext:209 fax: 250.979.4366

Confidentiality Notice — The information in this email, including any attached documents, is confidential and is intended solely for the named recipient(s). The information may be legally privileged and if you are not the intended recipient be advised that any use, disclosure, copying, forwarding or distribution of this email is strictly prohibited. If you have received this email in error, please notify the sender immediately and then delete this message including any attachments. Thank you

Attention: To do our part in containing the spread of COVID-19, we are encouraging all meetings to be conducted virtually. We will also continue to be accessible via email and telephone. We thank you for your patience and understanding.



View of vacant subject parcel looking north-east from 10 Avenue NE.



View of vacant subject parcel looking south-east from 10 Avenue NE.



SALMONARM

Memorandum from the Engineering and Public Works Department

TO:

Kevin Pearson, Director of Development Services

DATE:

June 23, 2020

PREPARED BY:

Matt Gienger, Engineering Assistant

APPLICANT:

GTA Architecture Ltd.

SUBJECT: LEGAL; DEVELOPMENT PERMIT AMENDMENT APPLICATION No. DP-427 Lot B Section 13 Township 20 Range 10 W6M KDYD Plan KAP 70506

CIVIC:

1351 10 Avenue NE

Further to your referral dated June 1, 2020, we provide the following servicing information. The following comments and servicing requirements are not conditions for Development Permit; however, these comments are provided as a courtesy in advance of any development proceeding to the next stages:

General:

- Full municipal services are required as noted herein. Owner / Developer to comply fully with the requirements of the Subdivision and Development Services Bylaw No 4163. Notwithstanding the comments contained in this referral, it is the applicant's responsibility to ensure these standards are met.
- 2. Comments provided below reflect the best available information. Detailed engineering data, or other information not available at this time, may change the contents of these comments.
- 3. Properties shall have all necessary public infrastructure installed to ensure properties can be serviced with underground electrical and telecommunication wiring upon development.
- Property under the control and jurisdiction of the municipality shall be reinstated to City satisfaction.
- 5. Owner / Developer will be responsible for all costs incurred by the City of Salmon Arm during construction and inspections. This amount may be required prior to construction. Contact City Engineering Department for further clarification.
- 6. Erosion and Sediment Control measures will be required prior to the commencement of construction. ESC plans to be approved by the City of Salmon Arm.
- 7. Any existing services (water, sewer, hydro, telus, gas, etc) traversing the proposed lot must be protected by easement and relocated outside of the proposed building envelope. Owner/Developer will be required to prove the location of these services. Owner / Developer is responsible for all associated costs.
- 8. At the time of building permit the applicant will be required to submit for City review and approval a detailed site servicing / lot grading plan for all on-site (private) work. This plan will show such items as parking lot design, underground utility locations, pipe sizes, pipe elevations, pipe grades, catchbasin(s), control/containment of surface water, contours (as required), lot/corner elevations, impact on adjacent properties, etc.

DEVELOPMENT PERMIT AMENDMENT APPLICATION NO. DP-427 June 5, 2020 Page 2

9. For the off-site improvements at the time of building permit the applicant will be required to submit for City review and approval detailed engineered plans for all off-site construction work. These plans must be prepared by a qualified engineer. As a condition of subdivision / building permit approval, the applicant will be required to deposit with the City funds equaling 125% of the estimated cost for all off-site construction work.

Roads / Access:

- 10 Avenue NE, on the subject properties southwest boundary, is designated as an Urban Local Road standard, with an ultimate 20.0m road dedication (10.0m on either side of road centerline). Available records indicate that no additional road dedication is required (to be confirmed by BCLS).
- 2. 10 Avenue NE is currently constructed to an Interim Urban Local Road standard. Upgrading to the current Urban Local Road standard is required, in accordance with Specification Drawing No. RD-2. Upgrading may include, but is not limited to, separated sidewalk, boulevard construction, street lighting, and hydro and telecommunications. As sidewalk upgrades are premature at this time, a 100% cash in lieu payment towards future upgrading will be accepted. Owner / Developer is responsible for all associated costs.
- Owner / Developer is responsible for ensuring all boulevards and driveways are graded at 2.0% towards the existing roadway.
- 4. Access to 10 Ave NE shall be designed by keeping to a minimum number. Only one (1) driveway access will be permitted, up to a maximum of 8.0m width for high density residential use. Existing letdown may be required to be relocated or altered. All unused driveways shall be removed. Owner / Developer responsible for all associated costs.

Water:

- The subject property fronts a Zone 1 watermain on 10 Avenue NE that transitions from 200mm to 150mm diameter. Upgrading the 150mm diameter section of water main is required. As this upgrade is premature at this time, a 100% cash in lieu payment towards future upgrading will be accepted. Owner / Developer is responsible for all associated costs.
- 2. The property is to be serviced by a single metered water service connection (as per Specification Drawing No. W-11), adequately sized to satisfy the proposed use. Water meter will be supplied by the City at the time of building permit, at the Owner / Developer's cost.
- 3. Records indicate that the property is serviced by a 150mm service from the 200mm diameter watermain on 10 Avenue NE. This service terminates in a Nelson Box approximately 4-5m from property line and approximately 2m northwest of hydrant (to be confirmed by Public Works). Extending this water service to the property line is required. Owner / Developer is responsible for all associated costs.
- 4. Records indicate that the property has a second water service, 100mm diameter from the private easement on the south eastern boundary of the property. This service is required to be decommissioned as only one service is permitted per property. Owner / Developer is responsible for all associated costs.

DEVELOPMENT PERMIT AMENDMENT APPLICATION NO. DP-427 June 5, 2020 Page 3

- 5. The subject property is in an area with sufficient fire flows and pressures according to the 2011 Water Study (OD&K 2012).
- 6. Fire protection requirements to be confirmed with the Building Department and Fire Department.
- 7. An existing fire hydrant on 10 Avenue NE is within 45m of all extents of the property's frontage and therefore complies with 90m hydrant spacing requirements for high density residential. No additional fire hydrants are required.

Sanitary:

- 1. The subject property fronts a 200mm diameter sanitary sewer on 10 Avenue NE, and a 200mm diameter private sanitary sewer within easement along the property's southeast and northeast boundary. No upgrades are anticipated subject to item 2.
- 2. The property is to be serviced by a single sanitary service connection from 10 Avenue NE adequately sized (minimum 100mm diameter) to satisfy the servicing requirements of the development. Owner / Developer's engineer may be required to prove that there is sufficient downstream capacity within the existing City Sanitary System to receive the proposed discharge from the development. Owner / Developer is responsible for all associated costs.

Drainage:

- The subject property fronts a 300mm diameter storm sewer and 1200mm diameter storm sewer on 10 Avenue NE, and a 250mm diameter private storm sewer within easement along the property's southeast and northeast boundary. No upgrades are anticipated subject to item 4.
- 2. An Integrated Stormwater Management Plan (ISMP) conforming to the requirements of the Subdivision and Development Servicing Bylaw No. 4163, Schedule B, Part 1, Section 7 shall be provided.
- 3. Where onsite disposal of stormwater is recommended by the ISMP, an "Alternative Stormwater System" shall be provided in accordance with Section 7.2.
- 4. Where discharge into the Municipal Stormwater Collection System is recommended by the ISMP, this shall be in accordance with Section 7.3. The property shall be serviced by a single storm service connection from 10 Avenue NE adequately sized (minimum 150mm) to satisfy the servicing requirements of the development. Owner / Developer's engineer may be required to prove that there is sufficient downstream capacity within the existing City Storm System to receive the proposed discharge from the development. All existing inadequate / unused services must be abandoned at the main. Owner / Developer is responsible for all associated costs.

DEVELOPMENT PERMIT AMENDMENT APPLICATION NO. DP-427

June 5, 2020 Page 4

Geotechnical:

1. A geotechnical report in accordance with the Engineering Departments Geotechnical Study Terms of Reference for: Category A (Building Foundation Design), Category C (Landslide Assessment), is required.

Easements:

1. A 3.0m wide private utilities easement exists on the property's southeastern boundary. No part of the building or any structure may encroach an easement or Right Of Way. Applicant to verify all terms set out in the easement document and, if any variation is required, an amendment to the easement document is required subject to approval of all parties named on the easement.

Variance request:

The applicant has requested to vary Zoning Bylaw 10.9.3 to decrease the west interior side parcel line setback. Engineering Staff have no concerns with this request.

Matt Glenger Engineering Assistant Jenn Wilson P.Eng., LEED ® AP

City Engineer

Mrs: Joyce, S. Ausell,
#6-881 16th Street N.E. Salmon Arm, BC VIE 3L5

July 6, 2020

House 6 881 16th Street NE Salmon Arm, BC. VIE 3L5

Chris Larson
Development Permit No. DP-427
City of Salmon Arm
2600 – 10 Avenue NE
Box 40
Salmon Arm, BC., V1E 4N2

Dear Mr. Larson:

I would like to draw your attention to two concerns that I have regarding the proposal submitted for Development Permit No. DP-427. The two issues concern 1. the construction of a retaining wall of the height indicated in the drawings, and 2. instability of the northeast corner, referred to as the side setback, where it looks as if there may be encroachment.

The construction of the retaining wall is of major concern. There was a stability problem with this property before the house was built. It took three attempts to stabilize the area before the geotechnical information was adequate for the building of a house. These papers are on file in the City Hall. I looked at them before I bought the property.

My property is entirely held in place by the large concrete blocks that are along the property line. Any disturbance to these puts the stability of my property, and therefore also the stability of my house, at risk. There is no easement on my property for use of the builder, likely because of the stability issues, and I will not surrender the assurance of stability offered by the three geotechnical surveys by granting access to my property.

My concern is that the construction of a retaining wall along the property line which is of a height that would be the necessary for the proposed development would require excavation into the properties along the edge of the property line at the top of the bank. Such excavation could reach as far back as the foundations of the houses. Even with easements, for those properties that have easements, the requirement could far exceed the width of the easements, and as I said above, there is no easement on my property, the one to the farthest north at the corner of the development.

Regarding the second point, the 'land' at the farthest northern corner of the development look like a rockslide. It looks as if disturbance on any of the bottom rocks would send the whole area sliding away, again disturbing my property.

I believe it is the City's responsibility to ensure the private properties adjacent to land under development are well protected. I would welcome an inspection visit by City Engineers so that you all know what I am talking about. I am enclosing some photos which were taken right after I purchased the property in March 2005.

Thank you for your kind attention,

Joyce E. Ansell



+ First viewing prior to buying.



First spring ('05) after purchase

THIS PAGE INTENTIONALLY LEFT BLANK

Item 23.1

CITY OF SALMON ARM

Date: July 13, 2020

NOTICE OF PUBLIC HEARING

Notice is hereby given that the Council of the City of Salmon Arm will hold a Public Hearing at the Salmon Arm Recreation Centre Auditorium, 2600 10 Avenue NE, Salmon Arm, British Columbia, on Monday, July 13, 2020 at 7:00 p.m.

Proposed Amendment to Official Community Plan Bylaw No. 4000:

Redesignate Lot 1, Block 3, Section 14, Township 20, Range 10, W6M, KDYD, Plan 392 Except Plan EPP88691 from CC (City Centre Commercial) to HR (High Density Residential).

Civic Address:

220 Okanagan Avenue SE

Location:

Southeast corner of 2 Street

SE and Okanagan Avenue SE intersection

Present Use:

Commercial building with

Upstairs Residential suites

Proposed Use:

High Density Residential

Owner/Applicant:

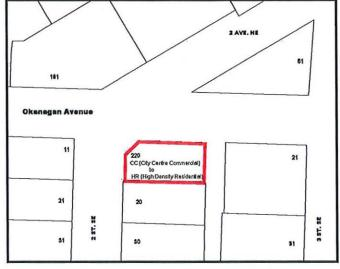
Edelweiss Properties Inc./ J.

Baer - Timberline Solutions

Reference:

4393

OCP4000-42/Bylaw No.



The staff reports for the proposals are available for viewing on the City of Salmon Arm website at www.salmonarm.ca June 30 - July 13, 2020 inclusive. Those who deem their interest affected by the proposed bylaws are urged to review the online file, contact the undersigned or phone the Development Services Department at 250.803.4010 to obtain the facts of the proposal prior to the hearing.

City Council encourages the continued use of the city's website to stay informed on current Development applications and Council Agendas.

Erin Jackson, Director of Corporate Services

Vote Record

- Carried Unanimously
- Carried
- Defeated
- Defeated Unanimously

Opposed:

- Harrison
- Cannon
- Eliason
- Flynn
- Lavery
- Lindgren
- Wallace Richmond

CITY OF SALMONARM

TO:

His Worship Mayor Harrison and Members of Council

DATE:

May 25, 2020

SUBJECT:

Official Community Plan Amendment Application No. OCP4000-42

Zoning Amendment Application No. 1175

Legal: Lot 1, Block 3, Section 14, Township 20, Range 10, W6M, KDYD, Plan 392,

Except Plan EPP88691

Civic: 220 Okanagan Avenue SE Owner: Edelweiss Properties Inc.

Applicant / Agent: Timberline Solutions / J. Baer

MOTION FOR CONSIDERATION

THAT:

A bylaw be prepared for Council's consideration, adoption of which would amend Official Community Plan Bylaw No. 4000 Land Use Designation of Lot 1, Block 3, Section 14, Township 20, Range 10, W6M, KDYD, Plan 392, Except Plan EPP88691 from CC (City Centre Commercial) to HR (High Density Residential);

AND THAT:

Pursuant to Section 475 of the Local Government Act, Council shall consider this Official Community Plan amendment after appropriate consultation with affected organizations and authorities;

AND THAT:

Pursuant to Section 476 of the Local Government Act, Council shall consider this Official Community Plan amendment after required consultation with School District No. 83;

AND THAT:

Pursuant to Section 477 (3) (a) of the Local Government Act, Second Reading of the Official Community Plan bylaw be withheld pending Council's consideration of the amendment in conjunction with:

- 1) The Financial Plans of the City of Salmon Arm; and
- 2) The Liquid Waste Management Plan of the City of Salmon Arm.

AND THAT:

A bylaw be prepared for Council's consideration, adoption of which would amend Zoning Bylaw No. 2303 by rezoning Lot 1, Block 3, Section 14, Township 20, Range 10, W6M, KDYD, Plan 392, Except Plan EPP88691 from C-2 (Town Centre Commercial Zone) to R-5 (High Density Residential Zone);

AND FURTHER THAT: Final Reading of the Zoning Amendment Bylaw be withheld subject to:

- Ministry of Transportation and Infrastructure approval;
- 2) Registration of a Section 219 Land Title Act restrictive covenant, restricting five residential dwelling units to rental units located on the subject property (220 Okanagan Avenue SE; and
- 3) Adoption of the associated Official Community Plan Amendment Bylaw.

STAFF RECOMMENDATION

The Motion for Consideration be adopted.

BACKGROUND

The civic address of the subject property is 220 Okanagan Avenue SE. The property is located at the corner of Okanagan Avenue SE and 2nd Street SE, near the Trans Canada Highway (Appendices 1 & 2). The owner and applicant wish to convert the lower floor of commercial space into 2 residential dwelling units. The applicant has submitted a site and a proposed lower floor plan (Appendix 3). Site photos are attached as Appendix 4. In 2018 a 2-storey building was constructed with 180 m² (1935 ft²) of commercial space on the lower floor and two residential units, approximately 75 – 85 m² (820 – 900 ft²) on the upper floor. Although the 3 upper floor dwelling units have been rented, the lower commercial space has been vacant since the building was constructed in 2018. Only upper or lower floor dwelling units, not both, are permitted in the C-2, Town Centre Commercial Zone. To convert the building to a residential building and eliminate commercial space on the lower floor, both an OCP and a zoning amendment are necessary. This application proposes to change the OCP designation from CC (Commercial City Centre) to HR (High Density Residential); and, a Zoning Amendment, to change the zoning from C-2. Town Centre Commercial Zone to R-5. High Density Residential Zone. OCP and zoning maps are attached as Appendices 4 & 5.

Land uses adjacent to the subject parcel include the following:

North: Okanagan Avenue SE, C-2, Town Centre Commercial South: Single family dwelling, C-2, Town Centre Commercial

Laneway & multi-family residential, R-5, High Density Residential

West: 2nd Street SE, C-2 Town Centre Commercial

Originally the subject property, along with the two adjacent properties to the south were designated as High Density Residential and zoned R-1, Single Family Residential. In 2012, OCP and Zoning Bylaw Amendments were adopted which changed the OCP designation and zoning to it's present state, Commercial City Centre and C-2 Town Centre Commercial Zone respectively. A Development Permit was approved for the existing 2-storey mixed use building for the subject property, subject to conditions in 2013 and the Development Permit was issued in 2018. There was no further development on the two adjacent properties to the south (20 & 30 - 2 Street SE) as the owner of the property changed their development plans.

OCP POLICIES

This application proposes to reverse the OCP designation on the subject property back to its original designation of High Density Residential. This property borders the boundary between City Centre Commercial and High Density Residential. OCP Policy 8.3.19 supports high density residential developments in areas with good access to the following:

- transportation routes, including transit, trails and sidewalks, and roads;
- recreation, parks and open space;
- community services, e.g., commercial uses, schools.

Section 475 & 476- Local Government Act

Pursuant to Section 475 and 476 of the Local Government Act (consultation during OCP development / amendments), the proposed OCP amendment was referred to the following external organizations:

> Adams Lake Indian Band: Neskonlith Indian Band:

Economic Development Society: School District No. 83:

No response to date No response to date No response to date No response to date

Section 477 - Local Government Act

Pursuant to Section 477 of the Local Government Act (adoption procedures for official community plan), after first reading, the OCP amendment bylaw must be considered in relation to the City's financial and waste management plans. In the opinion of staff, this proposed OCP amendment is largely consistent with both the City's financial and waste management plans.

COMMENTS

Engineering Department

No Engineering Department concerns.

Building Department

No concerns from a building point of view. Architect required if there are 5 or more dwelling units in the building. Building plans were submitted by Marc Lamerton Architect for the existing building.

Fire Department

No Fire Department concerns.

Planning Department

The location of the property is just south of the Trans-Canada Highway and borders the downtown commercial area to the north and the residential area to the south. The property is centrally located and provides good access to amenities in the downtown core in a neighbourhood which ranges from low density, single family homes to higher density multi-family residential developments.

A covenant prohibiting some commercial uses that were considered non-compatible in this transitional area between the Town Centre commercial area and the residential area was a condition to rezoning the parcel to C-2 in 2013. Because the property is located in this transitional area, changing the designation and rezoning the property back to residential is supported based on its location.

The maximum density permitted in the R-5 zone is 100 dwelling units or 40.5 dwelling units per acre. With a density bonus the maximum density increases to 130 dwelling units per hectare or 52.6 dwelling units per acre. With R-5 zoning, the maximum density on this property would be 4 dwelling units or 5 units with a density bonus. To qualify for a density bonus, a special amenity of rental units is proposed to be provided and secured in perpetuity by a Section 219 Land Title Act Covenant. The owner of the property is agreeable to the requirement for a covenant, see Appendix 7.

Unfortunately, the setbacks are significantly different between commercial and residential zoned properties. Under the current zoning, C-2 Town Centre Commercial, the maximum parcel or site coverage can be 100% of the parcel or site area and no setbacks. Under the proposed R-5, High Density Residential zoning, the maximum parcel coverage is 55% of the parcel area for all buildings,70% if there is underground parking which is not applicable in this situation. The specified setbacks for principal buildings in the R-5 zone are: 5.0 m for front, rear and exterior parcel lines; and, 2.4 m for interior parcel lines. The existing building does not meet any of the required R-5 setbacks, see attached survey attached as Appendix 8. Therefore, it should be noted that if the property is rezoned to R-5, the building will have the status of legal, non-conforming with respect to parcel coverage and setbacks and subject to Section 529, of the Local Government Act (Non-conforming structures: restrictions on maintenance, extension and alteration).

With respect to parking requirements, the existing 6 parking spaces will meet the parking requirements as specified in the Zoning Bylaw. In this scenario, fewer parking spaces are required with R-5 zoning as compared to C-2 zoning; 1.25 off-street parking spaces are required under R-5 zoning and under C-2 zoning the parking requirements are based on gross floor area and the commercial use. A parking

variance was not required with the original Development Permit for the building because the property was included in the Downtown Specified Parking Area (Bylaw No. 4007) and the parking requirements are further reduced from 1.25 parking spaces to 1 parking space per dwelling unit because the property is included in the Downtown Specified Parking Area. Therefore, the existing 6 parking spaces is sufficient for the proposed 5 dwelling units.

CONCLUSION

This OCP & zoning amendment application proposes to revert the subject property from commercial back to residential to facilitate the conversion of lower floor commercial space to 2 residential dwelling units. The primary reason for the proposal is because the owner has been unable to lease the commercial space.

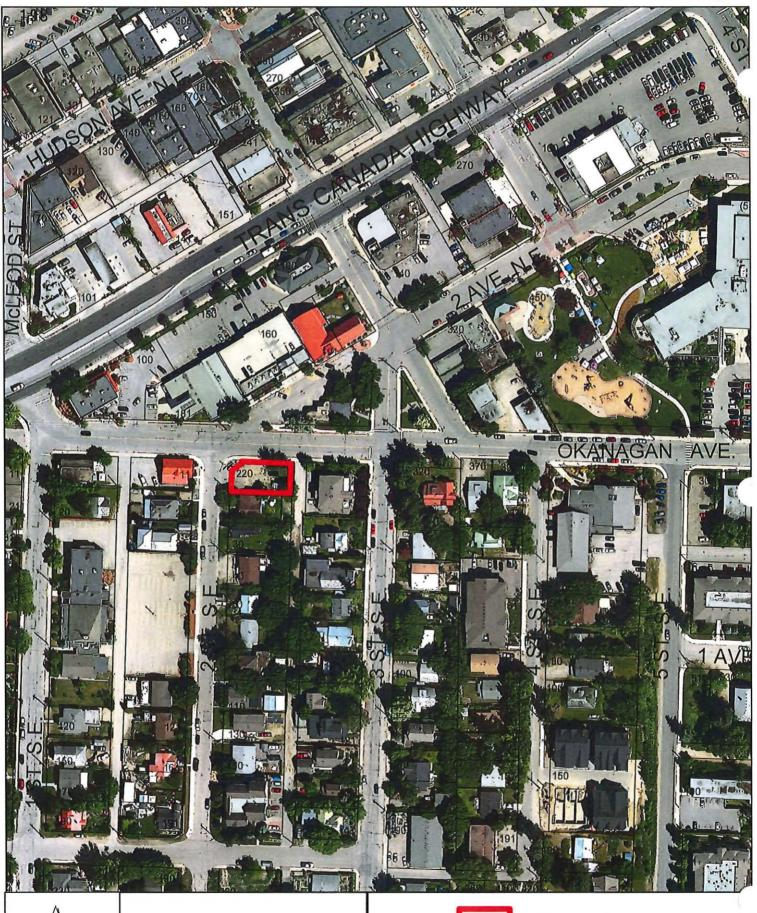
The property is located in a transitional area bordering the downtown commercial area to the north and the high density residential area to the south. The location of the property is supportive of this proposal. In addition, the density and parking provisions of the R-5 zone can be achieved. However, there are some implications with regards to parcel coverage and setbacks that will leave the property with a legal, non-conforming status should the OCP and zoning amendments be adopted:

Denise Ackerman

Planner, Development Services Department

Kevin Pearson, MCIP, RPP

Director of Development Services





0510 20 30 40 Meters

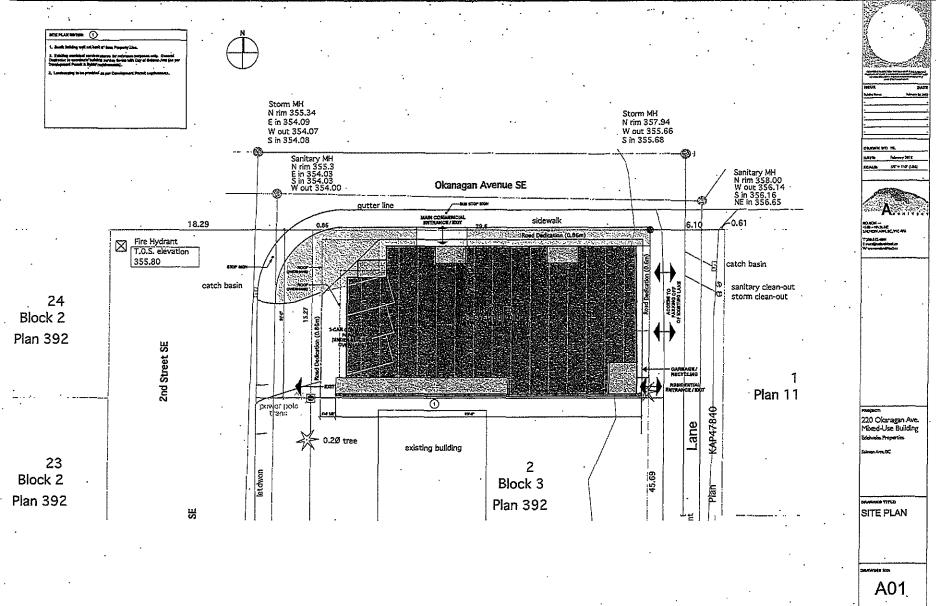


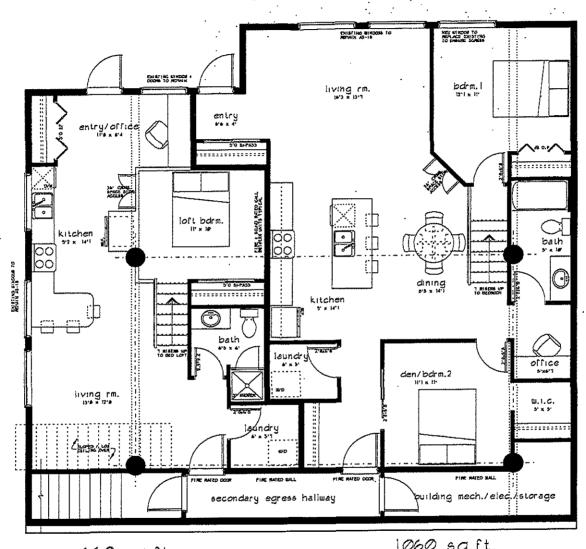
Subject Parcel



 \bigwedge_{N}

01.22.5 5 7.5 10 Meters





660 sq.ft.

1060 sq.ft.

1 220 Okanagan Ave. Ground Floor



View of subject property looking east (from 2nd Street SE)



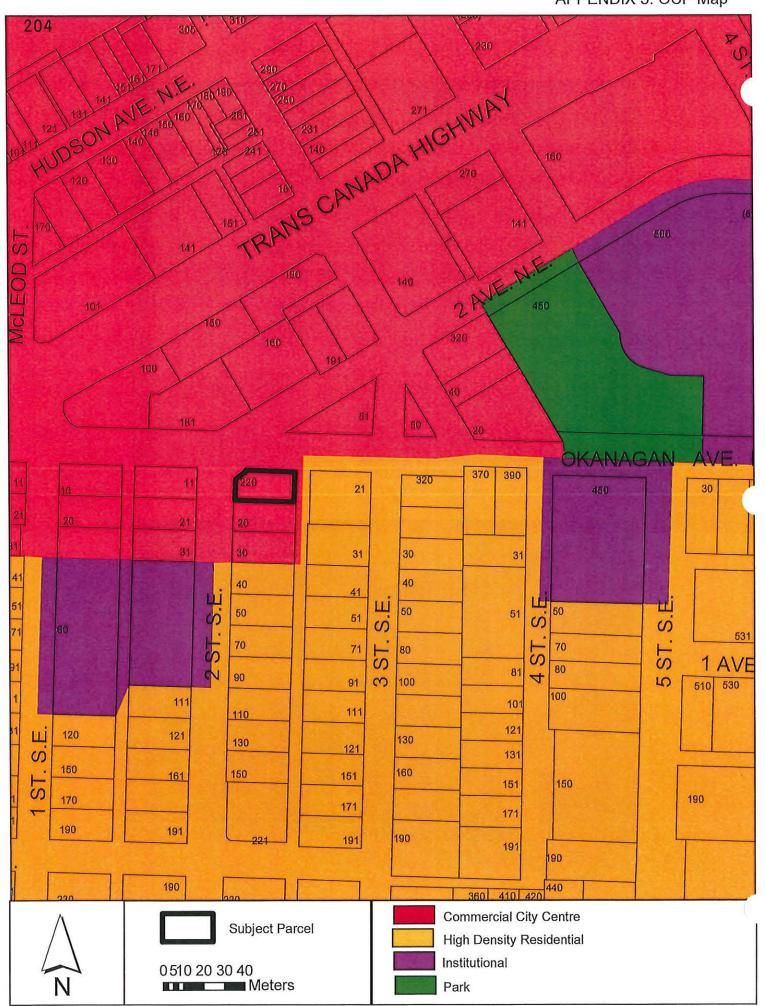
View of subject property looking west (from laneway)

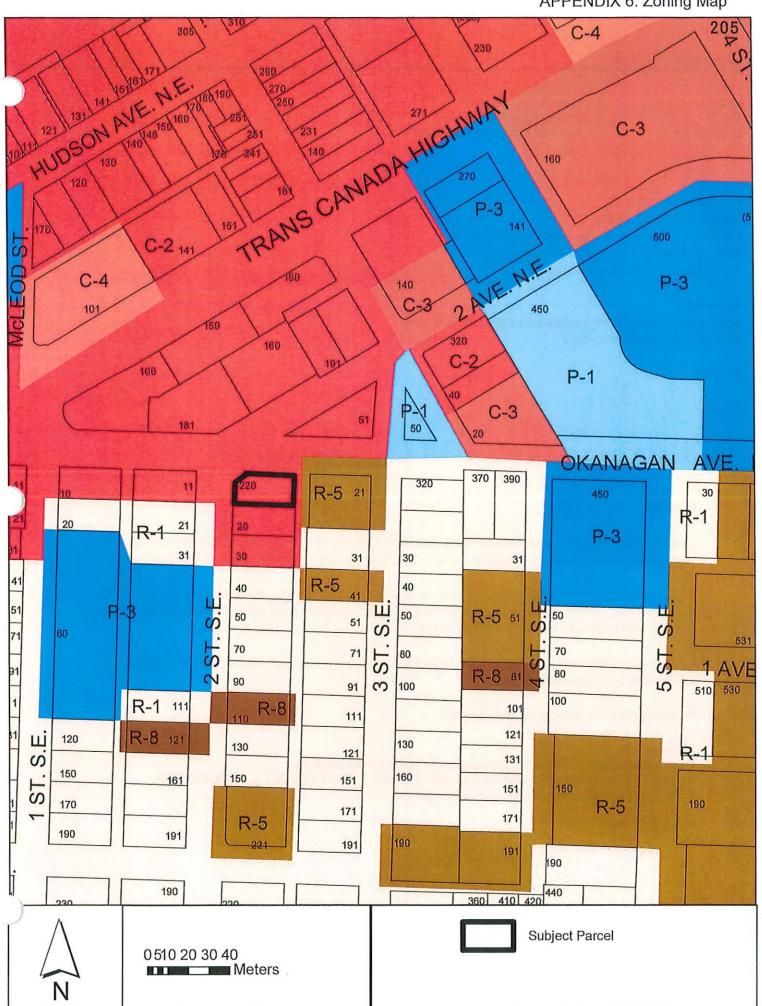


View of subject property looking south (from Okanagan Avenue SE)



View of subject property looking northwesterly (from laneway)





206

Denise Ackerman

From: Sent:

Denise Ackerman

Sent To: May-27-20 3:26 PM Denise Ackerman

Subject:

FW: 220 Okanagan Avenue SE

From: Jordan Baer

Sent: May-15-20 2:37 PM

To: Denise Ackerman <dackerman@salmonarm.ca>
Cc: Kevin Pearson <kpearson@salmonarm.ca>

Subject: Re: 220 Okanagan Avenue SE

Hi Denise

Roger is good with signing a covenant to keep them rentals.

Did I ever send you a DP letter?

Regards,

Jordan

On May 14, 2020, at 5:04 PM, Denise Ackerman < dackerman@salmonarm.ca > wrote:

Hi Jordan,

I am working on the OCP and zoning amendment report for 220 Okanagan Avenue SE and I wanted to let you know that the maximum density in the R-5 zone, based on the parcel size is only 4 dwelling units.

With bonus density you could get 5 units; but, to qualify for bonus density, all the units would be restricted to rental units. We would require a covenant restricting the units to rental units, meaning the units could not be strata units with individual titles which then could be sold as individual strata lots.

I am not sure of the owner's intention but before proceeding any further I wanted to pass along this information to you and the owner.

Please let me know how you wish to proceed.

Kind Regards,

Denise Ackerman | Planner | Development Services Department

Box 40, 500-2nd Avenue NE, Salmon Arm, BC, V1E 4N2 | P 250.803.4021 | F 250.803.4041

E dackerman@salmonarm.ca W www.salmonarm.ca

<image001.png>



BRITISH COLUMBIÀ AND CANADA LANDS

Box 382, Solmon Arm, B.C. VIE 4N5 250-832-9701 | office@brownejohnson.com

BC LAND SURVEYOR'S BUILDING LOCATION CERTIFICATE

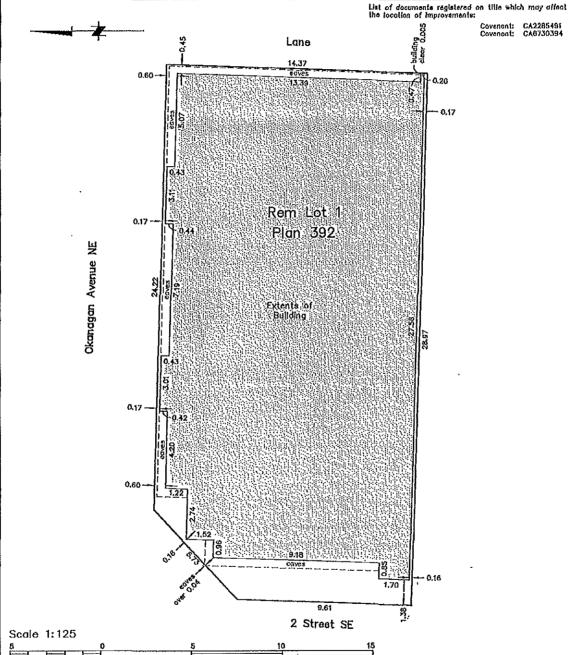
Yo: Timberline Salutions c/o Dave Oglivie Box 532

Re: Lot 1, Blk 3, Sec 14, Tp 20, R 10, W6M KDYD, Plon 392, Except Plon EPP88691

Solmon Arm, BC, VIE 4N6

Porcel Identifier (PID): 012-410-438 Civic Address: 220 Okonagan Avenue, Salmon Arm

Your File:



All distances are in metres.

Dimensione derived from Plan 392

The signatory eccepts no responsibility or liability for any demages that may be suffered by a third party as a result of any decisions made, or actions taken bused on this document. This plan was prepared for inspection purposes and is for the exclusive use of our client. This document shows the relative location of the surveyed structures and features with respect to the boundaries of the parcel described above. This document show not be used to define property boundaries.

his building location certificate has been prepared in accordance with the Professional Reference Manual and is certified correct this 5th day of June, 2019.

Joseph Digitally signed by Joseph Johnson Dates LYSXJ8 06:54:25 -07'00'

COPYRIGHT @ BROWNE JOHNSON 2019 LAND SURVEYORS

Offsets from property line to building are measured from the sheathed elding and foundation.

All rights reserved. No person may copy, reproduce, transmit or offer this document in whote or in port without the prior written consent of BROWNE JOHNSON LAND SURVEYORS.

THIS DOCUMENT IS NOT VALID UNLESS ORIGINALLY OF DIGITALLY BIGNED,

BCLS Our File: 241-19

Fb: 241-19 row

THIS PAGE INTENTIONALLY LEFT BLANK

Item 23.2

CITY OF SALMON ARM

Date: July 13, 2020

NOTICE OF PUBLIC HEARING

Notice is hereby given that the Council of the City of Salmon Arm will hold a Public Hearing at the Salmon Arm Recreation Centre Auditorium, 2600 10 Avenue NE, Salmon Arm, British Columbia, on Monday, July 13, 2020 at 7:00 p.m.

Proposed Amendment to Zoning Bylaw No 2303:

Rezone Lot 1, Block 3, Section 14, Township 20, Range 10, W6M, KDYD, Plan 392 Except Plan EPP88691 from C-2 (Town Centre Commercial Zone) to R-5 (High Density Residential Zone).

Civic Address:

220 Okanagan Avenue SE

Location:

Southeast corner of 2 Street

SE and Okanagan Avenue SE intersection

Present Use:

Commercial building with

Upstairs Residential suites

Proposed Use:

High Density Residential

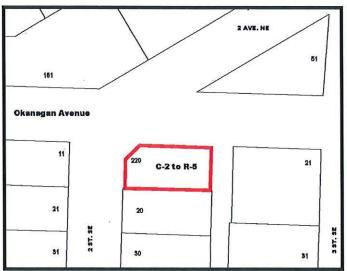
Owner/Applicant:

Edelweiss Properties Inc./ J.

Baer - Timberline Solutions

Reference:

ZON-1175/ Bylaw No. 4394



The staff reports for the proposals are available for viewing on the City of Salmon Arm website at www.salmonarm.ca June 30 – July 13, 2020 inclusive. Those who deem their interest affected by the proposed bylaws are urged to review the online file, contact the undersigned or phone the Development Services Department at 250.803.4010 to obtain the facts of the proposal prior to the hearing.

City Council encourages the continued use of the city's website to stay informed on current Development applications and Council Agendas.

Erin Jackson, Director of Corporate Services

Vote Record

- Carried Unanimously
- Carried
- Defeated
- □ Defeated Unanimously

Opposed:

- □ Harrison
 □ Cannon
- □ Eliason
- □ Flynn
 □ Lavery
- □ Lindgren
- □ Wallace Richmond

THIS PAGE INTENTIONALLY LEFT BLANK

Item 23.3

CITY OF SALMON ARM

Date: July 13, 2020

NOTICE OF PUBLIC HEARING

Notice is hereby given that the Council of the City of Salmon Arm will hold a Public Hearing at the Salmon Arm Recreation Centre Auditorium, 2600 10 Avenue NE, Salmon Arm, British Columbia, on Monday, July 13, 2020 at 7:00 p.m.

Proposed Amendment to Zoning Bylaw No 2303:

Rezone that 5,140 m² portion of Lot 1, Section 13, Township 20, Range 10, W6M, KDYD, Plan KAP54150 shown on Schedule A from R-1 (Single Family Residential) to R4 (Medium Density Residential);

Rezone that part of Lot 1 shown on Plan B4487, Section 13, Township 20, Range 10, W6M, KDYD, Plan 1521 from R-1 (Single Family Residential) to R4 (Medium Density Residential).

Civic Address:

70 and 210 11 Street SE

Location:

South of intersection Okanagan

Avenue SE and 11 Street SE on East side of 11 Street SE

Present Use:

Vacant land and Single Family

Dwelling

Proposed Use:

Retirement Complex

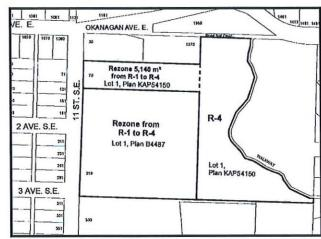
Owner/Applicant:

604895 BC Ltd./

G. Arsenault

Reference:

ZON-1171/Bylaw 4378



The staff reports for the proposals are available for viewing on the City of Salmon Arm website at www.salmonarm.ca June 30 – July 13, 2020 inclusive. Those who deem their interest affected by the proposed bylaws are urged to review the online file, contact the undersigned or phone the Development Services Department at 250.803.4010 to obtain the facts of the proposal prior to the hearing.

City Council encourages the continued use of the city's website to stay informed on current Development applications and Council Agendas.

Erin Jackson, Director of Corporate Services

Vote Record

- Carried Unanimously
- Carried
- Defeated
- Defeated Unanimously

Opposed:

- □ Harrison
 □ Cannon
 □ Eliason
 □ Flynn
 □ Lavery
 □ Lindgren
- □ Wallace Richmond

SALMONARM

To:

His Worship Mayor Harrison and Members of Council

Date:

June 10, 2020

Subject:

Zoning Bylaw Amendment Application No. 1171

Legal:

Lot 1, Section 13, Township 20, Range 10, W6M, KDYD, Plan 54150 and That Part of Lot 1 shown on Plan B4487, Section 13, Township 20, Range

10, W6M, KDYD, Plan 1521

Civic:

70 and 210 11 Street SE

Owner:

604895 BC Ltd. Applicant: Gary Arsenault

MOTION FOR CONSIDERATION

THAT:

A Bylaw be prepared for Council's consideration, adoption of which would amend City of Salmon Arm Zoning Bylaw No. 2303 as follows:

- Rezone that 5,140 m² portion of Lot 1, Section 13, Township 20, Range 10, W6M, KDYD, Plan KAP54150 shown on Schedule A from R-1 (Single Family Residential) to R4 (Medium Density Residential);
- Rezone that part of Lot 1 shown on Plan B4487, Section 13, Township 20, Range 10, W6M, KDYD, Plan 1521 from R-1 (Single Family Residential) to R4 (Medium Density Residential);

AND THAT:

The Public Hearing, date yet to be determined, be held at the Salmon Arm Recreation Centre;

AND THAT FURTHER THAT: Final Reading of the Bylaw be withheld subject to:

- 1) Approval by the Ministry of Transportation and Infrastructure;
- 2) Registration of Section 219 Land Title Act Covenants addressing the following:
 - I Provincial Riparian Areas Protection Regulation, including establishment of a 30 m Streamside Protection and Enhancement Area;
 - Il Approximately 1,733 m² of land for a City Road Reserve over the portion of Lot 1 shown on Plan B4487 consistent with the of 4 Avenue SE Advanced Street Plan prepared by Lawson Engineering (Drawing 11-45 Dated December 12, 2019) FURTHER TO THAT, the applicant be compensated by the City in the amount of \$35,000 for the Road Reserve;
 - III No Subdivision or Development Permit approval until a Traffic Impact Analysis (TIA) is provided to the satisfaction of the City Engineer with acknowledgement that the owner/applicant is responsible for any and all off-site improvements recommended by the TIA; and
 - IV No Subdivision or Development Permit approval until a suitable area and location of land (minimum 5% of the gross area of the subject properties) are secured by the City either by dedication or Statutory Right of Way for a Greenway/Trail linkage from Trail Plan KAP53467 to 11 Street SE and a portion of a future Neighbourhood Park.

June 2020

STAFF RECOMMENDATION

That the Motion for Consideration be approved.

BACKGROUND

The subject parcels are located at 70 - 11 Street SE (Parcel A) and 210 - 11 Street SE (Parcel B) just south of Okanagan Avenue - Appendix 1 and 2. The parcels have a combined total area of 3.9 hectares and are designated "High Density Residential" Future Land Use Category in the City of Salmon Arm Official Community Plan Bylaw No. 4000 (OCP) - Appendix 3. Parcel A is currently split-zoned R-1 and R-4, while Parcel B is entirely zoned R-1 at the present time - Appendix 4.

The application under review is to rezone both parcels to R-4 to facilitate a multi-family residential development of various building forms and likely some kind of phased, strata subdivision involved. A conceptual development plan received May 27, 2020 is attached as Appendix 5. R-4 Zoning regulations are attached as Appendix 6 and site photos are attached as Appendix 7.

The concept plan demonstrates potential for approximately 120 multiple family residential units. According to the applicant, no building height would exceed three stories. The density proposed is approximately 30 units per hectare, which is less than the R-4 density ceiling of 40 units per hectare. No density bonus is required for a development plan < 157. As discussed further on, the OCP Land Use designation of the lands supports High Density Residential (R-5) zoning.

A number of units may meet the new assisted living housing definition of the Zoning Bylaw, which is a recently added use to the R-4 zone. This use may include daily meal preparation with a common commercial kitchen and central dining area along with cleaning or laundry services. Health services may also be provided including home support, rehabilitative services and transportation services. Those activities along with onsite recreation facilities would be deemed as accessory uses to the development.

Consolidation of the subject parcels is required to support the proposed density of residential units. If rezoned, subdivision and development would be subject to the Subdivision and Development Servicing Bylaw No. 4163, while stratification (a form of subdivision) would be subject to the Strata Property Act / Regulations and most likely require security bonding for common amenities/facilities. The financial bonding required needs to be determined by an independent and registered Quantity Surveyor, with basically the funds held by the City until the facilities are completed. For clarification, common amenities in a strata development are not normally intended as public amenities for the use by citizens outside the strata. Furthermore, these matters of subdivision/stratification are not conditions for rezoning.

Several applications and initiatives have been made involving the subject parcels over the past 20 years. In 2003, a similar application to rezone the properties to R-4 was defeated at Third Reading after the Public Hearing. An important document from that application is the 2003 Traffic Report / Traffic Impact Analysis (TIA) that was provided by the same owner as today; the development plan back then contemplated a 44 unit, medium density residential development - the former TIA is attached as Appendix 8.

In 2009 the City commissioned a report by a Qualified Environmental Professional (QEP) who determined that the unnamed watercourse (the "Creek") is subject to the Provincial Riparian Areas Regulation and therefore also subject to the City's Environmental Polices of the OCP. That report - attached as Appendix 9 - was not filed with the Province because there was no development plan to trigger that. Nevertheless, the QEP's assessment that the Creek is subject to Provincial riparian regulations is still valid.

In 2018 a subdivision application was made by Franklin Engineering Ltd. on behalf of the owner to create 28 bareland strata lots (i.e. single family lots within a strata with R-1 zoning) involving both properties. That application expired. That applicant was unable to provide the necessary documentation required by the Approving Officer to address the local traffic concerns or the Provincial requirements for a Creek alteration plan (i.e. essentially altering the Creek to a piped system). While one branch of the Ministry of Environment (Forest, Lands and Natural Resource Operations) initially approved in principle the Creek alteration plan, that approval was later rescinded in March 2017 when it was learned that the Creek is subject to its own riparian regulation. The last letters on this matter from FLNRO staff are attached as Appendix 10.

City staff do not object to a Creek alteration plan if it is approved by the Province. The potential benefits to storm water management, the natural barrier the Creek presents to a higher density development, the need for a new street (4 Avenue to 3 Avenue connector) and a pedestrian plan involving the Parcel B are the basic reasons for this support. Staff are also certainly cognizant that many in the local community support the Creek and the subject properties remaining in their present natural state. This has been a historical conundrum for new development on these lands and others throughout the City.

SITE / CONTEXT

Development is also challenged by a number of physical factors along with some of the aforementioned planning, policy and regulatory considerations. More than 50% of the properties combined gross area (3.9 hectares) can be discounted due to the Creek in its present alignment and challenging terrain. This would leave a net developable area of approximately 2.0 hectares or less. The map attached as Appendix 11 is intended to show the major limitations to development caused by:

-	The Creek (10 m wide SPEA assumed)*	6,000 m²
\leftarrow	Steep Slopes	7,500 m²
*****	Road Reserve and Setbacks	2,700 m ²
-	Public Greenspace Preservation and Trail**	3.000 m ² +

- * The riparian assessment, "streamside protection and enhancement area" (or "SPEA") is actually measured as a 30 m horizontal width off each bank or "High Water Mark" of the Creek as a starting point under the old RAR and new RAPR. The 10 m SPEA assumption in the analysis above (and on the attached map) considers that a QEP may reduce that width to 10 m which is quite a common reduction for a creek of this magnitude. Turner Creek has a SPEA of 7.5 m. As discussed more on the next page, the applicant has agreed to Covenant the land with a 30 m SPEA off each side of the Creek as a condition for rezoning.
- ** The applicant is further willing to allocate > 8% of the gross land area to greenspace preservation and a public trail connection with a restrictive Covenant, which is 3% over and above the statutory requirement for parkland dedication at the time of subdivision.

The Creek stems from both open channelled and underground water sources comprising a broader micro watershed to the southeast. The system has served as an important pre and post development upland drainage corridor. Mature trees encompass much of the eastern sloped portions of both lots.

From a development perspective, the surrounding properties are designated "High Density Residential" in the OCP, yet the built landscape is comprised mainly of long established, R-1 zoned parcels containing single family dwellings. There are some medium density (R-4) and residential suite (R-8) zoned properties in the area and a notable absence of High Density (R-5) zoned land. Land uses and zoning adjacent to the subject property include the following:

North: Okanagan Avenue / Single-Family (R-1) parcels

South: Single-Family Residential (R-1) parcels

East: Dedicated pedestrian trail - 3.0 m wide (Plan KAP 53467) and

Bayview townhouse development (R-4)

West: 11 Street SE / Single-Family Residential (R-1) parcels

OCP POLICIES

Land Use

The subject parcels are located within the heart of the Urban Containment Boundary and Residential Development Area A; considered to be a top priority for urban residential development and City investment in infrastructure.

With the subject parcels are designated "High Density Residential" in the OCP, the proposed R-4 density of 30 units per hectare is significantly lower than the 100 units per hectare supported by the OCP if zoned R-5. That being said, R-4 zoning may be a 'better fit' for development over the short term given the predominant single family context of the local neighbourhood.

Residential - Development Permit Area

Pursuant to Section 8.4 of the OCP, actual development of the land will require Council's review of a "Form and Character" Development Permit application. Such applications address site planning, landscape planting, tree / vegetation retention and building design. The "Residential Development Permit Area Guidelines" of the OCP are applicable for a multiple family development proposal on the subject properties.

As mentioned, the attached development plan is not under review for Council's approval. It has been provided by the applicant as a baseline concept to demonstrate how the land could potentially be developed. The applicant has been encouraged to hire an architect familiar with the applicable guidelines to prepare the Development Permit drawings. Public notification and a Hearing are part of the Development Permit application process.

Environmentally Sensitive Riparian Areas - Development Permit Area

To address the Creek in the context of the RAPR, Section 5.4 of the OCP identifies the subject parcels as designated "Environmentally Sensitive Riparian Areas (ESRA) Development Permit Area". No development, including the removal or alternation of soil or trees/vegetation, can occur until either an ESRA Development Permit is approved by Council, or alternatively a Development Permit Waiver is approved by the undersigned (i.e. without review by City Council). The conditions for approval of an ESRA Development Permit Waiver are usually satisfied with either of the following options:

- The owner registers a Section 219 Land Title Act Covenant stipulating a 30 m wide streamside protection and enhancement area (SPEA) on either side of the watercourse, thereby in effect meeting the Provincial Riparian Areas Protection Regulation; or
- A Qualified Environmental Professional (QEP) determines a lesser SPEA in an RAPR Assessment Report, approved by the Ministry of Environment and Climate Change Strategy, with that lesser stipulated on a Covenant.

As a condition for adoption of the rezoning Bylaw (Item: 2) I in the Motion for Consideration), the applicant has agreed to address RAPR and City policy with Option 1) above. As the applicant is ultimately proposing a complex creek diversion for development, the following is therefore required, not as a condition for rezoning but prior to development:

- Approval by Ministry of Forests, Lands, Natural Resource Operations and Rural Development in accordance with 39 (1) of the Water Sustainability Act will be required including a submission of recorded ecosystem data, and possibly a hydrological study involving the broader watershed;
- Approval or concurrence of some kind by Ministry of Environment and Climate Change Strategy approval as the watercourse is subject to the RAPR;
- 3) Engineering Department approval of the related storm water management plan; and
- 4) Approval City Council of an ESRA Development Permit.

A work plan prepared by a QEP (Arsenault Environmental Consulting Ltd.) dated January 21, 2020 is attached as Appendix 12. Justification of the Creek's re-alignment will require FLNRO's "Water Management Decision" approval, the conclusion of which is to determine if the project would result in harm to, net loss or gain in environmental value. Should rezoning be approved, the applicant is prepared to address the above in an ESRA Development Permit application to City Council which would involve a Hearing and public notification.

Potentially Hazardous Areas - Development Permit Area

To address the steep terrain on the subject parcels (i.e. slopes > 30%), Section 6.4.of the OCP identifies the subject parcels as designated "Potential Hazardous Areas (PHA) Development Permit Area". No development, including the removal or alternation of soil or vegetation, can occur until either a PHA Development Permit is approved by Council, or alternatively a Development Permit Waiver is approved by the undersigned.

The conditions for a PHA Development Permit Waiver approval are typically met with a geotechnical report prepared by a registered professional and the report ascertaining the safe intended use of the development site. For the subject properties, a "Category C" Landslide Assessment report will be required to address, among other things, safe build zones, where trees and vegetation should be retained, and any measures required to prevent land slippage. In addition, the Waiver approval requires the registration of a Section 219 Land Title Act Covenant saving the City Harmless from any related claims and liability.

City staff is comfortable with a Development Permit Waiver application to address the steep slopes without the need for a PHA Development Permit application to City Council. However, if the applicant chooses, and/or Council requests, the geotechnical report could be presented to Council and the public concurrently with the Development Permit applications for Residential Form and Character and ESRA.

Tree / vegetation removal cannot occur on the subject properties unless either exempted by the Tree Removal Bylaw, or if a Servicing Agreement between the City and developer is signed and executed. The Servicing Agreement will not be drafted by staff until such time as a geotechnical report is complete and the various Development Permits and Waivers are approved. For the exemption, the Bylaw permits a limited amount (5%) of trees to be cleared annually, not including trees or vegetation within the SPEA or on steep slopes. Trees < 31.5 cm in circumference are also exempt.

Parks and Greenways

216

Map 11.1 of the OCP identifies a future Neighbourhood Park generally somewhere on Parcel B and on adjacent lands to the south. This along with a Proposed Greenway identified on Map 11.2 of the OCP are shown clearer on the map attached as Appendix 11. Actual parkland and trail dedication, up a maximum of 5% of a lot area, may only occur at the subdivision stage pursuant to the Local Government Act.

However, because the OCP's Neighbourhood Park designation affects other lands to the south, the 5% allocation could and should be split over three lots. At this rezoning stage, the applicant is agreeable to the idea of dedicating > 5% of the subject parcels to greenspace and a trail connection at the subdivision or development stages.

The general idea for greenspace preservation at this stage includes a 10 m wide swath of land dedicated (or secured by a Statutory Right of Way in favour of the City) off the existing trail (Plan KAP53467) that traverses off the eastern boundary of the subject parcels, and same for a public trail connection from the existing trail to 11 Street, which would include a segment of a future sidewalk along the proposed 4 Avenue to 3 Avenue Road Reserve. For all intents and purposes, a 10 m wide greenspace buffer adjacent to the existing dedicate trail would preserve the trees and vegetation along that embankment, which likely has limited development potential anyways.

The above is only in a conceptual stage of planning at this point, yet the applicant has committed in principle to address this matter with a covenant (Item: 2) IV in the Motion for Consideration). With a Form and Character Development Permit application and the drawings that would go with that, the details of parkland dedication, greenspace preservation and trail alignments can addressed more precisely.

TRAFFIC AND STREET PLANS

Traffic Impact Analysis

The 2003 Hamilton Associates Traffic Impact Analysis (TIA) is attached as Appendix 8. As mentioned, that report was intended for a 44 unit, R-4 zoned development. The main finding of that report is that the intersection at 11 Street SE and Okanagan Avenue was unsafe in regards to site lines, grades, traffic stacking and movements off and on to the avenue.

Since then, the population of Salmon Arm has grown by approximately 5,000 along with a corresponding traffic increase. During that time span of 17 years, there were several requests by the owner to have the City budget for improvements to the intersection which would involve a detailed design, extensive grading to physically lowering the road and utilities, and most likely property acquisition.

The applicant did commission a minor traffic report for this application which provides an updated traffic count (attached as Appendix 8a); however this is considered by staff to be insufficient information. An

updated, full scale TIA with more considerations is deemed to be necessary. For example, through the City's Terms of Reference for a TIA, the report should provide specific recommendations for local street and traffic safety improvements needed as a direct result of the proposed development of > 100 units.

The Covenant agreed to by the applicant (Item 2) III in the Motion for Consideration) will ensure that: a) an updated traffic study is necessary for the City's review at the Form and Character Development Permit application stage; and b) the owner/developer is responsible for all associated off-site traffic improvement costs, unless the City wishes to partner or budget for some of the improvements needed. Located in Residential Development Area A, the local street network could be regarded as a priority for Council for capital works and improvements. Staff envision upgrades to 3 Avenue SE and/or 2 Avenue SE leading to 10 Street SE will be necessary to support the proposed density and traffic generation, and doing so would align with what staff is recommending for a new 4 Avenue SE connector. Furthermore, the applicant has agreed to provide an additional width of asphalt for on-street parking along a new 11 Street frontage of the subject properties.

4 Avenue SE Connector

An Advanced Street Plan is a technical document used by City staff to determine new road alignments for undeveloped neighbourhoods and future developments. They are planned with best engineering practices in mind, public safety and operational/maintenance considerations. These plans help ensure access to lands beyond, connectivity and they influence road reserve funding. Without them, new neighbourhoods could not be developed in an orderly manner. Benefitting the broader neighbourhood, they are often contentious as typically no landowner wants an ASP demarcated over his/her property let alone being responsible for building a portion of the road network. Along with that and higher density development, there can be neighbourhood resistance to new road extensions that will generate higher traffic volumes.

For more than 10 years the City has been contributing to a "4 Avenue SE Reserve Fund" to assist with the planning, design, potentially land acquisition and partial construction of a new 4 Avenue SE connection in the vicinity of the subject properties. The intention is for 4 Avenue SE to be upgraded to the Local Urban Street Standard and connect to the constructed segment intersecting with 17 Street SE, and then westward to 10 Street SE making a less interrupted linkage to the central core of the City. Bypassing the Okanagan Avenue / 11 Street SE intersection is also a major objective. The current alignment of 4 Avenue SE is over 100 years old and feeds to Okanagan Avenue via 11 Street SE. With numerous right-angled jogs, no paving or drainage controls, the road is substandard and lacks a fluid design. The present alignment also acts as a notable pedestrian/cycling route that ends up trespassing over several properties.

City staff have commissioned two design options in recent years, both attached in Appendix 13.

Option 1 - design was completed in 2017. Its alignment more or less resembles the present alignment of 4 Avenue SE from where it physically terminates on private property and intersects with 11 Street SE. From there it would continue westward down a dedicated road corridor with a relatively steep embankment connecting to 10 Street SE. Staff have concerns with the finished grades nearing 12% on this design and retaining wall construction required, particularly through the embankment just west of the 11 Street SE. With this alignment there is slightly more properties with established homes to negotiate with, which is not factored into the cost estimate. The benefit of this route is a truer east—west continuation of 4 Avenue with a more direct line to 5 Street SE.

Estimated Cost - less land acquisition = approximately \$1.2 million

Option 2 - design was completed in 2019. This option is recommended by City staff. It is a slightly longer alignment with more curves and therefore a costlier design but with fewer grade issues and less developed properties to negotiate with. This route would connect to 3 Avenue SE at the 11 Street SE intersection and then continue to 10 Street SE. Parcel B would be the starting and end point of the new connector that would continue along 3 Avenue SE, which is presently constructed at a gravel standard. The downside of this option is that it would reconnect to Okanagan Avenue at 10 Street SE versus Option 1 with the straighter route to the lower core area at 5 Street SE.

Estimated Cost - less land acquisition = approximately \$1.4 million

Either option would have positive and negative implications on the future development potential of the large pieces of underdeveloped property in the vicinity. The merits of each can be debated, opposed and/or supported. This report does not delve into that. Option 2 is recommended by City staff because it is a more realistic option for connectivity in the near term, less grade issues and operationally more cost efficient. It would cross over four properties, including the southern boundary (1,733 m²) of Parcel B. If fully constructed, it would serve as a suitable, alterative route and linkage for vehicles, pedestrian, cyclists, etc. from 'downtown to mid-town'.

The 2019 concept for Option 2 was forwarded to the applicant in December 2019. At that time the applicant was advised that Staff would be recommending the registration of a road reserve covenant as a condition of rezoning to protect a future alignment of 4 Avenue SE. The 2019 design was also forwarded to land agents and owners of adjacent lots to the south that are directly affected by the road design.

With or without this rezoning application several scenarios could unfold:

Scenario 1 - If there is Council support for rezoning and Option 2, Item 2) II in the Motion for Consideration speaks to the registration of a Road Reserve Covenant in exchange for a payment of up to \$35,000 for the land. This dollar amount represents the approximate 2020 assessed value of the subject property Parcel B on a per m² basis for the 1,733 m² of land required for road. As discussed, the applicant is agreeable to providing the City with such Road Reserve Covenant.

Scenario 2 - No rezoning. If the subject properties were only under an application to subdivide, in particular Parcel B, the Approving Officer would require, as a condition for subdivision approval, the dedication and construction to the Local Urban Street Standard the approximate 1,733 m² portion shown traversing the southern boundary of Parcel B. Pursuant to the Land Title Act, there would be no compensation payable to the owner/applicant needed for this procedure at subdivision. This scenario also assumes that Council endorses the alignment for Option2.

Scenario 3 - Council rejects Option 2. The proposed Road Reserve tied to this rezoning application would not be needed. That would leave Option 1 as the only future route planned for a 4 Avenue connector.

Because the City is dealing with a rezoning application, and the applicant is agreeable, staff believe it is worth the funds to secure a Road Reserve for the Option 2 alignment now.

OTHER COMMENTS

Engineering Department

Comments are attached as Appendix 14.

Building Department

No concerns with rezoning proposal.

Fire Department

No concerns with rezoning proposal.

Ministry of Transportation and Infrastructure

Preliminary approval of Bylaw granted - Appendix 15.

CONCLUSION

The proposed rezoning of the subject parcels to R-4 is consistent with Land Use and Density Policies of the OCP. Considering that High Density Residential (R-5) zoning and development is supporting by the OCP on the subject parcels and surrounding lands to the south and west, the proposed R-4 development concept and density would be an appropriate fit in this neighbourhood.

June 2020

The current Motion for Consideration is more complicated than most rezoning applications. It was negotiated and agreed to by staff and the applicant on June 1, 2020. All of the issues and challenges with this land, the need to secure a new alignment for 4 Avenue SE, concerns with the Creek and staff's general expectations for development have been under discussions with the applicant since November 2019. Staff appreciates the cooperation by the applicant in the process.

This is also an opportune time for the City to secure a much needed starting and end point of a future 4 Avenue connector that would benefit the SE quadrant of the City. Being in Residential Development Area A, the City has prioritized such a connector with a Reserve Fund, and staff recommend Council continue to build up that reserve in the years to come.

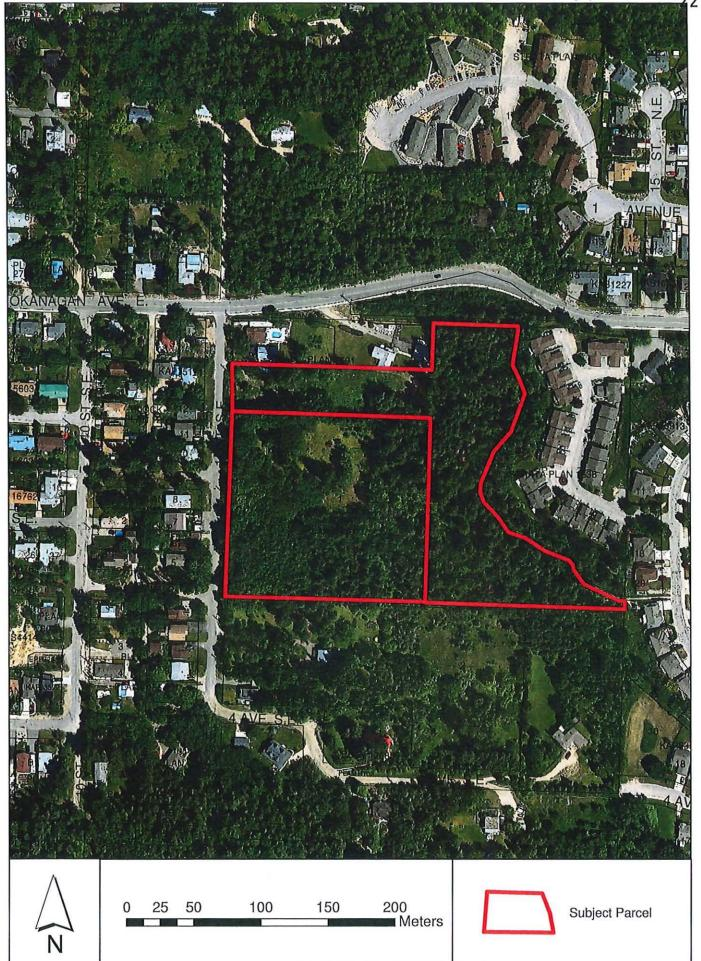
With a very limited land base remaining to develop in the UCB, and the properties situated well within the core residential area of the City, staff are supportive of the rezoning, the conditions outlined in the Motion for Consideration, and for this development concept moving to the Development Permit application stages. Registration of the Covenants referred to in the Motion for Consideration would effectively freeze subdivision or development on the subject properties until further approvals are considered by Council.

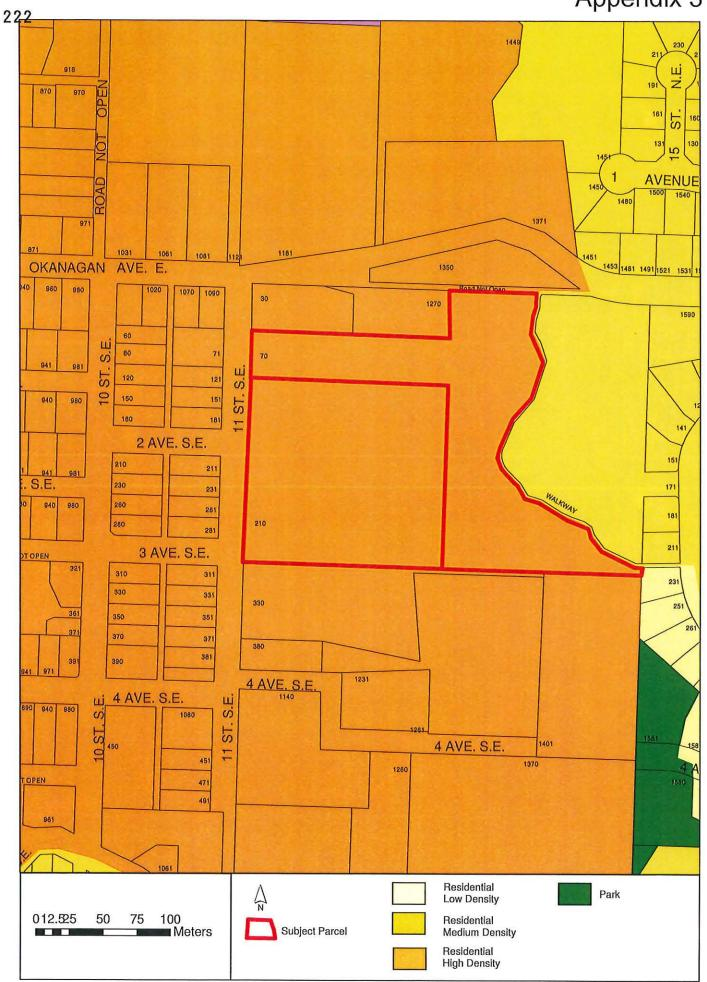
Sincerely,

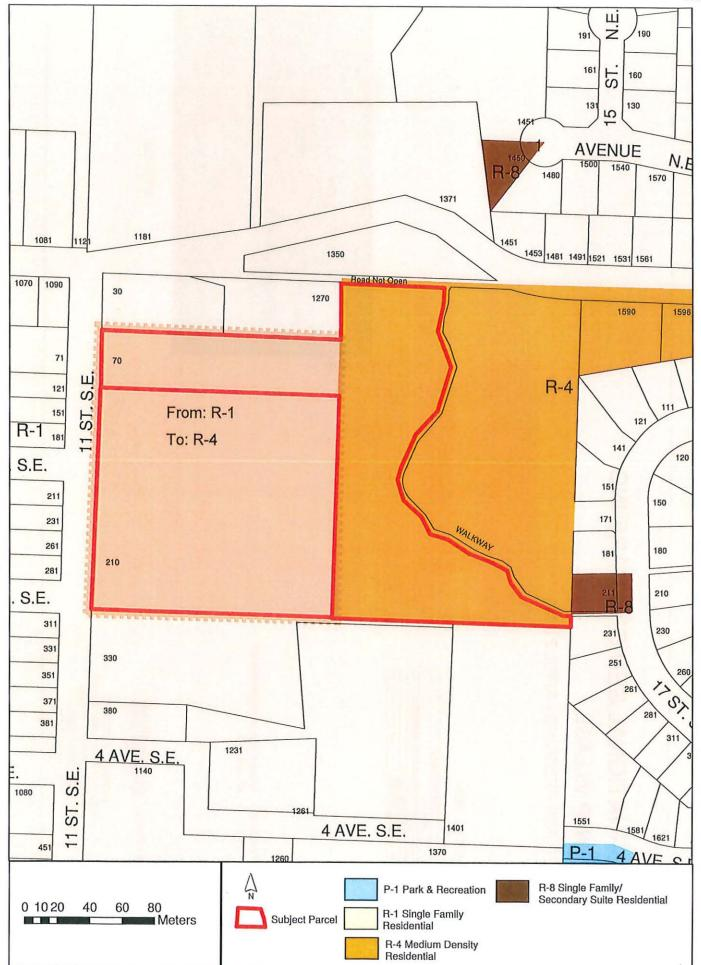
Kevin Pearson, MCIP, RPP

Director of Development Services

Appendix 2







INTERNATIONAL SENIORS CARE INC. SHUSWAP VILLAGE

ISSUED FOR REZONING - APRIL 7 2020

PROJECT No. 1968-1

	DRAWING INDEX
DWG NO	DWG NAME
1965-1-000	COVER SHEET, DRAWING INDEX, KEY PLAN, AND LOCATION PLAN
1968-1-101	SITE PLAN
1965-1-102	SLOPE PROFILE LOCATIONS
1960-1-103	SLOPE PROFILES 1,2 AND 3
1968-1-104	SLOPE PROFILES 4.5 AND 6

PREPARED FOR: INTERNATIONAL SENIORS CARE INC

MR. GARY OUT

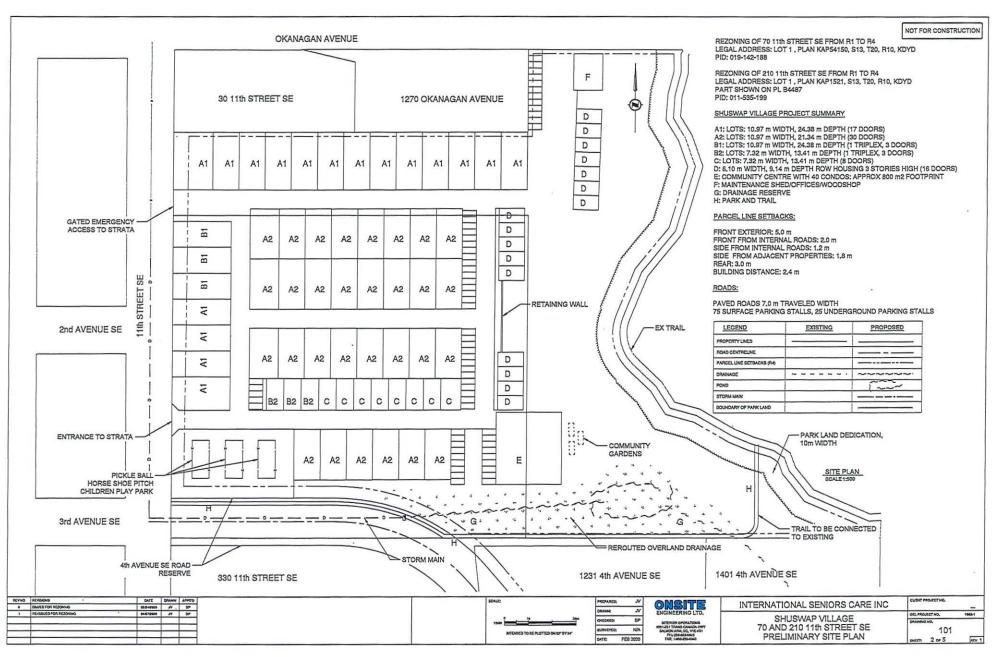
PREPARED BY:

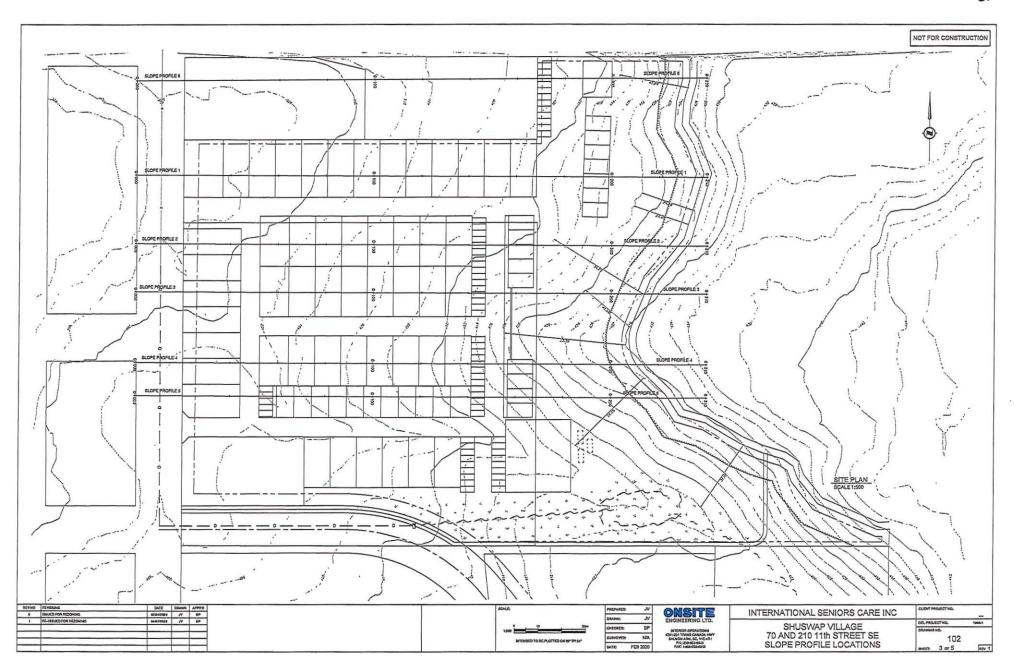



INTERIOR OPERATIONS #201-231 TRANS CANADA HWY SALMON ARM, BC, V1E 4R1 PH.: 250-833-5643 FAX: 1-866-235-6943




LOCATION PLAN NTS









SECTION 9 - R-4 - MEDIUM DENSITY RESIDENTIAL ZONE

Purpose

9.1 The purpose of the R-4 Zone is to provide for medium density, multiple family and small lot single family residential developments. New multiple family developments zoned R-4 shall be required to obtain a Development Permit as per the requirements of the Official Community Plan, and shall comply with the provisions of the Fire Services Act, British Columbia Building Code, and other applicable legislation. #289, #3740

Regulations

9.2 On a parcel zoned R-4, no building or structure shall be constructed, located or altered and no plan of subdivision approved which contravenes the regulations set out in the R-4 Zone or those regulations contained elsewhere in this Bylaw.

Permitted Uses

- 9.3 The following uses and no others are permitted in the R-4 Zone:
 - .1 assisted living housing; #4336
 - .2 bed and breakfast in a single family dwelling, limited to two let rooms;
 - .3 boarders, limited to two;
 - .4 boarding home; #2789
 - .5 commercial daycare facility;
 - .6 dining area; #4336
 - .7 duplexes;
 - .8 family childcare facility; #3082
 - .9 group childcare; #3082
 - ,10 home occupation; #2782
 - ,11 multiple family dwellings;
 - .12 public use;
 - .13 public utility;
 - .14 single family dwelling;
 - .15 triplexes;
 - .16 accessory use.

Maximum Height of Principal Buildings

9.4 The maximum height of a principal buildings shall be 10.0 metres (32.8 feet). This may be increased to 13.0 metres (42.7 ft.), via the Development Permit process, if any of the special amenity(les) in Table 2 are provided.

Maximum Height of Accessory Buildings

9.5 The maximum height of an accessory building shall be 6.0 metres (19.7 feet).

Maximum Parcel Coverage

9.6 The total maximum parcel coverage for principal and accessory buildings shall be 55% of the parcel area, of which 10% shall be the maximum parcel coverage for accessory buildings. #2811

Minimum Parcel Area

9.7

- .1 The minimum parcel area for a single family dwelling shall be 300.0 square metres (3,229.3 square feet).
- .2 The minimum parcel area for a duplex shall be 600.0 square metres (6,458.6 square feet).
- .3 The minimum parcel area for all other uses shall be 900.0 square metres (9,687.8 square feet).

SECTION 9 - R-4 - MEDIUM DENSITY RESIDENTIAL ZONE - CONTINUED

Minimum Parcel Width

9.8

- .1 The minimum parcel width shall be 30.0 metres (98.5 feet). #3740
- .2 Notwithstanding Section 9.8.1, the minimum parcel width for a single family lot shall be 10.0 metres (32.8 feet).
- .3 Notwithstanding Section 9.8.1, the minimum *parcel width* for a stacked *duplex* lot shall be 14.0 metres (45.9 feet).
- .4 Nothwithstanding Section 9.8.1, the minimum *parcel width* for a side-by-side *duplex* lot shall be 20.0 metres (65.6 feet)).

Minimum Setback of Principal Buildings

9.9 The minimum setback of principal buildings from the:

.1 Front parcel line

- adjacent to a *highway* shall be 5.0 metres (16.4 feet) - adjacent to an *access route* shall be 2.0 metres (6.6 feet)

.2 Rear parcel line

- adjacent to a parcel zoned

R-4 shall be 3.0 metres (9.8 feet) - all other cases shall be 5.0 metres (16.4 feet)

.3 Interior side parcel line

- adjacent to a parcel zoned

R-4 shall be 1.2 metres (3.9 feet) #3475
- all other cases shall be 1.8 metres (5.9 feet)

.4 Exterior side parcel line

- adjacent to a *highway* shall be 5.0 metres (16.4 feet) - adjacent to an access route shall be 2.0 metres (6.6 feet)

.5 Minimum separation between residential buildings on the same lot of not more

than one storey in height shall be 1.5 metres (4.9 feet)

,6 Minimum separation between residential buildings on the same lot of more than one storey in height shall be

3.0 metres (9.8 feet)

- .7 Notwithstanding Sections 9.9.2 and 9.9.3, a *principal building* on a corner *parcel* may be sited not less than 1.5 metres (4.9 feet) from the *rear parcel line* provided the combined total of the *rear* and interior *side yards* shall be not less than 6.0 metres (19.7 feet).
- .8 Refer to Section 4.9 for "Special Building Setbacks" which may apply. #2811

Minimum Setback of Accessory Buildings

9.10 The minimum setback of accessory buildings from the:

.1	Front parcel line shall be	5.0 metres (16.4 feet)
.2	Rear parcel line shall be	1.0 metre (3.3 feet)
.3	Interior side parcel line shall be	0.6 metre (1.9 feet)
.4	Exterior side parcel line shall be	5.0 metres (16.4 feet)

Refer to "Pound and Animal Control Bylaw" for special setbacks which may apply. #2811

SECTION 9 - R-4 - MEDIUM DENSITY RESIDENTIAL ZONE - CONTINUED

Maximum Density

Note: The following *density* provisions are based on the *gross parcel area*. Parking requirements, setback requirements, road dedication, etc. have not been taken into consideration.

9.11

- .1 The maximum density shall be a total of 40 dwelling units or sleeping units per hectare (16.2 dwelling units or sleeping units per acre). #2789
- .2 Notwithstanding Section 9.11.1, the maximum density in the R-4 Zone may be increased to a maximum of 50 dwelling units per hectare (20.2 units per acre) in accordance with Table 2. In Table 2, Column I sets out the special amenity to be provided and Column II sets out the added density assigned for the provision of each amenity.
- .3 Notwithstanding Section 9.11.1, the maximum density in the R-4 Zone may be increased to a maximum of 50 dwelling units per hectare (20.2 units per acre) for the provision of Assisted Living Housing. #4336

TABLE 2

COLUMN I SPECIAL AMENITY TO BE PROVIDED	COLUMN II ADDED DENSITY
Provision of each dwelling unit which caters to the disabled (e.g. wheelchair access)	□ 2 units per hectare (0.8 units per acre)
2. Provision of <i>commercial daycare facility</i> 7 - 10 children 11 - 15 children 16 or more children	☐ 3 unils per hectare(1.2 unils per acre) ☐ 4 unils per hectare(1.6 unils per acre) ☐ 7 unils per hectare(2.8 unils per acre)
3. Provision of below <i>grade</i> or parkade type parking for at least 50% of the required off street parking	☐ 10 units per hectare (4.0 units per acre)
4. Provision of each rental welling unit	☐ 2 units per hectare (0.8 units per acre)
5: Provision of affordable rental dwelling units in accordance with special agreement under Section 904 #32/18	☐ 5 units per hectare (2.0 units per acre)

Maximum Floor Area Ratio

9.12 The maximum floor area ratio of a single family dwelling shall be 0.65.

Parking


9.13 Parking shall be required as per Appendix I.



11 Street SE Looking North



11 Street SE Looking South



Top of Ravine Looking North



Top of Ravine Looking East

234

Engineering and Planning Consultants 9th Floor 1199 West Hastings Vancouver British Columbia Canada V6B 3T5 Telephone: 604 7 684 4488 Facsimile: 604 / 684 5908 cmult: office@gdhamilton.com www.gdhamilton.com

3901 Gallaghers Circle Kelowna, B.C. V1W 3Z9

April 2, 2003

Mr. Orville Cumming c/o 604895 B.C. Ltd., 1860 – 20th Street S.E. Salmon Arm, B.C. V1E 2N2 RECEIVED

APR 1 5 2063

DISTRICT OF SALMON ARM



ISO 9001 Registered Quality Assured

Dear Mr. Cummings:

Re: Traffic Review, Okanagan Avenue East and 11th Street SE,
District of Salmon Arm

We are pleased to submit this letter report summarizing the results of our traffic review for the Okanagan Avenue East and 11th Street SE Intersection. This letter describes our study process, and the results and conclusions about the traffic impact of the proposed residential unit development south of the intersection.

1.0 Background

A 44 unit residential development is proposed on 11th Street SE immediately south of Okanagan Avenue E. 11th Street SE is a local north-south low standard paved rural roadway that extends southwards from Okanagan Avenue E and currently services approximately six residences. Residents can also access Okanagan Avenue E via unpaved 2nd and 3rd Avenue SE to the nearby intersection of 10th Street SE.

Okanagan Avenue E is an east-west collector street that connects residential subdivisions in southeast Salmon Arm with the Central Business Area. A 1997 traffic count west of 20th Street SE, indicated that nearly 6,000 vehicles per day travel on Okanagan Avenue E.

Our File: 7778



The District of Salmon Arm is concerned about sight line limitations at the intersection of 11th Street SE and Okanagan Avenue E and the generally poor condition of the roadway network in this neighborhood. Given the increased traffic volume that the proposed subdivision will generate at the three-leg intersection, the District has requested that a traffic study be carried out by the developer to determine the impact that the increased volumes may have on the safe movement of traffic. The developer commissioned Hamilton Associates to carry out the traffic study.

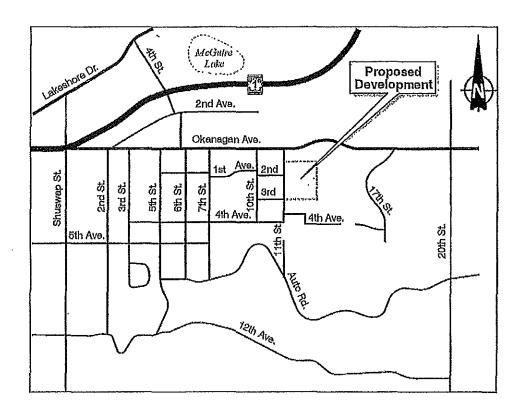


FIGURE 1 EXISTING STREET CONFIGURATION IN THE VICINITY OF THE PROPOSED DEVELOPMENT

Note that 4th Avenue is not continuous between 11th Street and 17th)Street and that 11th Avenue does not connect between Auto Road and 4th Avenue.



2.0 Literature Search

Intersection sight distance is defined as the sight distance available from a point where vehicles are required to stop on the intersecting road (11th Street SE), while drivers are looking left and right along the major roadway (Okanagan Avenue E), before entering the intersection. The intersection sight distance is considered adequate when it allows vehicles to safely make all maneuvers that are permitted, without significantly affecting vehicles traveling on the main roadway.

In the case of a stop control on the minor roadway, the sight triangles are a function of the vehicle speeds on the major roadway and the departure maneuver of the vehicle leaving the stopped condition. In the case of tee intersections, a stopped vehicle should be able to see an oncoming vehicle and be able to turn left or right onto the intersecting roadway and then accelerate to the normal running speed of the vehicles on the main roadway without interfering with the passage of the through traffic.

The Geometric Design Guide for Canadian Roads (Guide), (1999,) published by the Transportation Association of Canada, defines the sight distance for turning movements from a stop condition. This Guide is used by most jurisdictions in Canada to design and operate streets and highways. The Guide recommendations were used to evaluate the study intersection.

The Guide specifies the height of eye for the observer to be 1.05 metres and the height of the approaching object as 1.30 metres, which would be the upper part of a passenger vehicle. Also specified are average driver perception and reaction times and vehicle acceleration rates. Adjustments are necessary to the acceleration rates to account for grades and heavy vehicles.

Typically, the desirable sight distance required for a driver leaving a stop condition to enter a 2 lane road with a design speed of 50 km/h is 120 metres. 160 metres is required for a design speed of 60 km/h. While some drivers can accelerate their vehicles rapidly and can enter a roadway with less sight distance, the purpose of the values specified in the Guide are to provide sufficient sight distances for drivers with slower perception and reaction times to safely complete their turns as well.



3.0 Site Visit

On January 29-2003, Mr. Albert Popoff, P.Eng. visited the study site in Salmon Arm. He met with the District of Salmon Arm Municipal Engineer, Mr. Dale McTaggart and the developer, Mr. Orville Cumming. Both provided plans and other information. Data were gathered and observations were carried out in the study area.

A. 11TH STREET SE AND OKANAGAN AVENUE EAST

The following observations and measurements were made at the main study intersection:

- The intersection operates as a tee intersection because the north leg is not developed and is unlikely to develop in the future.
- 11th Street SE has a significant downgrade immediately south of Okanagan Avenue East.
 11th Street SE does not level off before it intersects Okanagan Avenue E, therefore when vehicles are stopped at the stop sign, the front of their vehicle is higher than the rear.
- Okanagan Avenue E carries significant volumes of traffic between the business area and
 residential subdivisions with approximately 6,000 per day according to a 1997 count.
 Assuming a growth rate of 1.5% per year the current traffic volumes on Okanagan
 Avenue E would be about 6500 vehicles per day. During the mld-day observations there
 were approximately three vehicles per minute approaching the 11th Street SE intersection,
 from each direction.
- Okanagan Avenue E rises from west to east at an approximate grade of 10 percent
- Westbound vehicles travel at an average speed of 60 kilometres per hour (downhill), whereas eastbound vehicle speeds are estimated to be 50 kilometres per hour (uphill).
- The approach speeds on 11th Street SE are below 50 kilometres per hour.
- A northbound vehicle on 11th Street SE stopped at the stop sign has over 200 metres of visibility of approaching vehicles from the east, as shown in FIGURE 1. Sight lines to the west are approximate 50 metres due to a vertical curve on Okanagan Avenue E between 11th Street SE and 10th Street SE, as shown in FIGURE 2.
- A solid wood fence, shrubs and a group mailbox in the southwest quadrant restrict the sight triangle for vehicles approaching Okanagan Avenue E. The southeast quadrant has a clear sight triangle.
- An eastbound vehicle was parked for a short period of time on south side of Okanagan Avenue E between 10th and 11th Streets SE in a location that further restricted the sight lines to the west. Currently there are no signs prohibiting parking.






FIGURE 2 11TH STREET SE AND OKANAGAN AVENUE E LOOKING EAST View from 11th Street SE looking east while stopped and waiting to enter Okanagan Avenue E. Good sight lines are available to see oncoming vehicles.



FIGURE 3 11TH STREET SE AND OKANAGAN AVENUE E LOOKING WEST View from 11th Street SE looking west while stopped and waiting to enter Okanagan Avenue E. The vehicle with the headlights on has just become visible and is approximately 50 metres away from the intersection.



- Stopped vehicles entering Okanagan Avenue E had to react and accelerate very quickly in order make a right or left turn safely.
- Collision information gathered for the November, 2001, Safer City Initiative Study by Hamilton Associates, indicates that there were three collisions at or near the intersection between 1995 and 2000. One was a rear-end collision, and another involved a left turning vehicle. The configuration of the third collision is not known. There is insufficient information to determine collision patterns.

B. 10TH STREET SW AND OKANAGAN AVENUE EAST

The characteristics of the intersection of 10th Street SE and Okanagan Avenue E (the nearest intersection to the west) were observed to determine if it would be an alternative access for the new development instead of 11th Street SE.

- The traffic volumes, speeds, and grade observations on Okanagan Avenue E are similar at 10th Street SE to those at 11th Street SE.
- 10th Street SE would have more than double the traffic volume than 11th Street SE because 10th Street SE currently serves a larger number of residents.
- 10th Street approaches Okanagan Avenue E on a flatter grade than 11th Street SE, but approach speeds would be similar.
- Vehicles on 10th Street NE, when stopped at the stop sign at Okanagan Avenue E, have over 150 metres visibility of vehicles approaching from the west. Visibility of vehicles approaching from the east is limited by the vertical curvature to approximately 80 metres.

3.0 Review of Sight Lines

TABLE 1 summarizes the required and available sight lines at the Intersection of 11th Street SE and Okanagan Avenue E. The sight distances to the right were not compared, as a clear sight triangle currently provides over 250 metres of visibility in this direction,

. .



TABLE 1 REQUIRED AND AVAILABLE SIGHT DISTANCES AT 11TH STREET SE AND OKANAGAN AVENUE EAST

•	REQUIRED Sight	AVAILABLE SIGHT		
CONDITION	Distance from the	DISTANCE FROM		
	left*	THE LEFT*		
Sight distance for a passenger vehicle to turn <u>right</u> onto a two-lane				
roadway and attain enough speed so as not to be overtaken by an	120 metres**	50 metres		
approaching vehicle from the left at a speed of 50 km/h				
Sight distance for a passenger vehicle to turn <u>left</u> onto a two-lane				
roadway across the path of passenger vehicles approaching from	100 metres	50 metres		
the left at a speed of 50 km/h.		•		

^{*} Adequate sight distances are available to the right and are not an issue.

A northbound vehicle stopped on 11th Street SE must be able to see a vehicle approaching at 50 km/h on their left at least 100 metres away (approximately at 10th Street SE) to be able to safely make a left turn onto Okanagan Avenue E. This translates to approximately 7 seconds of time to perceive a safe gap from both directions, make a decision, then react and begin to accelerate across the eastbound lane and turn left into the westbound lane. The current sight distance is about 50 metres due to a vertical curve on Okanagan Avenue E. The 50 metre sight distance point is located near the back lane between 11th and 10th Street SE.

The sight distance required for right turns is 120 metres because the entering vehicle has to accelerate to a speed so as not to interfere with the approaching vehicle from their left traveling at a speed of 50 km/h.

A review of general collision information indicates that right angle collisions have more serious outcomes than rear end collisions, especially in terms of causing injuries and fatalities.

At 10th Street SE and Okanagan Avenue E., the required sight triangle to the left is met, however the existing sight distance to the right is 80 metres and does not meet the 160 metre requirement. The sight distances are greater to the right because the average speed of the westbound vehicles is estimated to be 60 km/hr.

^{**} This assumes passenger vehicles on a level grade. Heavy trucks would need more sight distance because of their slower acceleration, especially on an upgrade.



4.0 Review of Alternatives

The following alternatives were explored to improve the sight distance for all road users at the study intersection, including the vehicle trips generated by the proposed 44 unit residential development on 11th Street SE.

A. IMPROVEMENTS TO THE INTERSECTION OF 11TH STREET SE AND OKANAGAN AVENUE E :

It may not be economically feasible to change the vertical alignment of Okanagan Avenue E to overcome the sight line deficiency. The following improvements at the intersection of 11th Street and Okanagan Avenue E will improve the intersection sight distances and operational safety.

CHASE I

- 4. Remove the shrubs growing outside of the fence on the southwest corner of the intersection.
- √2. Post No Parking on both sides of Okanagan Avenue E between 10th and 11th Street SW so that vehicles do not park and create further sight restrictions. Prohibiting parking may inconvenience the adjacent residents.
- ✓3. Install a "Concealed Road" warning sign for eastbound traffic on Okanagan Avenue E, in advance of 11th Street SE. In the *Manual of Uniform Traffic Control Devices for Canada* (Transportation Association of Canada, 1998), this sign is recommended for use "on major roads in advance of crossroads where the vision triangle is inadequate, and where the crossroads are concealed to the extent that a driver on the major road would not be adequately prepared for turning movements or cross traffic". The MUTCDC sign number is WA-13R. Such signs are most effective immediately after installation, and the effectiveness may diminish over time.
 - 4. Restricting the right turn movements from 11th Street SE onto Okanagan Avenue E will eliminate the worst case sight line situation. Drivers wishing to turn right would require an alternate access to Okanagan Avenue. This option is discussed in subsection B.
 - Make 11th Street SW a southbound one-way street. This will require alternative routes for vehicles to have access to the Central Business District. These options are discussed in subsections B and C.

17



- Revise the vertical alignment of 11th Street SE so that a vehicle will be horizontal when stopped at the stop sign and waiting to enter Okanagan Avenue E. The change of the grades will enable vehicles to accelerate more quickly when entering the intersection, especially during snowy or key conditions. The grade change may increase the drivers eye height marginally but it would need to be raised by approximately one metre to achieve significant improvements to the sight lines.
- 7. Construct an acceleration lane along Okanagan Avenue E for vehicles turning right onto Okanagan Avenue E. An acceleration lane will allow right turning vehicles to reach the speed of approaching vehicles, before merging into the eastbound lane.

B. USE 10TH STREET SE AS THE ACCESS TO OKANAGAN AVENUE E

The sight lines at 10th Street SE and Okanagan Avenue E, are only marginally better than those at 11th Street SE. The sight distance requirements to the left are met, however only 80 metres of sight distance is available to the right. The Guide requires a sight distance of 160 metres to detect an approaching vehicle.

If traffic generated by the new development is required to use 10th Street SE to access Okanagan Avenue E, it may be necessary to upgrade 2nd Avenue SE and/or 3rd Avenue SE between 11th and 10th Street SE to accommodate two-way traffic.

C, DIVERT TRAFFIC TO 6th or 7TH STREET SE TO ACCESS OKANAGAN AVENUE E

The 6th and 7th Street SE access to Okanagan Avenue E have sight lines in both directions that meet the required design standards. These intersections are options to consider as the primary access intersections to the proposed development. The disadvantage of this option is that the routing of traffic via 1st, 2^{nd_n} or 4th Avenue SE is not direct, creating a slightly longer travel route through an existing residential neighborhood. To make this option workable, it may be necessary to implement restrictions at the 10th and 11th Avenue SE in order to encourage motorists to use the safer 6th and 7th Street SE access to Okanagan Avenue E. Some motorists have a tendency to use the shortest route even though it may be less safe.

A capacity analysis has not been carried out, but it is not expected that the approximately 50 vehicles generated during the peak hours by the proposed development would cause any traffic delays or operating difficulties. Currently northbound traffic on 6th and 7th Avenue SE is controlled by a Stop Sign before entering Okanagan Avenue E.

details



It may be necessary to implement a one-way southbound operation on 11th Street SE in order to successfully divert traffic to an alternate access.

5.0 **Summary and Conclusions**

The intersection of 11th Street SE and Okanagan Avenue E is the most direct access to the proposed 44 unit residential development. The existing sight distances from the intersection to the west are less than the minimum values specified in the Geometric Design Guide for Canadlan Roads. As a result, vehicles emerging from the 11th Street stop sign may conflict with vehicles on Okanagan Avenue. While the options to make significant improvements are limited, shrub trimming, warning signs, and parking restrictions can improve the visibility and driver awareness of the intersection.

The traffic generated by the proposed development also has the options to access Okanagan Avenue E via 10th Street SE, 7th Street SE or 6th Street SE. 10th Street SE has marginally better sight lines than 11th Street SE, but sight distance improvements would also be required at this intersection to comply with the design guidelines. The 6th and 7th Street SE access have sight lines exceeding the recommended values, however the route to the proposed development is Indirect. The implementation of a one-way street system or the closure of the intersections at 10th St. and 11th St. may be required to enforce the diversion.

If 4th Avenue SE connects to 17th Street SE in the future, it would provide another viable access to the proposed development on 11th Street SE.

The level of safety at an intersection is a relative measure. No intersection can be absolutely "safe" or "unsafe". Certain characteristics can make an intersection more or less safe. Standards and guidelines are set to minimize risk and to establish a reasonable level of safety.

Given enough data and information it is possible to develop intersection collision prediction models. These models use the total traffic volume entering an intersection to predict collision occurrence. At the location under review, the addition of approximately 100 vehicles per day on 11th Street relative to the 6,500 vehicles that already travel on Okanagan Avenue. represents a relatively small increase in the measurable collision risk.



In summary it is recommended that:

- As a minimum, the shrub trimming, warning signs, and parking signs be implemented;
- The option of using 7th St. as an alternative entry point to areas south of Okanagan Ave be explored, including the implications to the existing local roads and methods of ensuring that traffic is diverted;
- 3. If continued growth is expected in this area, a long term strategy be developed to improve the geometry and sight lines at the 10th St. and 11th St. intersections, or to phase-out the use of these intersections as the traffic volumes on Okanagan Avenue E continue to increase. For further development to occur in this area a plan is required to improve the transportation network which may require significant expenditures to implement.

Refer to Section 4 for a more detailed discussion of alternatives and recommendations.

Please do not hesitate to contact us if you have any questions or comments. Thank you for considering Hamilton Associates.

Yours truly,

G.D. HAMILTON ASSOCIATES CONSULTING LTD.

per:

Albert J. Popoff P.Eng. Manager of Kelowna Office



From: Dave Cullen < DCullen@ctqconsultants.ca>

Sent: February 14, 2020 2:01 PM

To: Green Emerald Construction <office@greenemeraldinc.com>

Cc: Gary Out <grout01@hotmail.com>

Subject: RE: Seniors development 11th St, SE, Salmon Arm SHUSWAP VILLAGE

ITE Trip Generation Rates - 10th Edition

Description/JTE Code	Units								Expected Units	Total Generated		ed	Total Distribution of Generated			
		Weekday	AM		AM In	AN Out	PM In	PM Out		Dally	AM Hour	PM Hour	AM In	AM Out	PM In	PM Out
Senior Adult Housing-Detached 251	DU.	3,68	0,22	0.27	35%	65%	6156	39%	70,0	258	15	19	5	10	12	7
Senior Adul Housing- Altached 252	Occ.DU	3,44	0.19	0.23	35%	65%	60%	40%	40.0	138	8	9	3	5	G	4
Congregate Care Facility 253	Occ DU	2.15	0.08	0.17	61%	39%	56%	44%		0	0_	0	0	Ò	Ó	0
Congregate Care Facility 263	DU	2.02	0.00	0.17	69%	41%	55%	45%		0	0	0	0	0	0	0
Assisted Living 254	Occ. Beds	2.74	0.18	0.29	68%	32%	50%	50%	<u> </u>	0_	0	0	0	D	0	0
Assisted Living 254	Beds	2.68	0,14	0.22	65%	35%	14%	56%	<u> </u>	0	0	0	0	0	0	0
Assisted Living 254	Employees	3.93	NA	0.55	NA.	ΝΛ	43%	.57%		0	NA.	_0_	NA.	NA.	0	0
Continuing Care Religement Comm 255	Occ. Unio	2.50	0,15	0.20	65%	35%	40%	60%		0	0	0	O	0	0	0
									110	395	23	28	6	15	17	11

ITE Trip Generation Rates - 10th Edition

Description/ITE Code	Units	ITE Vehicle Trip Generation Rates						Expected Units	Total Generated			Total Distribution of Generated				
		Weekday	AM	PM	AM in	AM Out	PM In	PM Out		Dally	AM Hour	PM Hour	AM In	AM Out	PM In	PM Out
Senior Adul Housing-Delached 251	ດບ	3.68	0,22	0.27	35%	65%	61%	39%	350,0	1,288	77	95	27	60	58	37
Senior Adult Housing, Attached 252	Occ.OU	3.41	0.19	0.23	35%	65%	80%	40%		0	0	0	0	0	0	0
Congregate Care Facility 253	OccDXI	2.15	0.08	0.17	81%	39%	50%	41%		0	0	0	0	0	Q	0
Congregate Care Facility 253	บบ	2.02	0.06	0.17	59%	41%	55%	45%		_0_	0	0	0	0	0	0
Assisted Living 254	Occ. Beds	2.74	0.18	0.29	68%	32%	50%	50%		0	0_	0	0	0	0	0
Assisted Living 254	Beds	2.66	0.14	0.22	65%	35%	44%	56%		0	0	0	0	0	0	0
Assisted Living 254	Employees	3,93	NA	0.55	NA	NA	43%	57%		0	NA	0	NA	NΑ	0	0
Continuing Gare Refirement Comm 255	Occ. Unks	2.50	0.15	0.20	65%	35%	40%	60%		0	0	0	0	Ø	0	0
_	-								350	1,280	77	95	27	50	58	37

Gary the two spread sheet above show the trip generation as follows:

The first shows 70 detached senior homes and 40 attached senior homes with a total PM Peak hour trip generation of 28 vehicles, well be low the threshold of 100 pm peak hour trips for a full traffic study. The second show that 350 detached homes would generate close to the 100 trip threshold.

I have included the trip generation rates for other types of senior housing. All other types of senior housing generate fewer trips per unit then the adult housing noted above.

Hope this helps to get a handle on what the site could support from a traffic generation standpoint Please call if you have any questions

David D. Cuilen, P.Eng.


CTQ Consultants Ltd.

Tel: 250.979.1221 ext.120 Cel: 250.870-6525 246

Jeremy Ayotte MSc RPBio

180 Larch Hills, Salmon Arm BC, V1E 2Y4 Tel. 250-804-3513

Jeremy, Ayottera gmail.com



August 28, 2009

Corey Paiement
Director of Development Services
City of Salmon Arm
Box 40 Salmon Arm BC
V1E 4N2

Re: Application of the Riparian Areas Regulation and the Water Act to a water course flowing through property at 70 and 210 11 Street SE.

The following is a summary of a field assessment and a review of regulations and relevant documents on behalf of the city of Salmon Arm during the week of August 25-31, 2009.

- A) Previous assessments of this water course suggest the source of water is city storm water, however the volume of water flowing through the water course at the time of this assessment (late August of a particularly dry summer) suggests that the water course is partially spring fed or that city water lines are potentially leaking upstream.
- B) If further confirmation of the source and history of this water course is required, an assessment by a professional hydrologist would be appropriate.
- C) Regardless of the source of the water above the subject property, the water course in question eventually drains into a fish-bearing system (Shuswap Lake) and consequently meets the criteria defining a "stream" in the Riparian Areas Regulation (given authority under the Fish Protection Act, S.B.C. 1997, c.21, ss.12, 13 (1) and 37 (2). Any development on this property therefore must meet the provisions of the Riparian Areas Regulation (effective March 31, 2005).
- D) Using standard methods prescribed by the Detailed Assessment of the Riparian Areas Regulation, the average channel width for this water course is 1.7 m, with an average slope of 9.5 %. Based on these measurements, the channel type is a riffle-pool, and the resulting streamside protection and enhancement area (SPEA) would be set at 10 m horizontal distance out from the high water mark on each side of the water course.
- E) A previous assessment alluded to an option available to the property owners to enclose the water course in a pipe through the subject property. Given the well-developed and relatively

undisturbed riparian vegetation along this water course (Fig. 1), an application for Approval under Section 9 of the Water Act (Works In and About a Stream) to enclose the water course in an underground pipe would likely meet with considerable resistance from federal and provincial regulatory agencies (e.g., Fisheries and Oceans Canada, and Ministry of Environment). The current exposure that this water course has to functioning riparian vegetation provides a source of nutrients (derived from insect drop and woody debris) that flows downstream to a known fish bearing system.

F) Given that there is definitely storm water flow in this water course, and that the surface exposure through the subject property provides a net benefit to downstream fish habitat, regulatory agencies may be flexible with RAR provisions in order to support a proposal to maintain this water course above surface. The following excerpt is from the Riparian Areas Regulation Assessment Methodology Manual (Version 3.3, April 2006):

1.4.3 Day-lighting of Streams

There is interest in some urban areas to open up culverted and buried stream channels and bring them back above ground. Having to meet RAR standards on a day-lighting project where there is often limited room to reestablish the stream channel could cause many day-lighting projects to be discarded. In this regard, MOE and DFO staff are able to negotiate specific riparian protection standards to enable these positive projects to proceed.

Discussions between the property owner and regulatory agencies may benefit from consideration of the option to maintain the water course in its present channel and design the proposed development to minimize potential disturbance outside of a reduced set back that where possible, allows for the retention of the most biologically important features of the site - the diverse, mature overstory riparian vegetation.

As referenced to RAR methodology manual, day-lighting of streams in urban areas is growing across North America. This growth is driven mainly by the positive effects on property value. This site is rare in an urban setting and given appropriate design and planning, the natural features that exist on this property can become marketable.





Jeremy Ayotte MSc RPBio



Figure 1. Examples of well-developed and relatively undisturbed riparian vegetation along the water course through the subject property at 70 and 210 11 Street SE. Overstory is dominated by Maple, Douglas fir, Birch, and Western red cedar..



File: R3-3005900

January 17, 2017

Via Email: info@valhallaconsulting.ca

Matthew Davidson Valhalla Bryironmental Consulting Inc. 11510 Upper Summit Drive Coldstream, British Columbia V1B 2B4

Re: Section 11 Water Sustainability Act Application "Changes In and About a Stream"

- Storm Sewer Outfalls - Construction / Maintenance - Storm system in Salmon Arm

Staff with the Ecosystems Section of the Ministry of Forests, Lands and Natural Resource Operations have reviewed the above mentioned authorized change application. A Section 11 *Water Sustainability Act* Change Approval is not required for the proposed work as long as the work is done in accordance with BC Regulation 36/2016—Part 3.

As per section 38 (1) A person proposing to make an authorized change, other than an authorized change described in Section 39 (1) (0) to (s), (2) and (5), must

- (a) Provide a notice, signed by the person or the person's agent, to a habitat officer of the particulars of the proposal at least 45 days before beginning the authorized change, and
- (b) Obtain from a habitat officer a statement of the Terms and Conditions described in section 44 (2) [protection of aquatic ecosystems] on which the authorized change can proceed.

The terms and conditions you must follow for your works are outlined here:

http://www2.gov.bc.ca/assets/gov/environment/air-land-water/water/water-rights/terms and conditions for cias th ok 2016.pdf

It is the proponent's responsibility to ensure their activities are in compliance with all legislation, including the *Fisheries Act*, as well as with local government bylaws and regulations.

If you have further questions please contact the undersigned at 250-371-6219.

Yours truly,

Mark Phillpotts

Ecosystems Biologist



File R3-3005900

March 14, 2017

Via Email: info@valhallaconsulting.ca

Matthew Davidson Valhalla Environmental Consulting Inc. 11510 Upper Summit Drive Coldstream, British Columbia V1B 2B4

Re: File R3-3005900 Section 11 Water Sustainability Act Notification Letter for Construction – Maintenance of a Stormwater Pipe System on an Unnamed Watercourse in Salmon Arm

Dear Matthew,

After reviewing additional information received regarding the unnamed watercourse on or near 70 and 210 11th Street SE Salmon Arm, the Ministry of Forests Lands and Natural Resource Operations (FLNRO) is rescinding its authorized change under Part 3 of the Water Sustainability Act Regulations. An assessment of the watercourse which was not included in your authorized change notification to Front Counter British Columbia claims the watercourse is likely a natural stream. The assessment also states that the Riparian Areas Regulation (RAR) would apply to this stream. Once a subdivision application is submitted by the proponent, RAR would be triggered and the required RAR assessment would be based on the current state of the property.

FLNRO does not support extensive culverting of natural drainages. Due to the conflicting information mentioned above, FLNRO will take a precautionary approach and at this time considers the watercourse in question to be a natural stream.

To move forward FLNRO suggests the proponent adopt one of the following options;

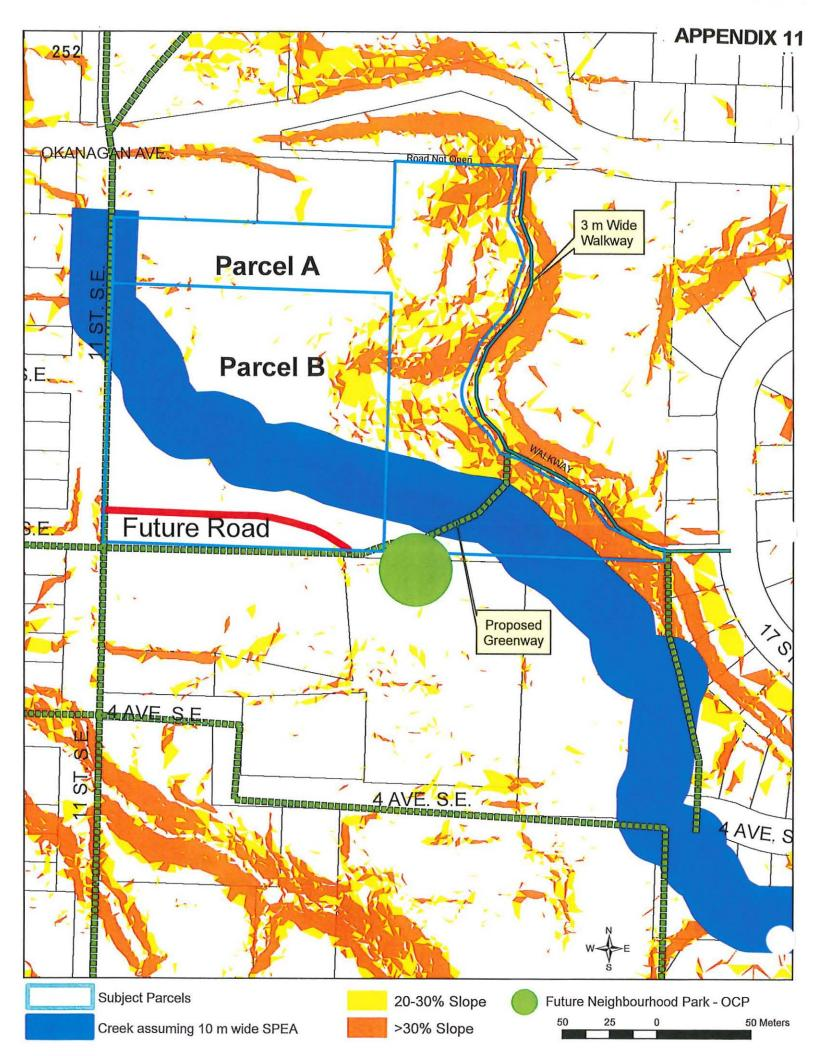
- Hire a qualified professional hydrologist to determine if the watercourse in question is a natural stream or exclusively stormwater collection flow. If a hydrologist determines the watercourse has no natural water input, FLNRO would allow the watercourse to be culverted.
- 2. Proceed with development of the property while following a Riparian Areas Regulation assessment report prepared by a qualified professional. FLNRO

- contends there are social and environmental benefits from the watercourse and recommends retaining the streamside protection and enhancement area identified from a RAR assessment.
- 3. Proceed with development of the property while following a Riparian Areas Regulation assessment prepared by a qualified professional and apply to realign the watercourse to minimize interference to subdivided lots.

Please advise how you would like to proceed at your earliest convenience by contacting the undersigned at 250-371-6219

Sincerely,

Mark Phillpotts Ecosystems Biologist



Arsenault Environmental Consulting Ltd.

21 January 2020

Proposal No. 19-34

Gary Out (gary@65plusliving.com) International Seniors Community Inc. 577 Palmerston Avenue, Toronto, ON, M6G 2P6

SCOPE OF WORK AND COST ESTIMATE FOR ENVIRONMENTAL SERVICES RELATED TO ENVIRONMENTAL PLANNING FOR A STREAM POTENTIALLY EFFECTED BY SUBDIVISION AND HOUSE CONSTRUCTION THROUGH LOT 210, 11TH STREET, SALMON ARM, BC

Dear Gary,

As per our discussion today regarding work scope and project staging, Arsenault Environmental Consulting Ltd. (Arsenault) is pleased to provide the following *revised proposal* for environmental planning services to International Seniors Community Inc. (the Client). This revision is partly based on the results of a meeting and site visit conducted during 08 January 2020. The services specifically relate to conducting an assessment of a small drainage that presently passes diagonally through Plan B4487, Lot 210, and beside Lot 70, 11th Street SE, Salmon Arm, BC (the Property).

Arsenault has over 27 years of environmental consulting experience, 21 years of consulting experience in the Shuswap region, and has direct experience in Salmon Arm.

1.0 PROJECT UNDERSTANDING

Arsenault understands that the work proposed by the Client is to subdivide lots 70 and 210 of Plan B4487 (the Property) and potentially realign or culvert the lower portion of a stream. City of Salmon Arm mapping indicates that a stream bisects Lot 210. Our Property visit confirmed the presence of a stream. Local residents indicated to Arsenault that drainage has been altered upstream of the Property and that what used to be an ephemeral stream now flows year-round. Arsenault discussed the potential to realign portions of the drainage with Kevin Pearson, Director of Planning at the City of Salmon Arm on 20 September 2017. Mr. Pearson was aware of the history of the property. He stated that the City considers the drainage a stream, which



would require a Riparian Areas Regulation (RAR) assessment. He agreed with the concept of stream realignment, with enhancement and retention of trees as much as possible, under provincial permission. The City would be a referral agent for an application to the province. Once the lower portion of the drainage is approved to be realigned, a subdivision application can be made, triggering the need for a RAR assessment of the new stream alignment. General buffer distances can be worked into the development plan.

An application to subdivide property containing environmentally sensitive features triggers the requirement for a development permit (K. Pearson, pers. comm., 2017). A RAR assessment report would be required to support a subdivision application. Although the drainage is not mapped as a stream on Map 5.2 from the Salmon Arm Official Community Plan, a note on the map indicates that inventory is incomplete.

The following sections outline the scope of work for Arsenault to complete these tasks.

Task 1 - Environmental Assessment of Property

An environmental assessment will layout environmental constraints and opportunities on the Property. This includes valuable tree clusters, wildlife corridors, aesthetic views, and riparian buffers. Information collected during this task can be used for environmental planning throughout the duration of the project.

A RAR report may be required to support the subdivision application. The RAR assessment would be conducted on the existing stream alignment. A report will be submitted to the client. Arsenault would require copies of other RAR assessments completed for the Property. These will help to keep the RAR assessment cost down. This preliminary RAR assessment report would not be submitted to the Province unless stream realignment turns out to not be a desired option. A call will be made to the Province to inquire about the feasibility of realignment of part of the drainage.

If the Client wishes to realign the stream to allow for housing development on the lower portion of Lot 210, a Change Order approval from the Ministry of Forests, Lands and Natural Resource Operation and Rural Development (FLNRO&RD) under Regulation 39(1) of the *Water Sustainability Act* (WSA) will be required. Details will be required on the present stream including where the stream flow used to originate, and on the overall riparian values in the existing and potential new alignment.

The project biologist, and an assistant, would visit the Property over one day to map and record ecosystem and species data, including significant tree clusters and steep slopes. Data will be collected with a hand-held mapping-grade GPS. The assessment would include documentation of the riparian habitat, including selection of an appropriate alignment for sections of the stream. A meeting to discuss the new alignment with the Client would be beneficial.

Task 1 would provide the information required to decide whether realignment of a portion of the stream changes the feasibility of your project. If the Client decides that realignment of a portion of the stream is required, Arsenault can provide the following tasks to get you through the permitting and construction stages. The RAR report would then be updated, and submitted to the Province, after the stream has been realigned (see Task 7).

Task 2 - Realignment and Environmental Management Plan

The information obtained from this assessment will be incorporated in an environmental management plan (EMP) report that will be required to gain approval from FLNRO&RD. The plan will be presented as a concept with sufficient detail for approvals. Ponds will be considered as potential desirable features in the design to retain post-development flows equivalent to predevelopment flows. The Client will be consulted on the design.

The report will provide a project description, stream realignment justification (to be provided by Client), assessment methods, effects assessment, mitigation measures, planting and enhancement designs, and a conclusion on whether the project would result in harm to aquatic habitat and a net loss or gain in environmental values.

The EMP report will also include conceptual designs for offsets and trade-offs for Environmentally Sensitive Area (ESA) encroachment (including tree clusters). GIS maps will be provided that will show ESAs and enhancement areas. A detailed topographic survey of the existing stream and the potential realignment route will be required from the Client.

Task 3 -WSA Permit Application

Changing the path of a stream will require approval from the Water Management Division at the Ministry of FLNRO&RD. Arsenault will prepare and submit a WSA Change Order application on your behalf. The Client will need to provide a letter of permission in order for Arsenault to act on your behalf. The Client will also need to provide a \$250 permit fee (not included in budget estimate) to FrontCounter BC.

Task 4 – Permit Facilitation, Meetings and Project Management

Task 4 provides time for permit facilitation, meetings, and project management. Arsenault will meet with FLNRO staff from Kamloops at the Property and follow up with phone calls and emails, if required. Arsenault assumes that one meeting will be required with the Client and potentially one with City staff. In addition, there are likely to be numerous phone calls and emails to the Client, FLNRO&RD, as well as to the City.

Project management bridges all tasks and is an important part of getting a project done on time and within budget. Arsenault will communicate budget and timelines with the Client on a monthly basis, at time of invoicing or sooner.

Task 5 - Environmental Monitoring of Realignment

Environmental monitoring will be a requirement from the Province and City during construction of the new stream channel and potentially during construction of the sub-division, especially during diversion of water out of the existing channel. Salvage may be required if aquatic species could perish during drying out of the existing channel. Effort for monitoring cannot be estimated at this time. Arsenault will be pleased to provide a detailed cost estimate for monitoring, and maybe even construction supervision, after the WSA permit is received. As a rough estimate for budgeting one should allow for \$13,700 for environmental services during construction.

Task 6 – RAR Update and Environmental Compliance Monitoring

An uploaded RAR and monitoring are general requirements of Development Permits and recommendations for an appropriate monitoring program are required in the RAR report. The

RAR report will be updated with the new stream alignment section and setbacks overlaid with the Client's development plan. The RAR report then has to be uploaded on the Provincial RAR Registry. Once the RAR is accepted by the Province, the City can issue their development permit. Monthly monitoring during construction, a post-construction visit, and a one-year post construction visit are required under the RAR legislation. Allow \$4,500 for an estimated budget.

2.0 COST ESTIMATE

Arsenault's charges associated with the Project will be on a time and expenses basis in accordance with the terms and conditions described in the attached Consulting Agreement, which along with this proposal would form the contract for this cost for completing tasks 1 to 3 of the scope of work outline. Project management and permit facilitation could cost about \$ environmental services during construction to cover streamonitoring. The RAR assessment conditions and the project will be on a time and expenses basis in accordance with the attached Consulting Agreement, which along with this proposal would form the contract for this cost and the project will be on a time and expenses basis in accordance with the attached Consulting Agreement, which along with this proposal would form the contract for this cost about \$ environmental services during construction to cover streamonitoring.

realigned and is estimated a fincluding RAR monitoring). Arsenault expects that channel measurements will be taken from the as-built designs of the new stream channel, or during environmental monitoring of the realignment. A cost estimate breakdown is provided in Table 1 below. A detailed fee schedule can be provided at the Client's request.

Table 1: Cost Estimate for QEP and Project Management Services

Task Description	Fees	Equipment and Disbursements	Subtotal
Task 1 – Inventory and Preliminary Environmental Assessment Report			-
Task 2 – Stream Relocation and Environmental Management Plan		^.	
Task 3 – WSA Permit Application			
Sub Total			
Task 4 – Permit Facilitation, Meetings and Project Management			
Task 5 – Monitoring of Realignment			
Task 6 – RAR Update and Post-construction Monitoring	i		
*Tax not included. Disbursements includes 10% fee. Costs for tasks 5	−. ai		
and at Client's request.	1		
A 60% retainer of tasks 1 to 3 will be required.			
and the same of th	!		

Assumptions

- Arsenault assumes that the Client will commence with this scope of work within twomonths. This work scope and cost estimate is valid for 60 days.
- Construction-related service cost estimates are rough estimates in this work program.
- The RAR re-assessment and monitoring (Task 6) will be required once the stream has been relocated, and is provided for budgeting purposes. Arsenault assumes that the

RAR re-assessment, and notification to the Province via the RAR Notification System, may be required prior to issuance of a development permit.

• The Client will provide digital base mapping of the Property with property boundaries and easements, etc.

3.0 SCHEDULE

Arsenault will commence with tasks 1 and 2 upon receiving the signed Consulting Agreement and retainer. We would expect to have Task 1 completed within three weeks and tasks 2 and 3 completed within 10 weeks after receipt of the signed contract. WSA permit approvals can take about 120 days to process, depending upon the complexity of the project.

4.0 CLOSURE

We trust the information contained in this proposal meets your requirements at this time. Should you wish to proceed with this work, please sign and return the Consulting Agreement. A retainer of \$4,500 will be required. If you have any questions, please call the undersigned at 250-300-9206.

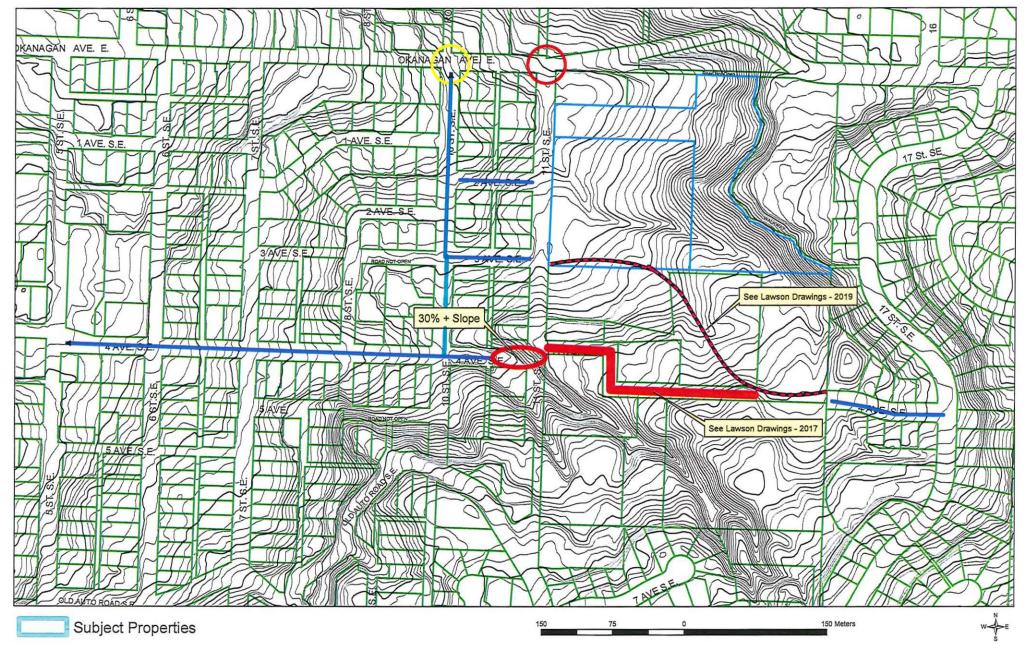
Regards,

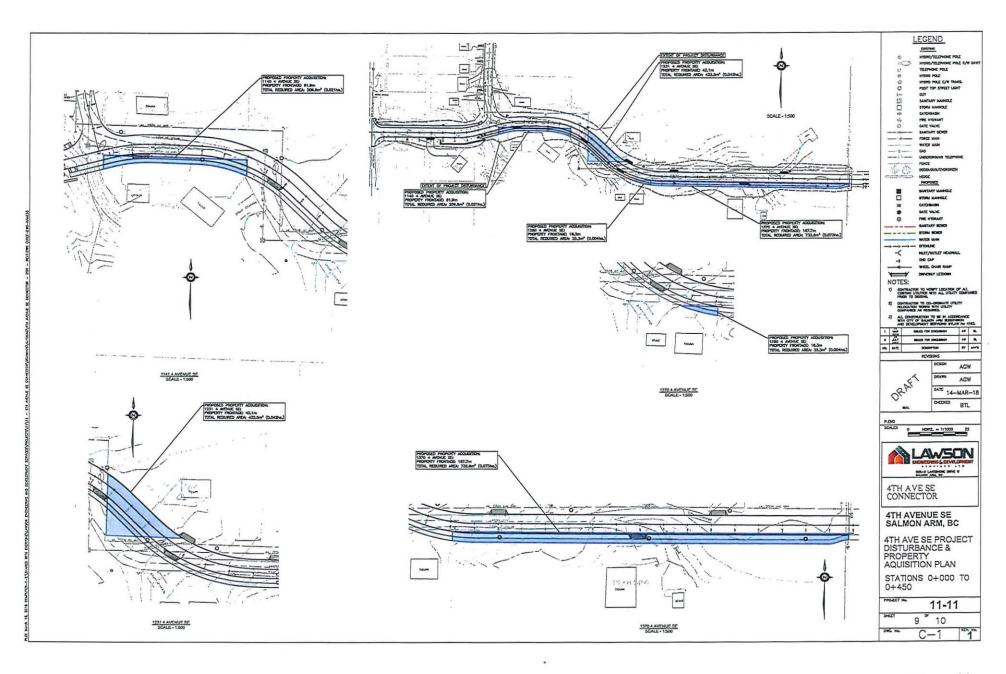
Darryl Arsenault, M.Sc., R.P. Bio. Senior Fisheries Biologist

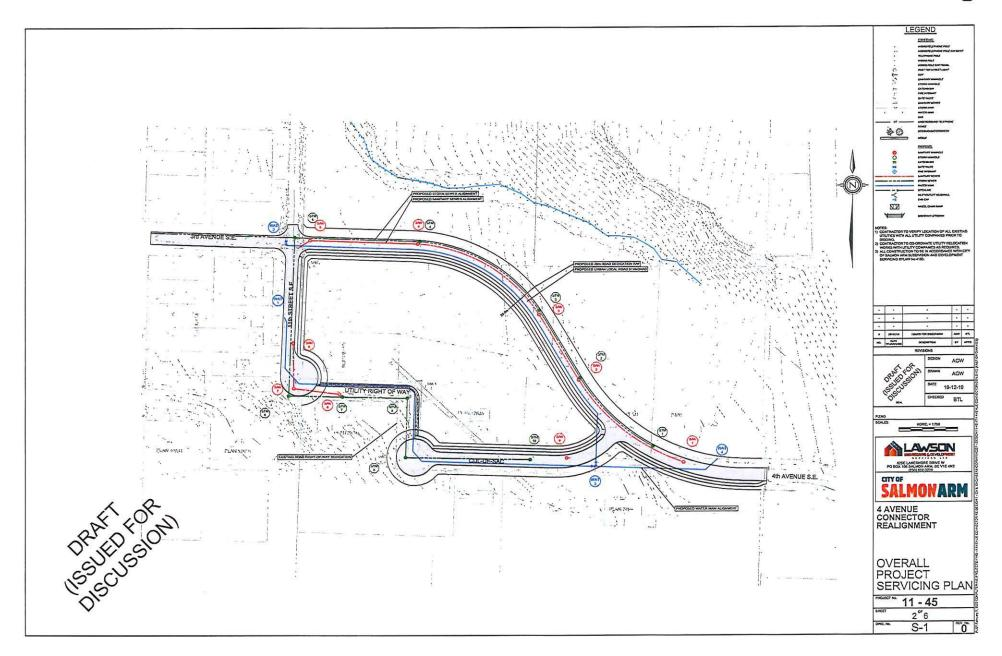
Attachments: Consulting Agreement

APPENDIX 13

258









Memorandum from the Engineering and Public Works Department

TO:

Kevin Pearson, Director of Development Services

DATE:

29 April 2020

PREPARED BY:

Chris Moore, Engineering Assistant

OWNER:

604895 BC Ltd. 1860 - 20th St SE, Salmon Arm, BC, V1E 4N2

APPLICANT:

Green Emerald Construction/ Gary Arsenault

SUBJECT: LEGAL:

ZONING AMENDMENT APPLICATION FILE NO. ZON-1171

Lot 1 Section 13 Township 20 Range 10 W6M KDYD Plan KAP54150

AND That Part of Lot 1 Shown on Plan B4487; Section 13 Township 20

Range 10 W6M KDYD Plan 1521

CIVIC:

70 - Street SE and 210 - 11 Street SE

Further to your referral dated 28 February 2020, we provide the following servicing information.

At rezoning stage, the owner shall provide the City with a Road Reserve for 4 Avenue SE, on the subject property's southern boundary. The Road Reserve will be up to 20m width, aligning with existing 3 Avenue SE (extent to be confirmed by a BCLS). The City will pay fair market value for the Road Reserve.

As a condition of rezoning the Owner / Developer shall undertake an updated Traffic Impact Assessment (TIA). This shall include a Traffic Generation Analysis based on the highest and best use for the proposed zoning. Recommendations from the updated TIA may result in additional road improvement requirements. Prior to completion of rezoning a covenant shall be registered on title specifying that the requirements of the TIA are to be fulfilled prior to any further development.

The following comments and servicing requirements are not conditions for Rezoning; however, these comments are provided as a courtesy in advance of any development proceeding to the next stages:

General:

- 1. Full municipal services are required as noted herein. Owner / Developer to comply fully with the requirements of the Subdivision and Development Services Bylaw No 4163. Notwithstanding the comments contained in this referral, it is the applicant's responsibility to ensure these standards are met.
- 2. Comments provided below reflect the best available information. Detailed engineering data, or other information not available at this time, may change the contents of these comments.
- 3. Properties shall have all necessary public infrastructure installed to ensure properties can be serviced with underground electrical and telecommunication wiring upon development.
- 4. Property under the control and jurisdiction of the municipality shall be reinstated to City satisfaction.
- 5. Owner / Developer will be responsible for all costs incurred by the City of Salmon Arm during construction and inspections. This amount may be required prior to construction. Contact City Engineering Department for further clarification.

ZONING AMENDMENT APPLICATION FILE NO. ZON-1171 29 April 2020

Page 2

- 6. Erosion and Sediment Control measures will be required prior to the commencement of construction. ESC plans to be approved by the City of Salmon Arm.
- 7. At the time of subdivision the applicant will be required to submit for City review and approval a detailed site servicing / lot grading plan for all on-site (private) work. This plan will show such items as parking lot design, underground utility locations, pipe sizes, pipe elevations, pipe grades, catchbasin(s), control/containment of surface water, contours (as required), lot/corner elevations, impact on adjacent properties, etc.
- 8. For the off-site improvements at the time of development the applicant will be required to submit for City review and approval detailed engineered plans for all off-site construction work. These plans must be prepared by a qualified engineer. As a condition of subdivision approval, the applicant will be required to deposit with the City funds equaling 125% of the estimated cost for all off-site construction work.

Roads / Access:

- 1. The limitations of the Okanagan Avenue East /11 Street SE intersection are documented in the Hamilton Associates Traffic Review dated April 2, 2003. However, this report did not include a full Traffic Generation Analysis and an updated Traffic Impact Assessment (TIA) will be required. The TIA shall include a Traffic Generation Analysis based on the highest and best use for the proposed zoning and the recommendations from the updated TIA may result in additional road improvement requirements.
- 11 Street SE, on the subject property's western boundary, is designated as an Urban Local Road standard, requiring 20.0m road dedication (10.0m on either side of road centerline). Available records indicate that no additional road dedication is required (to be confirmed by a BCLS).
- 3. 11 Street SE is currently constructed to an Interim Local Paved Road standard. Upgrading to an Urban Local Road Standard is required, in accordance with Specification Drawing No. RD-2. Upgrading may include, but is not limited to, road widening and construction, curb & gutter, sidewalk, boulevard construction, street lighting, fire hydrants, street drainage and underground hydro and telecommunications. Owner / Developer is responsible for all associated costs.
- 4. An undeveloped portion of Okanagan Avenue SE, on the subject property's northern boundary is designated as an Urban Collector Road standard, requiring 20.0m road dedication (10.0m on either side of road centerline). Available records indicate that no additional road dedication is required (to be confirmed by a BCLS). No vehicle access will be permitted to the Okanagan Avenue SE frontage and a covenant to this effect should be registered on title. No upgrades are required at this time.
- 5. 4 Avenue SE, on the subject property's southern boundary is designated as a Urban Local Road. Upgrading to an Urban Local Road Standard is required, in accordance with Specification Drawing No. RD-2. As this work is considered premature, the developer will be required to pay to the City a cash in lieu payment, equivalent to the cost of construction of 50% of 4 Avenue SE along the subject property's frontage prior to development. Construction costs shall include, but not be limited to, road widening and construction, curb & gutter.

ZONING AMENDMENT APPLICATION FILE NO. ZON-1171

29 April 2020

Page 3

- sidewalk, boulevard construction, street lighting, fire hydrants, street drainage and hydro and telecommunications. Owner / Developer is responsible for all associated costs.
- 6. Owner / Developer is responsible for ensuring all boulevards and driveways are graded at 2.0% towards the existing roadway. Drainage course shall not be located within boulevard.
- 7. A trail connection is required to be dedicated and constructed as shown in the OCP Bylaw No. 4000. Dedication shall be a minimum of 3.0m wide. Trails to be constructed as per Specification Drawings Nos. CGS 8 -10.
- 8. Internal roadways are to be a minimum of 7.3m measured from face of curb. Truck turning movements shall be properly analysed to ensure internal road network will allow emergency and service vehicle access.

Water:

- The subject property fronts a 200mm diameter Zone 2 watermain on Okanagan Avenue SE and 150mm on 11 Street SE. Upgrading of the 150mm diameter watermain on 11 Avenue SE to 200mm along the subject property's frontage will be required. All internal mains to be looped. A stub has been previously been installed on the 200mm watermain on Okanagan Avenue SE for use by proposed development.
- 2. Since the section of watermain on 11 Avenue SE from the subject property to Okanagan Avenue will remain undersized, the Owner / Developer's authorized engineer is to complete a flow test on the closest fire hydrant to confirm that this existing watermain is adequately sized to provide fire flows in accordance with the requirements of the Subdivision and Development Servicing Bylaw No 4163. If the existing watermain has insufficient capacity to meet the required fire flow, the Owner / Developer will be required to upgrade this section of watermain to 200mm also.
- Records indicate that 70 & 210 11 Street SE are serviced from the 150mm diameter watermain on 11 Street SE by services of unknown size. All existing inadequate / unused services must be abandoned at the main. Owner / Developer is responsible for all associated costs.
- 4. The proposed development is to be serviced by single metered water service connection (as per Specification Drawing No. W-11), adequately sized to satisfy the proposed. Water meter will be supplied by the City at the time of building permit, at the Owner / Developer's cost. Owner / Developer is responsible for all associated costs.
- 5. The subject property is in an area with sufficient fire flows and pressures according to the 2011 Water Study (OD&K 2012).
- 6. Fire protection requirements to be confirmed with the Building Department and Fire Department.
- 7. Fire hydrant installation will be required. Owner / Developer's engineer shall review the site to ensure placement of fire hydrants meet the medium / high density spacing requirements of 90 meters.

ZONING AMENDMENT APPLICATION FILE NO. ZON-117129 April 2020 Page 4

Sanitary:

- 1. The subject property is at the easterly termination of a 200mm diameter sanitary main on 11 Street SE. No upgrades are anticipated at this time.
- 2. The proposed development is to be serviced by a single sanitary service connection adequately sized (minimum 100mm diameter) to satisfy the servicing requirements of the development. Owner / Developer is responsible for all associated costs.
- 3. Records indicate that the 70 & 210 11 Street SE are serviced by 100mm services from the sanitary sewer on 11 Street SE. All existing inadequate/unused services must be abandoned at the main. Owner / Developer is responsible for all associated costs.
- 4. Developer to extend sanitary main internally as well as extending the sanitary mains in such a manner as to be provide servicing for properties to the south-east. Sanitary mains shall be sized with capacity for external post development flows. Developer would be entitled to register a Latecomer's Agreement to recoup costs should any over sizing be required.
- 5. The City Sanitary Sewer Master Plan (2016) indicates that the downstream sanitary system has capacity concerns. Owner / Developer's engineer is required to prove that there is sufficient downstream capacity within the existing City Sanitary Sewer System to receive the proposed discharge from the development or external improvements may be required prior to development proceeding.

Drainage:

- 1. The subject property fronts a 450mm diameter storm sewer on its northern interior boundary, located within a 3m right-of-way. No upgrades are anticipated at this time; however, a 3m right-of-way shall be provided to increase total right-of-way width to 6m.
- 2. An Integrated Stormwater Management Plan (ISMP) conforming to the requirements of the Subdivision and Development Servicing Bylaw No. 4163, Schedule B, Part 1, Section 7 shall be provided.
- 3. Where onsite disposal of stormwater is recommended by the ISMP, an "Alternative Stormwater System" shall be provided in accordance with Section 7.2.
- 4. Where discharge into the Municipal Stormwater Collection System is recommended by the ISMP, this shall be in accordance with Section 7.3. The proposed lots shall be serviced each by a single storm service connection adequately sized (minimum 150mm) to satisfy the servicing requirements of the development. There are known capacity issues downstream of the development. Owner / Developer's engineer is required to prove that there is sufficient downstream capacity within the existing City Storm System to receive the proposed discharge from the development. All existing inadequate / unused services must be abandoned at the main. Owner / Developer is responsible for all associated costs.
- Storm infrastructure should be sized with capacity for external post-development flows. Developer would be entitled to register a Latecomer's Agreement to recoup costs should any over sizing be required.

ZONING AMENDMENT APPLICATION FILE NO. ZON-1171

29 April 2020

Page 5

- 6. Extension of the storm sewer along 11 Street SE will be required to provide street drainage to the frontage of the subject property, to the 4 Avenue SE connector and to the re-routed overland storm drainage. Storm sewer shall be sized with capacity for external post development flows. Developer would be entitled to register a Latecomer's Agreement to recoup costs should any over sizing be required.
- 7. The subject properties are crossed by a watercourse that is subject to Riparian Area Regulations. Subject to all necessary approvals including but not limited to QEP and FLNRO approvals, the Engineering Department would not object to the re-routing of the watercourse and piping of the stormwater within any City roadways.
- 8. Natural drainage course shall be subject to 7.16.6 of the SDSB No. 4163.

Geotechnical:

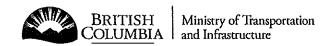
1. A geotechnical report in accordance with the Engineering Departments Geotechnical Study Terms of Reference for: Category A (Building Foundation Design), Category B (Pavement Structural Design), Category C (Landslide Assessment), is required.

Chris Moore

Engineering Assistant

Jenn Wilson P.Eng., LEED ® AP

City Engineer



DEVELOPMENT SERVICES PRELIMINARY BYLAW COMMUNICATION

Your File #: ZON-1171 eDAS File #: 2020-01068 Date: Apr/15/2020

City of Salmon Arm Development Services 500 2nd Avenue NE PO Box 40 Salmon Arm, BC V1E 4N2 Canada

Attention: City of Salmon Arm, Development Services

Re: Proposed Bylaw 4378 for:

LOT 1 SECTION 13 TOWNSHIP 20 RANGE 10 W6M KDYD PLAN KAP54150 THAT PART OF LOT 1 SHOWN ON PLAN B4487; SECTION 13 TOWNSHIP

20 RANGE 10 W6M KDYD PLAN 1521

210 11 Street SE 70 11 Street SE

Preliminary Approval is granted for the rezoning for one year pursuant to section 52(3)(a) of the *Transportation Act*.

If you have any questions please feel free to call Tara Knight at (250) 833-3374. Yours truly,

Tara Knight

Development Officer

Local District Address

Salmon Arm Area Office

Bag 100 850C 16th Street NE Salmon Arm, BC V1E 4S4 Canada

Phone: (250) 712-3660 Fax: (250) 833-3380

From: noreply@civicplus.com <noreply@civicplus.com>

Sent: Sunday, June 14, 2020 9:14 PM

To: Alan Harrison Chad Eliason Debbie Cannon Kevin Flynn Louise Wallace-Richmond Sylvia Lindgren Tim

Lavery Carl Bannister Erin Jackson

Subject: Online Form Submittal: Mayor and Council

Mayor and (Council
-------------	---------

irst Name	Shannon
ast Name	Hecker
Address:	
Return email address:	t.
Subject:	11th Street SE proposed rezoning application
Body	To Mayor and Council,
	As a resident on 11th Street SE, I am aware that there is an application before council to rezone and develop the land currently zoned R-1 low density(30, 70, 210) to R-4 high density.
	It is my understanding that the developer has indicated that there is support from neighbourhood residents in favour of the rezoning and the development. This is not the case for all residents. I am against rezoning. The artist rendering of Shuswap Village that I saw in December 2019, which the developer and the Vancouver Resource Society proposed to citizens, in no way resembles what is currently proposed to Council. The rendering may have misled the publics understanding of the development.
	In theory, it would be an innovative idea to have a "live in place" eco village for seniors. In reality, this is the wrong land for this to happen. There are no easy walking paths for walkers to the downtown core,

therefore, seniors would likely have to drive, which would

increase automobile traffic on Okanagan Ave and the proposed route down 3rd avenue.

Living through a pandemic has cities all around the world reconsidering urban planning and zoning applications by developers for higher density. What we have learned from months of isolation, is that we need more green space, not less. Thriving, connected neighbourhoods with easy access to streams, forests and pathways require less density, not more.

The City of Salmon Arm has the opportunity to continue to act on its Green Ways Strategy to preserve and protect green space, support corridors for ecological connectivity and provide healthy transportation routes.

To be clear, I am not opposed to development. My main concerns and reasons for opposing R-4 zoning:

- -Protecting the Riparian Zone: There is an existing stream that needs protection from being directed underground.
- -Transportation considerations that will alter this already thriving and connected downtown neighbourhood.
- -Lessons learned from Covid-19 outbreak: Nature heals. We need less density, not more.
- -Soil sensitivity issues

Thank you for your consideration,

Shannon Hecker

Would you like a response:

Yes

Disclaimer

Written and email correspondence addressed to Mayor and Council may become public documents once received by the City. Correspondence addressed to Mayor and Council is routinely published within the Correspondence Section of Regular Council Agendas.

From: noreply@civicplus.com <noreply@civicplus.com>

Sent: Sunday, June 14, 2020 9:29 PM

To: Alan Harrison Chad Eliason Debbie Cannon Kevin Flynn Louise Wallace-Richmond Sylvia Lindgren Tim

Lavery Carl Bannister Erin Jackson

Subject: Online Form Submittal: Mayor and Council

Mayor and Council

First Name	Mike and Laurie
Last Name	DeFelice
Address:	
Return email address:	
Subject:	R1 - R4 Zoning Application (Arsenault, Gary) / Shuswap Village
Body	June 14, 2020
	Dear Mayor Harrison and City Council
	Re: Proposed Rezoning Change from R1 to R4 (11th Street, S.E.)
	This has been a long established R1 Community and we chose this location for our home and it has been our home for 28 years. We love this area, the Community and the Forests that surround us that provide a green space that many other cities or towns would envy.
	The lay of this land is not condusive to high density living due to the steep slopes, the already identified Riperian designation and the soil sensitivity issues on said property as well as the traffic safety issues for all roads and access onto Okanagan Avenue. The increase in driver's making their way downtown

would make for a myriad of twists and turns with some drivers either trying to access Okanagan from all streets below and/or off 11th Street, S.E. putting lives, and families with children, at risk. We live on a hill and for that fact, the issues are vast.

We are writing to advise that we do not support the proposed rezoning application from R1 to R4 on 11th Street, S.E. through Land Developer, Gary Arsenault whom will be addressing the Planning Committee on June 15th. For many of us, we would hope this does not go past first or second reading. We believe that this area should remain R1 to be better suited for larger lots for single family dwellings with Park Space.

We would like to take this opportunity to have Council meet with the residents on 11th Street, S.E. to view the property and address their concerns and are open to coordinating this at any time

Thank you for your time and consideration.....

Respectfully,

Mike and Laurie DeFelice (250-803-1522 – Mike's Cell)

Would you like a response:

Yes

Disclaimer

Written and email correspondence addressed to Mayor and Council may become public documents once received by the City. Correspondence addressed to Mayor and Council is routinely published within the Correspondence Section of Regular Council Agendas.

Email not displaying correctly? View it in your browser.

From: noreply@civicplus.com <noreply@civicplus.com>

Sent: Sunday, June 14, 2020 9:36 PM

To: Alan Harrison Chad Eliason Debbie Cannon Kevin Flynn Louise Wallace-Richmond Sylvia Lindgren Tim

Lavery Carl Bannister Erin Jackson

Subject: Online Form Submittal: Mayor and Council

May	or	and	Council	

First Name	Janet
Last Name	Naylor
Address:	
Return email address:	
Subject:	Rezoning of property 70 and 210 11th St. SE
Body	Dear Mayor Harrison and City Council
	Lunderstand that at the Planning Committee meeting of June

I understand that at the Planning Committee meeting of June 15, Gary Arsenault will be giving a presentation on the development he envisions on 11th St. SE., advertised as Shuswap Village. I would like to state that I would like the zoning to remain R1. The whole area is single family residential. Any development needs to keep to the spirit of the area. People bought their properties here because of the area. In December, I wrote a list of questions about this development to you and received a very explanatory reply from Kevin Pearson. I also met separately with Mayor Harrison and Kevin Pearson. I felt that I was listened to and I understood more about the process. Thank you to both. My main concerns were that we keep the creek and maintain the look of the street, with all its trees. The development itself actually looked promising, if development had to happen. There were public meetings to show us what the company was thinking of building. I would say the response to the idea was positive. The conceptual drawings showed houses with space between them, a community building with various activities,

including a swimming pool, paths around the property, green space etc. The advertising is for bungalow style homes. We were told that this was just an artist's rendering, but it was certainly made to be appealing. I spoke against the site, not the idea, because I do not think this site is suitable for seniors. In the six months since then, I can't believe how different the proposal appears! It looks like there could be 120 units, some of which are three stories high. They are all crammed together and I no longer get that sense of openness or community. The developer is already assuming that the creek will be put into a drainage canal of some sort.

The developer has been talking with various people in the neighbourhood, and I feel that rumours are flying. We hear that the Septs and Mr. Cuisson have already sold their properties to the developer. We have heard that many people have signed a statement that they are totally in agreement with this proposal. How can that be, when we don't really know what the proposal is? Zelda, who lives at the corner of 4th and 11th, has felt very pressured to sell her property, or to give a right of way for the road. She was packing boxes in anticipation of having to move out by this summer. She is afraid she will be forced to move. Barb Hughes, who lives on the property, and has rented there for at least 45 years, hears very little first hand and has to rely on others to tell her what is happening. Where is the concern for these seniors? I understand the traffic needs are being addressed. But unless you live on this street, you can't truly understand that even opening up 3rd or 4th Ave. will not help the problem. People will try to go downtown using the intersection of 11th and Okanagan, which is a blind hill. We are talking of adding a considerable number of cars to an already dangerous corner. The other routes require going slightly out of the way, which people tend not to like to do. This development will put far too many cars on the street. And yes, seniors do drive a lot! I, like many of the people who attended the presentations in December, think the village idea sounds good. I really don't think this is the site. This site would be better suited to 20 big lots for single family homes, with a park area included. Personally, I feel that the developer is really not sure of what his final project is going to look like. If he receives R4 zoning, with the difference in plans we have seen in six months, what can we expect by the time building commences?

I understand we will have time to say our piece if this comes to a public hearing. My hope is that it will not pass the first two readings. Please feel free to come for a walk on our property, where the creek flows through on its way to the subject property.

Thank you, Jan Naylor

Would you like a response: Yes

Disclaimer

Written and email correspondence addressed to Mayor and Council may become public documents once received by the City. Correspondence addressed to Mayor and Council is routinely published within the Correspondence Section of Regular Council Agendas.

Email not displaying correctly? View it in your browser.

----Original Message----From: Debbie Beadle Sent: June-28-20 11:19 AM

To: Kathy Frese Cc: Alan Harrison

Subject: Development of 120 units on 11th Street SE

I would like to withdraw my support for this development as when the developer came to my home he misrepresented the facts. I have since found out new information and do not support this development.

Thank you Debbie Beadle 981 2 Ave SE Salmon Arm, BC July 2, 2020

To:

Mayor Alan Harrison and City Council

From: Pat Cheek

350 6th St SE, Salmon Arm, BC V1E 4E8

Dear Mayor Harrison and City Council,

I am writing with regard to the rezoning application from R1 to R4 of two properties located on 11th St SE, just south of Okanagan Ave. I am opposed to the rezoning of this property. The property is one of the last large pieces of environmentally sensitive areas within the boundaries of the City of Salmon Arm. It has a stream that runs through it that provides ideal fish habitat. I do not see any plan to maintain this riparian zone, rather the creek would be re-routed using overland drainage. The area also has a popular walking trail in it that I often use.

One of the reasons that I love to live in Salmon Arm is that is has natural areas within its boundaries that allow walking trails in forested areas that are easily accessed. This proposed development will severely compromise the environment in this area.

I am not in favour of the proposed road realignments on 3rd Ave SE, 4th Ave. SE and 10th St SE. In my opinion, 3rd Ave SE is wide enough for an alley, not for a road that would potentially be used by 100's of residents living at the proposed development. I would happily show you the width of 3rd Ave SE. I walk through this area on a daily basis, and I believe that the additional traffic that the proposed development will create will ruin this quiet neighbourhood.

I have also noted that the original application was for approximately 54 residences and it is now for 120 residences. This will negatively impact the surrounding neighbourhood by greatly increasing the amount of traffic on the local roads. I believe that there are other areas that are not as environmentally sensitive as this one that could be developed.

Thank you for listening to my concerns. I will see you at the public hearing on July 13th.

----Original Message----From: Jeremy Koecher Sent: July-02-20 1:34 PM To: Caylee Simmons

Subject: proposed development for 11th st se

Hello, my name is Jeremy, I live at 391 10th st se. I am a street below the proposed development. I have some concerns regarding this proposal which are; an increase in traffic in the surrounding neighbourhoods. The initial drawing and proposal that was shown to people to gain approval signatures was misleading and dishonest and in no way resembles what the current proposal looks like. The area that is being discussed is 10acres of trees and wild life habitat not to mention home to a creek. These woods are loved by everyone in the surrounding neighbourhoods and it would greatly impact the animals that live there and the people who live close by. We live in a day and age where we are taxed for everything, we have many medias talking about global warming and environmental issues, and i believe it is important that as a community we also do our part. I realize the land is privately owned but there should be some alternatives other than just clear cutting and development. Such as, sell to people who want to live on small acreages and only will cut down the necessary trees to do so, or allow the neighbourhood time to fund raise and try to raise the money to purchase the land. On my corner i regularly see deer, I have even had a couple moose on my street. This development could see 4th st extended to meet up with the street above, this would ruin some of the walking trails, and again affect the animals. Its important for us to speak up for the things that don't have a voice, and take responsibility in such chaotic times and not contribute to the issues that have created the global impacts we are seeing today. This of course is my opinion, and I hope that it will be heard and that we can come to an alternative course of action for this land, other than the current proposal. Thank you for taking the time to read this

From: Kevin Pearson

Sent: Sunday, July 5, 2020 10:11:29 PM

To: Vivian Morris

Subject: Re: 11th St Rezoning question

Hi Vivian,

It is a "stream" defined by the Provincial Riparian Area Protection Regulation. It cannot be altered (including piped) without MOE approval, and Council's approval of an Environmentally Sensitive Areas Development Permit.

The applicant knows this and so does the property owner. If rezoned he would then need to hire a Qualified Environmental Professional to come up with a detailed plan for alteration for review by the Province and City Council. Two branches of MOE would consider that submission.

If Council approves third reading of the Rezoning Bylaw, the property owner will need to register a Riparian Areas Covenant prohibiting any development or vegetation disturbance within 30 meters along both sides of the watercourse, stream, creek, ravine, drainage corridor (lots of names for this).

It remains to be seen if Council will approve third reading, and if they do, will the owner actually meet the condition of registering the covenant for interim or possibly longer term protection.

This is all mentioned in my staff report. There are quite a few other conditions for rezoning. More covenants restricting development on the entire property. I encourage people to review it for the facts. If you want to discuss, please let me know. I can call you.

Kevin

From: Vivian Morris

Sent: Sunday, July 5, 2020 3:56:30 PM

To: Kevin Pearson

Subject: 11th St Rezoning question

Kevin,

What research, study, and or plans are there for the year-round creek on the property in question? I am fine with a development as long as this creek is protected according to the riparian regulations but have heard talk of rerouting it into a pipe (big mistake), so am concerned.

Regards, Vivian Morris From: John Strong

Sent: July-06-20 9:37 AM **To:** Caylee Simmons

Subject: ZON-1171/Bylaw 4378

I have looked at the proposed development cited above and I wish to state my opposition to same. I live off of 17th St. S.E. and the green belt directly behind me is a primary source of enjoyment. There is wildlife in this area and from time to time we will see deer or even bear come up behind our home. The creek is close enough for us to hear it from our deck and this adds much to the ambience of our location. Any effort to redirect the flow of the creek puts this in jeopardy.

John Strong

Unit 14 - 171 17 St SE, Salmon Arm, BC V1E

From: liz strong

Sent: July-06-20 10:18 AM

To: Caylee Simmons

Subject: Reference: ZON-1171/Bylaw 4378

Before I state my concerns and objections to changing the zoning for the above proposed amendment, I would say I was disappointed in the map that was attached to the back of the notice for property owners/occupiers.

The City website shows a broader picture showing that at least half of the residences in the Bayview Townhomes will hear an increase of noise and will be greatly affected by the proposed zoning changes to Lot 1, Plan KAP54150. Our property being one of them - #14 171 17th Street SE. Yes, the noise levels rise from the city below - which are usually short term events (like Roots and Blues, fireworks, and ball tournaments, Wednesdays on the Wharf, etc).

Another concern is the Trail and creek behind us (part of the Turner Creek Trail system throughout the city) could be disturbed and affected by a massive complex on the property below. This trail is used throughout the seasons and is a nice respite from the city noise. Numerous wildlife and birds also enjoy the green space and creek. The proposed changes to the creek are another issue for me. The sound of the creek is relaxing and enjoyable to hear from my residence and changing it's location would definitely reduce my enjoyment sitting on the deck and having windows open.

Thank you for listening to my concerns.

Elizabeth Strong

Sent from Mail for Windows 10

----Original Message-----From: S. Somers

Sent: July-07-20 9:10 PM To: Caylee Simmons

Subject: ZON-1171/Bylaw 4378

Good evening,

I am just writing in regards to the proposed bylaw: ZON-1171/Bylaw 4378. I would be interested in attending the meeting virtually on July 13th at 7pm if possible.

My Mum and I are both residents in the area effected by the rezoning, and after reviewing the information we are both against the rezoning of this area. As the rezoning directly effects the area where we live. currently our property overlooks a green belt, and has much wild life, and creek running through it, and the development would greatly alter our view as well as a loss of fundamental green space. So in taking everything into consideration we are of the opinion to be against the proposed bylaw.

Thank you very much for your time.

Sincerely,

Shawna Somers and Donna Somers

From: Anne Kirkpatrick Sent: July-08-20 1:20 PM To: Caylee Simmons

Subject: re: rezoning application ZON-1171/Bylaw 4378

re:

Civic Address: 70 and 210 11 Street SE

Location: South of intersection Okanagan Avenue SE and 11 Street SE on East side of 11 Street SE

Present Use: Vacant land

Proposed Use: Retirement Complex

Owner/Applicant: 604895 BC Ltd./G. Arsenault

Reference: ZON-1171/Bylaw 4378

To Mayor and Council

I am writing to ask that you again deny a development permit for the property off Okanagan Ave. and 11th Street SE. This latest proposal has the least positives in its favour and all the negatives clearly outlined by Kevin Pearson in his report to Council. The fact that he still recommends the development is shocking evidence that he believes possible financial benefits trump all other considerations.

Perhaps the applicant's brother Darryl, of Arsenault Environmental Consulting, may in all good conscience find that the sloping, undulating, stream-crossed, densely-treed and animal populated property could be intensively developed (120 units and roadways on less that 2 hectares of developable land) with minimal environmental impact. EBA Engineering felt that way about the SmartCentres land. Presumably the engineering study for Ravenscroft believed creeks and clear-cut slopes were no problem. But rezonings, variances and waivers are mere paperwork. They don't change the lay of the land.

The purpose of this development is equally specious. Sloping property on a hillside kilometres from shopping is totally unsuitable for seniors with mobility issues. Would each unit have a garage? Would residents with mobility aids be able to navigate within the "village", much less beyond it? I would ask that every member of council and city staff push a wheelchair or walker from City Hall up to the development site. Try it again in winter. Fun?

The temptation is obviously great to develop and maximize land use close to the city core. However that development must enhance rather than compromise the city. This property has never been developed for many obvious reasons. Until a more sensitive and realistic plan is proposed, please leave it alone!

Sincerely, Anne Kirkpatrick 1670 10 St SW Salmon Arm THIS PAGE INTENTIONALLY LEFT BLANK

Item 24.1

CITY OF SALMON ARM

Date: July 13, 2020

Moved: Councillor

Seconded: Councillor

THAT: the bylaw entitled City of Salmon Arm Official Community Plan Amendment Bylaw No. 4393 be read a third time.

[OCP4000-42; Edelweiss Properties Inc./Timberline Solutions/Baer, J.; 220 Okanagan Avenue SE; CC to HR]

V	ote	Re	co	r	d
•	$-\iota$	***	~		•

- □ Carried Unanimously
- Carried
- □ Defeated
- Defeated Unanimously Opposed:
 - □ Harrison
 - Cannon
 - Eliason
 - □ Flynn
 - Lavery
 - □ Lindgren
 - □ Wallace Richmond

CITY OF SALMON ARM

BYLAW NO. 4393

A bylaw to amend "City of Salmon Arm Official Community Plan Bylaw No. 4000"

WHEREAS notice of a Public Hearing to be held by the Council of the City of Salmon Arm in the Salmon Arm Recreation Centre Auditorium, 2600 10 Avenue NE, Salmon Arm, British Columbia, on , 2020, at the hour of 7:00 p.m. was published in the and , 2020 issue of the Salmon Arm Observer;

AND WHEREAS the said Public Hearing was duly held at the time and place above mentioned;

NOW THEREFORE the Council of the City of Salmon Arm in open meeting assembled enacts as follows:

- 1. "City of Salmon Arm Official Community Plan Bylaw No. 4000" is hereby amended as follows:
 - 1. Re-designate Lot 1, Block 3, Section 14, Township 20, Range 10, W6M, KDYD, Plan 392 Except Plan EPP88691 from CC (City Centre Commercial) to HR (High Density Residential), as shown on Schedule "A" attached hereto and forming part of this bylaw;

2. SEVERABILITY

If any part, section, sub-section, clause of this bylaw for any reason is held to be invalid by the decisions of a Court of competent jurisdiction, the invalid portion shall be severed and the decisions that it is invalid shall not affect the validity of the remaining portions of this bylaw.

3. ENACTMENT

Any enactment referred to herein is a reference to an enactment of British Columbia and regulations thereto as amended, revised, consolidated or replaced from time to time.

4. EFFECTIVE DATE

This bylaw shall come into full force and effect upon adoption of same.

5. CITATION

This bylaw may be cited as "City of Salmon Arm Official Community Plan Amendment Bylaw No. 4393".

•				
READ A FIRST TIME THIS	8th	DAYOF	June	2020
READ A SECOND TIME THIS		DAYOF		2020
READ A THIRD TIME THIS		DAYOF		2020
ADOPTED BY COUNCIL THIS		DAYOF		2020
				MAYOR
			CORPORA	TE OFFICER

Page 3
Schedule "A"



Item 24.2

CITY OF SALMON ARM

Date: July 13, 2020

Moved: Councillor

Seconded: Councillor

THAT: the bylaw entitled City of Salmon Arm Zoning Amendment Bylaw No. 4394 be read a third time.

[ZON-1175; Edelweiss Properties Inc./Timberline Solutions/Baer, J.; 220 Okanagan Avenue SE; C-2 to R-5]

	V	ote	Reco	rd
--	---	-----	------	----

- □ Carried Unanimously
- □ Carried
- □ Defeated
- □ Defeated Unanimously Opposed:
 - ☐ Harrison☐ Cannon
 - □ Eliason
 - □ Flynn
 - □ Lavery
 - □ Lindgren
 - □ Wallace Richmond

CITY OF SALMON ARM

BYLAW NO. 4394

A bylaw to amend "District of Salmon Arm Zoning Bylaw No. 2303"

WHEREAS notice of a Public Hearing to be held by the Council of the City of Salmon Arm in the Salmon Arm Recreation Centre Auditorium, 2600 10 Avenue NE, Salmon Arm, British Columbia, on , 2020 at the hour of 7:00 p.m. was published in , 2020 issues of the Salmon Arm Observer;

AND WHEREAS the said Public Hearing was duly held at the time and place above mentioned;

NOW THEREFORE the Council of the City of Salmon Arm in open meeting assembled enacts as follows:

1. "District of Salmon Arm Zoning Bylaw No. 2303" is hereby amended as follows:

Rezone Lot 1, Block 3, Section 14, Township 20, Range 10, W6M, KDYD, Plan 392 Except Plan EPP88691 from C-2 (Town Centre Commercial Zone) to R-5 (High Density Residential Zone), attached as Schedule "A".

2. SEVERABILITY

If any part, section, sub-section, clause of this bylaw for any reason is held to be invalid by the decisions of a Court of competent jurisdiction, the invalid portion shall be severed and the decisions that it is invalid shall not affect the validity of the remaining portions of this bylaw.

3. ENACTMENT

Any enactment referred to herein is a reference to an enactment of British Columbia and regulations thereto as amended, revised, consolidated or replaced from time to time.

4. EFFECTIVE DATE

This bylaw shall come into full force and effect upon adoption of same.

5. CITATION

READ A FIRST TIME THIS	8th	DAY OF	June	2020
READ A SECOND TIME THIS	22nd	DAY OF	June	2020
READ A THIRD TIME THIS		DAY OF		2020

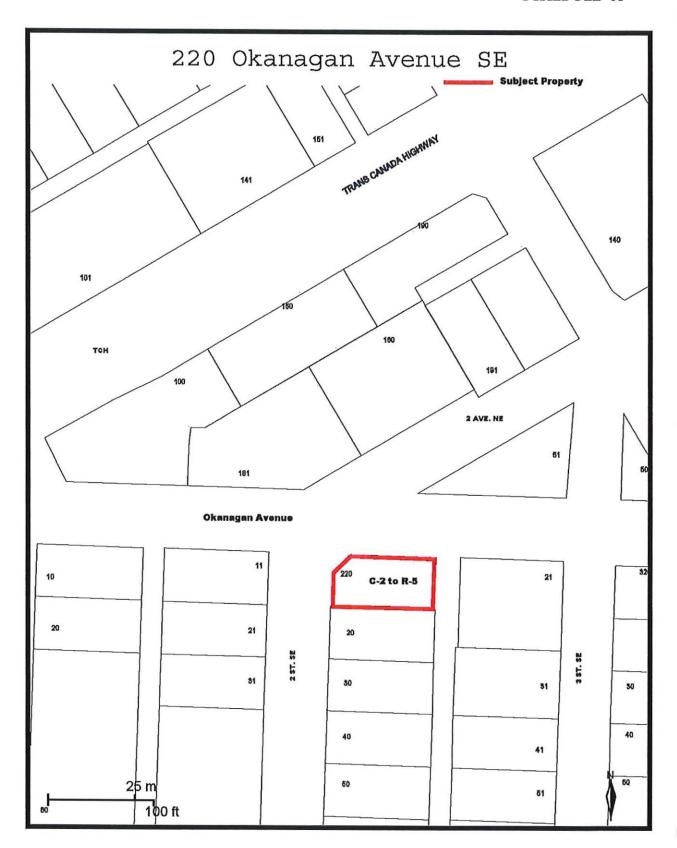
APPROVED PURSUANT TO SECTION 52 (3) (a) OF THE TRANSPORTATION ACT ON THE DAY OF 2020

For Minister of Transportation & Infrastructure

ADOPTED BY COUNCIL THIS DAY OF 2020

MAYOR

CORPORATE OFFICER



Item 24.3

CITY OF SALMON ARM

Date: July 13, 2020

Moved: Councillor

Seconded: Councillor

THAT: the bylaw entitled City of Salmon Arm Zoning Amendment Bylaw No. 4378 be read a third time.

[ZON-1171; 11604895 BC Ltd./ G. Arsenault; 70 & 210 11 Street SE; R1/R4 to R4]

۷c	te Record
	Carried Unanimously
	Carried
	Defeated
	Defeated Unanimously
	Opposed:

- □ Cannon
 □ Eliason
 □ Flynn
 □ Lavery
 □ Lindgren
- □ Wallace Richmond

Harrison

CITY OF SALMON ARM

BYLAW NO. 4378

A bylaw to amend "District of Salmon Arm Zoning Bylaw No. 2303"

WHEREAS notice of a Public Hearing to be held by the Council of the City of Salmon Arm in the Salmon Arm Recreation Centre Auditorium, 2600 10 Avenue NE,, Salmon Arm, British Columbia, on , 2020 at the hour of 7:00 p.m. was published in the and , 2020 issues of the Salmon Arm Observer;

AND WHEREAS the said Public Hearing was duly held at the time and place above mentioned;

NOW THEREFORE the Council of the City of Salmon Arm in open meeting assembled enacts as follows:

1. "District of Salmon Arm Zoning Bylaw No. 2303" is hereby amended as follows:

Rezone that 5,140 m² portion of Lot 1, Section 13, Township 20, Range 10, W6M, KDYD, Plan KAP54150 from R-1 (Single Family Residential) to R4 (Medium Density Residential); and that part of Lot 1 shown on Plan B4487, Section 13, Township 20, Range 10, W6M, KDYD, Plan 1521 from R-1 (Single Family Residential) to R4 (Medium Density Residential); attached as Schedule "A".

2. SEVERABILITY

If any part, section, sub-section, clause of this bylaw for any reason is held to be invalid by the decisions of a Court of competent jurisdiction, the invalid portion shall be severed and the decisions that it is invalid shall not affect the validity of the remaining portions of this bylaw.

3. ENACTMENT

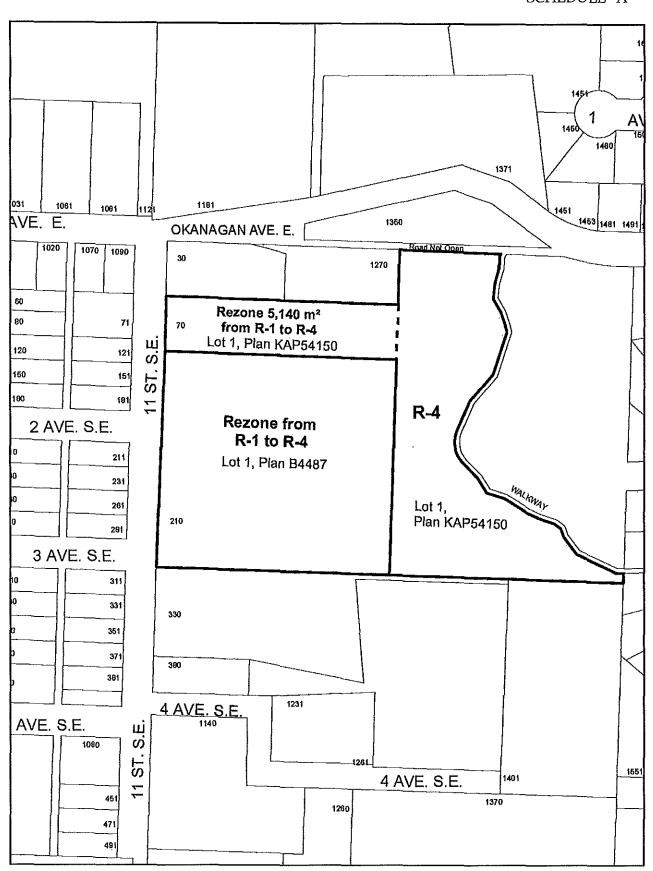
Any enactment referred to herein is a reference to an enactment of British Columbia and regulations thereto as amended, revised, consolidated or replaced from time to time.

4. EFFECTIVE DATE

This bylaw shall come into full force and effect upon adoption of same.

5. CITATION

This bylaw may be cited as "City of Salmon Arm Zoning Amendment Bylaw No. 4378"				
READ A FIRST TIME THIS	22	DAY OF	June	2020
READ A SECOND TIME THIS	22	DAY OF	June	2020
READ A THIRD TIME THIS		DAY OF		2020
APPROVED PURSUANT TO SECTI ON THE	ION 52 (3) (a) O	F THE TRANS DAY OF	PORTATION A	ACT 2020
	For Mir	nister of Transp	ortation & Infra	structure
ADOPTED BY COUNCIL THIS		DAY OF		2020
			CORPORATE	MAYOR OFFICER
			CORPORATE	



Item 26.

CITY OF SALMON ARM

Date: July 13, 2020

Moved: Councillor Flynn

Seconded: Councillor Lavery

THAT: the Regular Council Meeting of July 13, 2020, be adjourned.

Vote Record

- ☐ Carried Unanimously
- □ Carried
- □ Defeated
- Defeated Unanimously Opposed:
 - □ Harrison
 - Cannon
 - □ Eliason
 - □ Flynn
 - □ Lavery
 - □ Lindgren
 - □ Wallace Richmond

THIS PAGE INTENTIONALLY LEFT BLANK

Late Submissions

22. HEARINGS

- 1. Development Permit No. DP-427 [Habitat for Humanity / GTA Architecture Ltd.; 1351 10 Avenue NE]
 - 1. A. Lacoursiere email dated July 9, 2020 Application DP-427
 - 2. D. Lovestone email dated July 10, 2020 Development permit No. DP-427
 - 3. D. Jenish email dated July 11, 2020 Habitat for Humanity Development
 - 4. A. Kirstein email dated July 11, 2020 Habitat for Humanity Development
 - 5. B. Miller, Executive Director, Habitat for Humanity, Kamloops email dated July 12, 2020 Habitat Kamloops Seniors Project
 - 6. H. & M. Stefanek email dated July 12, 2020 Development permit DP-427

From: Kevin Pearson Sent: July-09-20 12:24 PM

To:

Cc: Caylee Simmons

Subject: Application DP-427

Hi Adele,

The application in front of Council Monday night is for a form and character development permit and setback variance request. The exterior building and site designs and landscaping plan are under review for consideration, as is the request to reduce the interior side parcel line setback from 2.4 meters to 1.4 metres.

The proposed land use of the development is allowed in the R-5 zone, falling under the permitted uses multi-family residential and assisted living housing. The proposed parking of 25 stalls meets the Zoning Bylaws allowances for high density residential development. I am unable to comment on potential noise levels from the building. The development and retaining walls will need to be constructed in accordance with BC Building Code and will involve review by Architect and Geotechnical Engineer, among other registered professionals.

Habitat for Humanity's funding model and policies are not under application Monday night or pertinent to the Development Permit / Variance application; however I anticipate your e-mail and questions on this will come up on Monday night. I will forward this to message to City Council via Caylee Simmons and will also forward to Bill Miller, Executive Director for Habitat for Humanity and the project architect. Thank you.

Kevin Pearson, RPP, MCIP
Director of Development Services | Approving Officer
P 250.803.4015 | E kpearson@salmonarm.ca | W www.salmonarm.ca





From: Adele Lacoursiere Sent: July-09-20 11:01 AM To: Caylee Simmons

Subject: Re: July 13, 2020 Council Meeting Invitation

Hi Caylee

Here is my question for the planners and council:

The property owner, Habitat Kamloops has certain national and international policies, non-profit and charity policies and CRA restrictions that it must abide by. The 20 apartments must be sold (at fair market value) to low-mid-income families (3 persons minimum with total gross income of no more than \$58,500 per annum, I believe). Has the planners and council taken into consideration the impact a families-only apartment building will have on the neighbours (ie: noise levels - noise that echos off of concrete retaining walls) and the limited parking issues that may arise?

From: Debbie Lovestone Sent: July-10-20 4:19 PM To: Caylee Simmons

Subject: Development permit No. DP-427

To all concerned City of Salmon Arm Counsel Mayor Allan Harrison Bill Miller, Habitat for Humanity.

Question and concerns to be brought forward concerning Development Permit No DP 427

My name is Debbie Lovestone and I own and reside at the property directly behind your proposed new build. North East corner closest to Burlington Heights apartment building.

Address house 8 881 16th Street N.E. Salmon arm Plan #KAS002527 PID 025-650289

I have been in contact with Chris (planner for City) and Bill Miller (habitat for humanity and my questions are unable to be answered at this time by Bill Miller. My understanding is that they require an engineers report on the proposed retaining walls and final plans for the structure. An engineer has not yet been to the property to access the proposed plans for building.

My questions:

- 1. Retaining wall ~ how far back from my existing retaining wall will their new retaining wall be placed and will they need to excavate into the existing 20 foot solid piece of land in front of my retaining wall? This could destabilize the foundation of my land. The retaining wall placement is a concern for all three homes above the existing retaining wall.
- My understanding is this question cannot be answered yet because an engineers report is required. An engineer has not been to the sight and no report exists as yet.
- 2. On the Outland design landscape architecture design map they are showing plantings of coniferous and deciduous tree plantings. I am asking if these plantings will be at the base of their property or on the level land flush in front of my retaining wall. Either way in both situations, in time they will block my view of lake, mountains and city.
- 3. I am also asking where the placement in relationship to my lot/house/view are the 4 story towers.
- 4. I am also asking how tall this new building (habitat for humanity) will be in relationship to my home. I questioned Bill Miller to give me a reference either using the top of my retaining wall or the Burling Heights apartment building as a reference.

As of Friday afternoon I have not had any of my questions or concerns addressed. I am assuming this is because Habitat for Humanity has yet to have an engineer come to property to access retaining walls and other specifications needed to be able to start this build. Therefore I would ask City Counsel to ask for more information before granting the go-ahead for this build.

Thank you for considering my concerns.

In closing I am grateful that Habitat for Humanity will be part of our community.

Sincerely Debbie Lovestone Burlington Heights Cul-de-Sac From: Diane Jenish

Sent: July-11-20 11:40 AM

To: Caylee Simmons

Subject: Fwd: HABITAT FOR HUMANITY DEVELOPMENT

We have lived here in #303 1391 10 Ave. N.E. Since July 2012. The main reason we moved here was the beautiful view of the lake, wharf and the mountains. We feel this development will obstruct most of our view. We agree with the request below & hope you will consider it. Ken & Diane Jenish

Sent from my iPad

From: Aurora Kirstein
Sent: July-11-20 9:05 AM
To: Caylee Simmons

Subject: HABITAT FOR HUMANITY DEVELOPMENT

TO WHOM IT MAY CONCERN

CONGRATULATIONS ON YOUR PROJECT WHICH IS IMPRESSIVE AND COMMENDABLE FOR HOUSING SENIORS AND DISABLE VETERANS AND THE FACT IT WILL HAVE LIMITED IMPACT ON THE ADJACENT PROPERTY NORTHWEST OF THE PARCEL.

I RESIDE EAST BESIDE THIS PROJECT, ON #302 1391 10 AVENUE AND FROM OUR LIVING ROOM, MY HUSBAND AND I HAVE THE MAGNIFICENT VIEW OF THE MOUNTAIN, THE LAKE AND THE SPACIOUS SKIES.

YOUR PROJECT WILL TAKE AWAY THIS AND HAVE NEGATIVE EFFECT ON US AND OUR NEIGHBORS AND AS WELL, ON BURLINGTON HEIGHTS RESIDENTS.

WILL YOU CONSIDER LOWERING THE HEIGHT OF THE BUILDING BY LEAST ANOTHER ONE METER, WHICH CAN BE ACHIEVED BY LOWERING THE PARKING SLAB. YOU WILL STILL HAVE YOUR FOUR-STORY STRUCTURE ABOVE A BASEMENT.

GOOD LUCK TO ALL THOSE INVOLVE IN THIS WORTHWHILE UNDERTAKING.

TRULY YOURS

AURORA KIRSTEIN

From: William Miller < bill@habitatkamloops.com >


Sent: Sunday, July 12, 2020 3:18:25 PM

To: Kevin Pearson < kpearson@salmonarm.ca; Chris Larson < clarson@salmonarm.ca;

raman@gtarch.ca <raman@gtarch.ca>; garry@gtarch.ca <garry@gtarch.ca>

Cc: Rex < rex@habitatkamloops.com >; Correen Genshorek < correen@habitatkamloops.com >

Subject: Habitat Kamloops - Seniors Project



To all – attached is a project briefing for City Council as well as public hearing attendees. I've kept this as simple as possible. Once the final homeownership or rental program is determined, I will provide additional materials for Council & general public. Understand that the final offering mix is determined with our potential funding partners – both federal & provincial and local.

Bill

Bill Miller, Executive Director — EDFP/PMP/NCSO/BCCSS

"In the midst of difficulty lies opportunity – let's find it together"

Habitat for Humanity, Kamloops

Unit 28 – 1425 Cariboo Place Kamloops, BC V2C 5Z3

Phone: (250) 314-6783 xt:101

Cell: (250) 319-6942



HABITAT KAMLOOPS BRIEFING PAPER

Prepared by: Bill Miller, Executive Director

Date: July 10, 2020

Subject:

Salmon Arm Seniors Residences - Housing Strategy

Recognizing that there is demographic shift and an increasing need for more housing units for low & moderate-income seniors in the communities we serve, Habitat Kamloops is working to assist communities become age-friendly and attractive to mature residents. Whether a community attracts new older residents, or retains and supports those already there, and age-diverse population needs affordable, accessible housing in a variety of forms.

The Salmon Arm Seniors Residences has been designed to provide independent living with universal mobility and aging-in-place features including elimination of stairs; open-concept plans with fewer hallways & fewer - larger doors; larger bathrooms with curbless showers; the main floor features a meeting & sitting area; kitchen, washroom, health room for service providers and an administration office.

Unit Mix:

Studio

5 units

1-Bedroom

13 units

2-Bedroom

2 units

Housing Options for independent senior living: the building units may be offered as rentals, life-lease housing, some may be for supportive housing, and some units may be sold. The building will be surveyed for strata-title. The final unit mix will be determined in concert with Habitat Kamloops' funding partners.

Bill Miller,

Executive Director

----Original Message----

From: Mitch & Heather Stefanek

Sent: July-12-20 1:35 PM To: Caylee Simmons

Subject: Development permit DP-427

We are writing to indicate our SUPPORT for this project. We live in the Burlington apartment building next door, and are happy to see the vacant lot finally being developed into affordable housing for the over 55's, special needs and veterans.

In Habitat projects, beneficiaries are required to contribute volunteer hours. On seniors projects, this could be 8 - 10 hours in a social service program, speaking engagement etc. For a multi-story build, up to 500 hours are contributed through other means, such as working in the ReStore, administrative assistance, grant writing, community engagement, volunteer coordinating etc. Those with trade skills may be encompassed into the build workforce, which could include site clean-up or inventory management.

Through involvement with Habitat for Humanity projects in Kamloops, we know that the people who are finally able to have a home are very grateful and caring of the place they move into, partly because of the personal contribution they have made to the project.

Sincerely,

Heather and Mitch Stefanek

#104, 1391 10 Ave NE

V1E 3K9

Sent from my iPad

Late Submissions

23. STATUTORY PUBLIC HEARINGS

- 3. City of Salmon Arm Zoning Amendment Bylaw No. 4378 [ZON-1171; 11604895 BC Ltd./ G. Arsenault; 70 & 210 11 Street SE; R1/R4 to R4] Third Reading
- 1. G. Arsenault letter dated July 2020 Procedure for Riparian study and potential moving watercourse on 210 11 street, SE
- 2. R. Niewenhuizen, Director of Engineering and Public Works email dated June 22, 2020 The Creek
- 3. B. Hughes letter dated July 8, 2020 ZON-1171
- 4. J. & L. Clarke email dated July 9, 2020 Shuswap Village
- 5. C. & D. Bell letter dated July 9, 2020 #70 and 210 11 Street SE Properties
- 6. S. Wells letter dated July 10, 2020 Proposed amendment to rezone property on 11 Street SE
- 7. J. Thingsted & M. Nagatomo email dated July 10, 2020 11 Street rezoning (Arsenault)
- 8. S. Ford email dated July 10, 2020 Paving Paradise
- 9. S. Boisvert email dated July 10, 2020 Shuswap Village 65 Plus Development Proposal
- 10. A. Journeau email dated July 10, 2020 Shuswap Village
- 11. B. Duplisse email dated July 10, 2020 Resining
- 12. S. Kerr & D. Blaine email dated July 10, 2020 Opinion of Rezoning
- 13. J. Lovall letter dated July 11, 2020 Senior Complex on 11th
- 14. M. Cartwright email dated July 13, 2020 Shuswap Village
- 15. E. Foster email dated July 12, 2020 rezoning for property on 11th Street S. E. 120 multi-family residential units
- 16. B. & C. Komish email dated July 12, 2020 Shuswap Village
- 17. G. Klein email dated July 12, 2020 Submission re: Proposed Amendment to Zoning ByLaw No. 2303
- 18. J. Naylor letter dated July 12, 2020 Public Hearing for a proposed amendment to rezone two properties on 11th St. SE from R1 to R4, July 13, 2020
- 19. S. Lewis, L. Thompson and Families email dated July 13, 2020 Shuswap Village Approval
- 20. S. Kriese email dated July 13, 2020 Proposed Development on 11 St. SW Comments for Mayor and Council to read, please
- 21. J. Vieira letter dated July 2020 ZON-1171
- 22. M. & L. DeFelice letter and 135 signature petition dated July 13, 2020 ZON-1171
- 23. A. Huppler email dated July 13, 2020 Proposed 11 St. Development
- 24. R. Moerkie letter dated July 13, 2020 Shuswap Village 11 Street SE
- 25. H. Blakeborough letter received July 13, 2020 Development on 11 St.
- 26. Z. Frost letter dated July 13, 2020 ZON-1171

Shuswap Village, 65plusliving.com. Salmon Arm, BC

July, 2020

RE: Rezoning application

Procedure for Riparian study and potential moving of watercourse on 210 11th Street, SE

- **1.** There will be an Environmental Assessment of Property. This includes valuable tree clusters, wildlife corridors, aesthetic views, and riparian buffers.
- **2.** A RAR report will be required to support the development permit.
- 3. In order to realign the stream to allow for housing development on the lower portion of Lot 210, a Change Order approval from the Ministry of Forests, Lands and Natural Resource Operation and Rural Development (FLNRO&RD) under Regulation 39(1) of the Water Sustainability Act (WSA) will be required. Details will be required on the present stream including where the stream flow used to originate, and on the overall riparian values in the existing and potential new alignment. The information obtained from this assessment will be incorporated in an environmental management plan (EMP) report that will be required to gain approval from FLNRO&RD. The plan will be presented as a concept with sufficient detail for approvals. Ponds will be considered as potential desirable features in the design to retain post-development flows equivalent to predevelopment flows. The report will provide a project description, stream realignment justification, assessment methods, effects assessment, mitigation measures, planting and enhancement designs, and a conclusion on whether the project would result in harm to aquatic habitat and a net loss or gain in environmental values.
- **4.** Changing the path of a stream will require approval from the Water Management Division at the Ministry of FLNRO&RD
- **5.** Environmental monitoring will be a requirement from the Province and City during construction of the new stream channel and potentially during construction of the subdivision, especially during diversion of water out of the existing channel. Salvage may be required if aquatic species could perish during drying out of the existing channel.
- **6.** The water will be above ground on the total property. There is no piping the existing water flow until it hits the City Street. The City requires that it then go into the storm sewer system that will be upgraded along 11th St, SE.

From: Rob Niewenhuizen
Sent: June 22, 2020 9:33 AM
To: Green Emerald Construction
Cc: Gary Out Kevin Pearson
Subject: RE: The Creek

Hi Gary

As discussed, City Staff are supportive of the storm water improvements being proposed for the site and I can speak to the benefits of having the water course put into a piped system on the City's road frontages. The exiting ditch on 11 Street SE has a history of drainage issues particularly in the spring as things start to melt. We have on occasion experienced some ditch flooding and having a proper storm sewer installed along this frontage would help to mitigate these issues.

You will have to speak to the proposed modifications/design to the watercourse on the property if it comes up in discussion.

Robert Niewenhuizen

Director of Engineering & Public Works

Box 40, 500-2nd Avenue NE, Salmon Arm, BC, V1E 4N2

P 250.803.4017 | F 250.803.4041

E rniewenhuizen@salmonarm.ca W www.salmonarm.ca





July 8th, 2020

Dear City Council,

My name is Barbara Hughes and I have lived on 11th St SE for over 45 years. My husband and I have loved and cherished this nature corridor, the trees, stream and the changing beauty of each season.

I am writing this letter to say that this is not the property for high density (R-4) and a retirement complex despite what the OCP says. I did hear a council member on June 22nd insensitively refer to the idea that the developer was doing the current residents a favour by not going to R-5. It is disrespectful and out of touch with Salmon Arm residents.

My understanding is that the developer is proposing an affordable senior's residence. The developer and his Non Profit partner had a fancy December 2019 artist rendering. He had a whole bunch of seniors excited, perhaps marketing in the Lower Mainland and then changed the plans drastically.

I am a senior in my late 80's and I would never choose to live in a residence that is proposed. He is saying that it would be affordable and there would be an eco-feel. There would be neither.

An eco-feel would have easy walking paths to the downtown core. Seniors are not going to choose to walk up and down Okanagan to the downtown core. In fact, what would happen if this development went through is up to 120 or so more cars coming in and out of 11th on to Okanagan. This would have a huge impact on the neighbourhood.

As for affordability, to make it work, he is suggesting a strata. A strata has fees above the cost of the home and, in some cases when there is a mix of renters and owners, issues can arise.

When it is gone, it is gone for good and I urge the City Councillors to think beyond re-zoning, developer's money and infill. I urge you to think of what makes thriving neighbourhoods and make a decision about this land based on this. I would suggest access to green space, connection and diversity: people of all ages and stages of life. Who does not want neighbourhoods with kids able to walk and bike ride safely on the streets? When you meet at the mailbox it is with familiarity and fondness.

I may not be around to see it and feel it, but you as city councillors have an opportunity to create a legacy based on the health and wellness of neighbours, to listen to the lovely people that I get to call my neighbours in this community.

Thank you,

Barbara Hughes.

From: Joanell Clarke

Sent: Thursday, July 9, 2020 4:36:10 PM

To: Kevin Pearson

Subject: Shuswap Village

We want to affirm we are in favour of the development of Shuswap Village. We love the idea of providing community/independent living for younger seniors. The plan includes maintaining the existing trails and as far as the objection to erasing a habitat for wildlife, we have seen what happens in other communities where wildlife in cities and urban areas has become a real problem. We need this type of facility and we encourage the Council to allow permission to proceed.

Sincerely

Joanell & Larry Clarke

July 09, 2020

City Council

City of Salmon Arm Box 40 Salmon Arm. V1E 4N2

Ladies & Gentlemen:

We, the undersigned, have resided at 1270 Okanagan St. SE for 58 years and have seen several submissions over the years for #70 and #210 - 11th St. SE properties.

The new proposed plans for these properties have changed twice and this last proposal is for 128 units. Based on double occupancy, it would be mean 256 residents. If there is provision for 50 single use, it still leaves approximately 200 people. If half of the 200 have vehicles, it would mean an additional 100 vehicles in that area. A population count on 11th St. SE up and including 4th Ave. SE shows 46 people reside on these streets currently.

We wish to express our opposition to this latest proposal.

All of which is respectfully submitted.

Clifford Bell

Darlene Bell

July 10, 2020

To Mayor and City Counsellors

I write to you in order to express my vehement objection to the proposed amendment to rezone property on 11 Street SE, from R1 to R4 density.

I am a Senior who lives on 11 Street SE, right across the street from designated property. Ours is a most delightful, peaceful, neighbourly friendly environment where we all mingle, where neighbourly exchanges from the garden or the kitchen take place, where I get invited to my 8 year old neighbour's birthday party!! The neighbourhood is a charming place to call home.

When I purchased my home 6 years ago, one of the factors that stood out to convince me was the fact that the neighbourhood was quiet and it was zoned for single family residential. So now I ask: you would consider changing the character of this neighbourhood by adding 120 residences which also means an additional 100+ vehicles because a developer introduces a project that he sees fit for this parcel of land? Really? You are willing to cancel the present designated R1 zoning for all the single family dwellers who live here to accommodate a medium density residential project that will drastically alter the charm we presently treasure? This development DOES NOT BELONG HEREIII It is likely a good project for the city but it belongs in an environment that is already accommodating higher density status. Please listen to the majority - the neighbours (those of us who live here because of the quality of our lives in this neighbourhood) and not to a developer who is looking to make a profit from a 120 unit development (and who is not going to be residing here after his project destroys the quality of the neighbourhood).

There are many reasons not to rezone this property, the existence of the creek of course, being a major consideration.

I would also like to present another deeply felt concern for objecting this proposal. Our world today is in crisis due to effects of climate change. It is a real problem and every individual in the world needs to be thinking clearly towards healing the earth... Communities around the world are trying to find land where they can plant trees in order to decrease CO2 levels and increase levels of oxygen. TREES! Trees can help! And we have lots of trees on this 9 acre parcel. They are already mature. They are already helping to create a healthier community in Salmon Arm. Did you know that in 1 year, an acre of mature trees absorbs the same amount of CO2 produced when you drive your car 26,000 miles! Please vote for a healthy community and keep this land treed. We need you to address the issues of climate change with serious and focussed attention. Every tree counts!! Could we not look to create another park similar to Pileated woods? I am absolutely certain all the neighbours here would come and help.

Thank you for your attention to my concerns, Susan Wells

From: Jan Thingsted
Sent: July-10-20 4:01 PM
To: Caylee Simmons

Cc: Alan Harrison

Subject: 11th Street rezoning (Aresenault)

Re: 11th Street rezoning (Aresenault)

Dear Mayor and Council,

Please consider my comments below as you consider this rezoning application:

I appreciate that the subject parcels are designated "high density", but question whether this designation is appropriate and whether high density development is suitable in this location. The subject parcels represent one of the last remaining forested areas within the urban containment boundary that contains an environmentally sensitive area (creek with riparian areas). The subject lands provide wildlife habitat and contain several mature Douglas Fir and Cedar trees. The natural creek flows year-round and is a unique feature in an otherwise urban setting. It should be emphasized that policy 5.2.3 in the Salmon Arm OCP makes a statement to: "Direct all types of development to areas of least environmental sensitivity."

Various attempts to develop these parcels in the past have failed - largely due to impacts that would result on the creek and the impracticality of accommodating increased traffic in the local road system. Okanagan Ave. cannot safely handle 100 plus more vehicles coming from 10th or 11th. The developer had argued that this is last remaining decent piece of land in the City for this type development yet other, much less constrained properties do still exist closer to uptown and Picadilly Mall

Thank you for your consideration.

Sincerely,

Jan Thingsted & Machiko Nagatomo 371 11th St SE

From: Sue

Sent: July 10, 2020 2:00 PM

To: Kevin Pearson

Subject: PAVING PARADISE

Dear Kevin,

I am writing to strongly oppose the re-zoning on 11th Street SE from R1 [Single family residential] to R4 [Medium density residential] My husband Mick and I have lived on the corner of 10th Street and 3rd Avenue for 16 years.

During that time we have fully expected that the parcel of land in question would at some stage be developed.

This beautiful forested area with a stream and abundant wildlife is in keeping with the R1 zoning and strong neighbourhood community. The proposed change to R4 medium density with up to 120 residences would be an unacceptable, regressive step.

This high density housing proposal, would destroy the integrity of this precious green space, stream and trails.

Not to mention the increased traffic flow that this type of housing would generate.

Thank you for your consideration.

Sue Ford

280 10th Street SE

From: Shirley Boisvert

Sent: July 10, 2020 10:06 AM

To: Kevin Pearson

Subject: Shuswap Village 65 Plus Development Proposal

Dear Kevin,

I wish to express my heartfelt support for this new exciting and long overdue residential single family housing with seniors in mind. We seniors love the level entry open plan concept surrounded by garden space, walking paths, parking space, storage, and a chance to become part of a vibrant active and above all secure community where we can flourish and spend our time in peace and good health. Please approve rezoning so that this development can proceed asap.

Thank you,

Shirley Boisvert

From: Alan Journeau
Sent: July 10, 2020 8:14 AM
To: Kevin Pearson
Subject: Shuswap Village
Morning Kevin,
I'm writing you this letter to not support the +65 village. The community needs housing for all ages. Salmon Arm community needs to attract a spectrum of all ages moving to Salmon Arm.
Salmon Arm as a large number of +55 condos and residents available on the market and not enough condos for all ages.
Shuwap Village should be a community of all ages not a community for +65.
The hospital is already at max and community can't support and effort to bring more senior to the area.
Thank you
Alan Journeau

----Original Message-----

From: Barbara Duplisse

Sent: Friday, July 10, 2020 7:17:14 AM

To: Kevin Pearson **Subject:** Resining

I support reasoning for Shuswap village

Sent from my iPad

From: Kevin Pearson

Sent: July 10, 2020 8:34 AM

To: Susan

Subject: RE: Opinion on Rezoning

Hi Susan,

Hopefully this .PDF attachment gets through. It is the City staff report to Council for this rezoning application. There is commentary regarding the traffic situation related to proposed development on the land under rezoning application. If the rezoning bylaw is approved, the applicant will then need to commission a full scale traffic impact analysis for the Development Permit application to City Council. If rezoning is approved, the land could not be subdivided or developed until the traffic analysis is completed, including recommendation for the access / egress to from Okanagan & 11th Street SE and other local streets that may require upgrading such as 2nd & 3rd Streets SE.

For this rezoning application, a full scale traffic impact analysis has not been required.

Kevin Pearson, RPP, MCIP
Director of Development Services | Approving Officer
P 250.803.4015 | E kpearson@salmonarm.ca | W www.salmonarm.ca





From: Susan

Sent: July 9, 2020 11:00 PM **To:** Kevin Pearson Alan Harrison **Subject:** Opinion on Rezoning

Hello,

Please find attached our views on the proposed amendment to Zoning Bylaw No 2303 at 70 and 210 11 Street SE.

If possible, we would appreciate a response regarding our questions related to traffic, as well as, any redesign of the corner of Okanagan Ave E and 11 St SE.

Sincerely, Susan Kerr & David Blaine

David Blaine

Re: Proposed Amendment to Zoning Bylaw No. 2303

70 and 210 11 Street SE

To Salmon Arm Council Members,

We are homeowners at 1090 Okanagan Ave SE. The plans put forward on behalf of the Vancouver Resource Society (VRS), and indeed, the ideals of the VRS are admirable.

We believe the proposal is in keeping with the Official Community Plan and will provide much needed seniors housing for the area. However, we noticed the layout of the lots in the material provided is nothing like the artists' rendering of the site in terms of space between the units/facilities, roadways and the landscaping around the units. This is unfortunate both aesthetically, and in keeping with the feel of the existing neighbourhood.

We do have concerns about increased vehicle traffic as well as construction traffic at the corner of Okanagan Ave SE and 11th Street SE (as that is where our property is located). This is already a challenging intersection for pulling out onto Okanagan Ave. We understand a traffic assessment is required for the proposal, but are wondering how the situation might be addressed.

We note that staff recommend a road design option (option 2) with a focus on connecting 3 Avenue SE at 11 Street SE and continuing to 10 St SE. There isn't any mention of a redesign at Okanagan Ave E and 11 St SE: is anything proposed at this location?

While the proposal presents many challenges to the established neighbourhood, we believe they are outweighed by community needs related to the housing shortage in Salmon Arm.

Sincerely,		
Susan Kerr		

Joanne Lovall 460 Foothill Rd. SW Salmon Arm, BC V1E 1T6

July 11, 2020

Dear Mayor Henderson & Council Members


I want to register my disapproval for the proposed Amendment to the \official Community Plan re a

seniors complex on 11th just off Okanagan for two reasons

- 1) When a covenant is addressed for the waterway I question the feasibility to follow through with
 - The proposed project. Also, the approach to Okanagan from 11th ST. is already a safety challenge. It is such an awkward intersection.
- 2) I don't approve putting a senior's complex in a location that is inconvenient for its potential residence. Its location is uphill which would likely eliminate the possibility for walking to town for the average senior.

Thank you for taking this into consideration

Warmly, Joanne Lovall



Fuery Toward Maury

From: Tom and Marcy Sent: July 13, 2020 8:15 AM

To: Alan Harrison

Subject: Shuswap Village

Hello,

As a senior citizen and a potential participant in the Shuswap Village, I would like to offer my opinion regarding this intended project.

I believe it to be a wonderful concept, but a very expensive one. To make it more affordable to all seniors, my feeling is that the homes should be surrounded by beautiful gardens....flowers, shrubs etc., and walking trails. As well, **more space between the homes** would make more sense....more privacy and less noise. There is really **no need for an activity clubhouse** since we already have a very active one on 5th avenue. These changes would allow people to better afford the environment they wish to live in....lower taxes comes to mind.

I believe in opportunity for all. Affordability is key.

Sincerely, Marcy Cartwright

1081 23 Ave SW Salmon Arm

Sent from my iPad

From:

Sent: July-12-20 5:02 PM **To:** Caylee Simmons

Subject: rezoning for property on 11th Street, S.E. - 120 multi-family residential units

Dear Sirs;

With regard to the hearing planned for July 13th, 2020 at the Salmon Arm Recreation Centre I would advise that my home is 421 7th Street, S.E. which is on the corner of 4th Avenue and 7th Street.

At the current time 4th Avenue is often very busy with traffic as well as skate boarders and bikers (some of whom are young and foolhardy). In my opinion if a new subdivision was constructed at the proposed property 4th Avenue would become extremely busy and would adversely effect residents living along it. I could certainly see accidents occurring.

For this reason I am not in favour of this proposed route for the subdivision.

Yours truly;

Elizabeth A Foster

From: Barry Komish

Sent: Sunday, July 12, 2020 8:18:28 PM

To: Kevin Pearson

Subject: Shuswap Village

We attended an earlier meeting regarding this development and we are very interested in seeing this project getting the zoning changed. We are SalmonArm residents and seniors and the concept sounds like a good fit for our point in life. We of course need much more input but we are very interested.

Thank you for the opportunity to express our opinion.

Regards

Barry and Colleen Komish

Sent from my iPad

From: Gabriele Klein

Sent: July-12-20 10:00 PM

To: Caylee Simmons

Subject: Submission re: Proposed Amendment to Zoning ByLaw No. 2303:

Good Morning Mayor Harrison and Council:

I would like to register my opposition to this proposed rezoning:

- 1. In November 2010 I purchased Unit 12 in Bayview (for future needs). This unit looks out and down into the green space that is part of the proposed rezoning. This green space was a major factor in my decision to purchase--I was told this Rotary park and trail would be there forever.
- 2. The hilly topography of the Bayview strata complex is a major concern in winter—the icy, hilly roadway, snow clearing and where to put the snow. When it has to be trucked away it is extremely costly. As a member of council for several years—winter and snow and related costs and complaints took up significant council time. The property in question has similar topography and will have the same problems and costs for residents.
- 3. The property in question already has a nature trail, a running creek, is a wildlife corridor and thus an ideal candidate for a permanent urban green space. Such green spaces and parks are a valuable investment for Salmon Arm and add desired amenities to the city.
- 4. Sequestering seniors(or young seniors) in a tight complex is an outdated concept. Mixed communities in Europe are showing what community living for all ages can be. Three articles speak to this trend. Let's be trendsetters in Salmon Arm, rather than followers of an old idea. And let's select a suitable level property with enough space and vehicle access. Please see three examples below.

Thank you for your consideration,

Gabriele Klein

Example A. https://www.senioradvisor.com/blog/2016/12/mixed-age-senior-living-makes-inroads-in-the-us/

excerpt ...Mixed-age cohousing helps students and seniors in the Netherlands. The Humanitas retirement community of about 160 seniors is also home to about half a dozen college students who enjoy rent-free private apartments in exchange for being active members of the community....

<u>Example B.</u> https://www.westerninvestor.com/news/british-columbia/mixed-age-concept-widens-appeal-of-seniors-housing-1.23167759

Mixed-age concept widens appeal of seniors' housing Welcoming younger family members into retirement complexes delivers benefits for seniors – and deepens the market for developers

Baila Lazarus Western Investor

February 8, 2018

Example C. from iPolitics https://ipolitics.ca/2020/04/03/time-to-re-think-seniors-housing-and-long-term-care-in-canada/

Time to re-think seniors' housing and long-term care in Canada

By Alan Freeman. Published on Apr 3, 2020 4:40pm

"Once this disaster is over, it will be high time to rethink the whole model of senior living. Healthy seniors are clearly best off in their own homes and apartments in mixed communities of all ages. Corralling them all together is unhealthy for them and bad for society."

Re Public Hearing for a proposed amendment to Bylaw No 2303 to rezone two properties on 11th St. SE from R1 to R4, July 13, 2020

My name is Janet Naylor. My husband, Steve, and I have lived at 1401 4th Ave. SE for 40 years.

I am opposed to changing the zoning from R1 to R4.

I plan to speak via computer at the meeting on July 13, but have sent this letter so that there is also a written version, and in case I can't connect to the GotoMeeting. I would prefer to attend in person but don't want to take a risk of being in a public place. Thank you for allowing the electronic opportunity.

This issue has come up before, and has been defeated. The problems surrounding the development of the property have not changed. Perhaps the OCP needs to be looked at again for this area.

There is a thought that cities should have higher density the closer one gets to the city center. In the case of Salmon Arm, I think this is not a valuable asset. There are only two ways to get downtown on the south side of the highway: Okanagan Ave. and various streets that funnel into 5th St. SE. from the Hillcrest area. All the other streets stop and start as they continue down the hill. The more cars we try to narrow into these two streets, the more congested and dangerous they become.

Our area is no different. There are no straight routes to get downtown. We either go onto Okanagan Ave. or wind our way via 3rd, 4th and 5th Avenues. The entrance onto Okanagan is not a safe one as there is no view of uphill traffic. On top of that, there is a mailbox right at the corner where people stop in their cars to get their mail! Upgrading 3rd Ave. SE will just add more traffic to a windy way to get downtown. It will seriously affect those people who live on 3rd Ave.SE, 10th St. SE, and 4th Ave. SE.

Higher density means more people in closer proximity. Have we learned nothing in these last few months about the value of distancing ourselves?

We bought our land in 1979 because it was an acreage, nestled in amongst other large properties and a forest. I imagine other people bought thinking the same way about the street. It is an absolute pleasure to drive home along 11th St. with the trees all along the side. This is one of the last green spaces near the city center. Once it is gone, it cannot be brought back.

I am very concerned that if you vote to change the property to R4, what, in December of 2019 looked like a small, quiet seniors' community might become a jam-packed subdivision. The plans keep changing, and not for the better! I know that Mr. Arsenault has said he has many signatures in favour of his plans. I hope that this is not the interest sheet that I signed in December in order to receive more information about what seemed to be a good concept. I am certainly <u>not</u> in favour of the plans that I saw in June!

I am also concerned about what might happen to the stream which passes through our property before running through the property that is up for rezoning. This stream flows above ground year round, and has done so since 1994. Previous to that, it was an established stream bed; the water flowed throughout the spring months and into June, then appeared to go underground during the hot and dry period. In the past 26 years, the plants have thrived, animals use the area, and it has become a more beautiful place.

The developer first sought to have this stream put into a culvert. That was denied, so a new plan to divert the stream along the south side of the property and leave it above ground seems to be in the works. The stream was diverted above our house in 1994. There is a manmade channel that doesn't look as natural as the one going

through our property. Then it goes into a culvert under the storm water detention pond and exits into our property. It certainly changes the natural beauty when we tamper with it.

Over the years, this has become a real neighbourhood. People stop to talk to one another on the street and at the mailbox. The addition of young families has brought a liveliness back. It is hard to imagine the same camaraderie if over one hundred new units are added. It is meant to be a single family area.

I urge you to vote to keep this area R1, and to encourage a use that will keep a beautiful green area green.

Thank you

Jan Naylor

From: Steven

Sent: Monday, July 13, 2020 7:58:55 AM

To: Kevin Pearson

Subject: Shuswap Village - Approval

Good morning Kevin, I hope there will be an approval of this development, and that City staff and council are not swayed by nay sayers of this community. This development as you know will bring much needed tax revenues, jobs, financial spin off to local contractors, businesses, as well as a much needed real estate development to meet our housing demand for seniors and as well as affordable housing in an area that is long over due for a make over with in fill. As you know these sorts of building initiatives are few and far between based on proximity to local services, downtown core, transportation , parks and senior services. I guarantee that your approval will be well received with the Real Estate Industry here in the Shuswap. Please approve this initiative. Thank you Steven Lewis, Linda Thompson and families.

Sent from my iPhone

From: Sandra Kriese
Sent: July-13-20 8:20 AM
To: Caylee Simmons

Subject: Proposed Development on 11 St. SE - COMMENTS for Mayor and Council to read, please

good morning to the Mayor and to all Council members;

My name is Sandra Kriese, my husband is John Gahn.

We live at 211 17th St. SE in Salmon Arm. Our house and property is directly next to and above the City marked walking trail that is on the eastern edge of this 9.6 acre parcel.

We are VERY concerned about this proposed development of 120 units in that acreage.

The view from our house looks out onto this forest and we hear the creek from our house.... the creek that flows year round BTW.

PLEASE READ OUR CONCERNS BELOW:

FIRST - The Purchase of our Home.

My husband and I purchased this property summer of 2018.

We WERE pro-active in that we went to City Hall to be clear on the "green space" in front.

We were never directed to, nor given, any Official Community Plan, nor did we know to ask.

We were shown a map with the current city marked trail...

the employee said, "we make trails.. we don't take them away."

We were also shown the green circle in the centre of the forest that indicated a proposed park!!!

In spite of our best efforts, I am still forced to write to you today about a potential 120 unit development in that forested area.

SECOND - The Complex terrain of this property.

This is an unusual plot of land.

When you look at it on a piece of paper, it is a nice big square that sits close to town.

How many of you have actually walked this piece of property?

This NOT a normal, flat plot of land.

- 1. There is a creek that cuts through the property at a diagonal... a studied, designated creek that falls under the Riparian Area legal requirements for development.
- 2. This is a kind of ravine with a very steep slope up from the creek to a designated city path and then further up to the houses on 17th St. SE.

That very steep section on Okanagan Ave. that you drive on?.... That continues SOUTH along the EAST side of the property as a kind of escarpment.

THIRD - the Official Community Plan revisited.

The OCP.....my understanding is that there have been 3 iterations of this in the last 25 years. Which lets me know that this is NOT a document written in stone but a document that evolves with the changes that a community experiences!!

The OCP is only a reasonable attempt to plan for THE FUTURE! It cannot anticipate unforeseen issues that were not known at the time. I would suggest that, in this case, the designation of this piece of land to have high density zoning of R5 is either a mistake or misguided.

Again.... looking at a flat map of Salmon Arm, one would think this was an ideal spot for more housing. In actuality, this is a piece of land that is of complex terrain WITH a riparian creek. It has become a vibrant, diverse natural forest for many, many birds and wild animals and is enjoyed by many residents as a haven of Nature.

FOURTH - The Public Perception of this property based on the given address is MISINFORMED!!!

As I canvassed my neighbourhood - primarily the Bayview Townhouse complex bordering the city path, it became apparent that NO-ONE had any idea of the extent of this development!! Some had looked on Google Earth (which has a very old picture of this neighbourhood), observed the 2 small red markers on 2 open areas and thought, "well... all those trees will be left as greenspace".

And so they were satisfied that All Was Well. Some people had been led to believe that it was a Rotary Park and was here to stay!!

FIFTH - The Cart Before the Horse - Zoning application BEFORE clear building plans!

Last year, Gary proposed a 44 unit development. The beautiful picture he presented was "an idea" and NOT specifically what he planned on doing. This year, the proposal is for a 120 !!! unit development. Again, he presents a basic sketch of small boxes representing house locations. NOW, I understand that he has a THIRD plan to present to Council.

Please, please!!!...... You must not pass ANY change in zoning to this piece of property until you have been given an honest, clear, FIRM, committed plan by Gary Arsenault. Once the zoning has been changed there is NO recourse to address what kind of development will ACTUALLY be created.

Two examples in town that are eyesores would be:

- 1. The townhouse and condo high rise newly built next to the Prestige Inn. This is an affront to the senses. Located on SUCH a beautiful waterfront, this structure fills up the lot leaving barely room for a plant or tree. It is nothing but cement and more cement.
- 2. The group of tall white houses built near McGuire Lake. Again... cookie cutter sameness. No thought to fitting into the rest of the neighbourhood. Another eyesore!!

SIXTH - Would YOU approve this Development if it was in YOUR neighbourhood?

IF the home you live in currently was across the street from this site, or next door.... Would you be happy to have such a development ... of 120 units!!!..... to be built in YOUR neighbourhood? Honestly????

OR... would your rather see either something that fit in with your single family home neighbourhood?.....

OR.. my <u>SEVENTH</u> point - <u>Developing this lot as a GREEN SPACE & PARK.</u> even better... would you prefer that the city find a way keep this as a city green space and proceed in developing that big green circle into a park?

This chunk of land is partway between the Turner Creek and the Pilieated Woods parks and paths. It has the potential to be a lovely forested green space, or park, that connects these 2 other parks for the community at large to enjoy...... a long, connected "wild" experience of trails and woods, meandering through multiple neighbourhoods.

We NEED to keep creating these spaces in our ever expanding city... and not just think of more and more in-fill and building and development. This property gives us... you... that opportunity.

EIGHTH - The "ACTIVE SENIOR LIVING" concept is poorly researched.

I have worked with senior's in health care closely for 35 years.

If Council is indeed thinking about "the future", then you MUST consider that the window of "active living" for many senior's is small. It is VERY likely that more than 50% will soon experience a serious illness or operation that markedly changes their health, their mobility, ... their needs. Soon, and often quickly, that active living senior is vulnerable and dependant.

This plot of land sits on a hilly "foothills" area above the town level. It is NOT a convenient
place for seniors. In fact, it presents many problems of car access and the ability to walk
(especially using a cane, walker or wheelchair). We can get a LOT of snow in Salmon Arm, and
snow removal in such tight quarters, on a hill, will be almost impossible and prohibitively
expensive. Never mind the ice that will form on roads and sidewalks.

 • • • • • • • •

The OCP is a document of value... however... it should be no surprise that, occasionally, such a document has flaws that are revealed at a later date. I believe the zoning of this property is one such error. Giving your stamp of approval because the OCP says it's okay to do so, is also misguided. Humans make mistakes.... so please check this out more thoroughly than what is presented to you on paper as a 2-dimensional map with a couple of photographs of trees.

I ask you all to consider this application for development very carefully....

This is about the 4th attempt to develop this property... maybe this is a clear indication that a new approach and vision is needed.

I ask that each of you come and walk the entire property before you make a final decision.... And....I ask that you talk to the neighbours directly. Have them show you.

And Please... Listen to us, the surrounding community.

Thank-you for your time and attention.

Sandra Kriese, RMT John Gahn 211 17th St. SE Salmon Arm, BC V1E 1R7

Sent from my iPad

Hello Mayor and Council and everyone else who took the time to make out here tonight.

My name is Joe Vieira, and I have been a resident of Salmon Arm, on 11st SE for almost 10 years now. I love this City and all is has to offer and especially the green spaces within the City. Before I go any further, I want to make it clear, that I am not opposed to development, I will always support responsible development, especially when in an environmentally sensitive area. After reading the City report regarding the rezoning of the subject properties, quite a few items stood out to me. I will only touch on the most important parts to me as I don't want to take all night and allow others to speak. The report by Jeremy Ayotte in 2009 regarding application of the Riparian Areas Regulation and The Water Act for the subject properties. Section C in particular, "Regardless of the source of the water above the subject property, the water course in question eventually drains into a fish bearing system, (Shuswap Lake) and consequently meets the criteria defining a "stream" in the Riparian Regulation (given authority under the Fish Protection Act. Any development on this property therefore must meet the provisions of the Riparian Areas Regulation. The reason this stands out to me is this report was submitted to the city in 2009 and the OCP was last reviewed in 2011, when this document would have been available for council and city staff, many of which are still on council today, and no provisions were made in the OCP to protect this property, instead it stayed slated for R5 High Density, knowing that approximately only 50% of the total available land is developable, due to SPEA, Steep Slopes, Road Reserves, Setbacks, Public Greenspace Preservation and Trail. Also from Jeremy's report, "This site is rare in an urban setting and given the appropriate design and planning, the natural features that exist on this property can become marketable. Rezoning from R1 to R4 will give motivation to developers to use as much of the land as possible regardless of sensitivities to make it financially feasible, as we have seen already in the concept drawings provided in the City's report. This comes directly from the FLNRO Riparian Protection Standard. 1. To meet standard, no development in SPEA. 2. Appropriate measures to protect SPEA.

So now the decision will land in the hands of you, who are our elected officials that represent the people of this City and speak for us. In the OCP one of the overall goals for the OCP is to protect and enhance the natural environment particularly environmentally sensitive areas and all water courses.

Thank you for allowing me this time to speak.

Good Evening Mayor Harrison and Counsel,

I am not much of a public speaker but I'll do my best to get through as quickly as possible....

We're Mike and Laurie DeFelice and we live at the corner of Okanagan and 11th Streets (#30) and we border the subject property. We'd like to thank the Mayor and some Counsellors who came to view the property, the lay of the land, and to speak to the concerned residents.

We bought this house, to raise our family, 27 years ago. Our hope is that our son, will one day move back to Salmon Arm to raise a family of his own.

Back in December/January of last year, meetings were held at the Prestige to acquire signatures/support (by Developer Gary Arsenault) showing a proposed "Senior's Development" (Shuswap Village) which looked to be about 54 units on 11th Street with green space and buffers bordering residential properties with many amenities and trails. It actually looked very nice. We have now learned that this has turned into a 120+ unit development (with less amenities and more density and some with 3 storey units....(a BC Box Cookie Cutter Row Housing) as has been put forward in the application to the City. We feel this was purposely misleading to the Public in order to get signatures in favor of the R4 Rezoning. We have also learned that there has been some rescinding signatures for the proposed development after learning of this bait and switch.

When we recently met with this Developer, (with Cliff and Darlene Bell), we asked him why the Plan had changed from the nice Eco-Village to this now 120+ Unit Development. He advised that there was no money in it. Yet, this was how he got his support, with this Concept. We know it is still being advertised the same under the 65plusliving.com website. He also advised some of these would be rentals, some would be owned, some would be leased, it would be a strata, so, how would this work...?....If this is not the plan, is the plan no plan...? I would also like to ask the City a question, if Rezoned to R4, can the Developer change the Development plans to a non-seniors complex once rezoned?

The residents of this area (above and below) are very much opposed due to the increase in traffic (which will be encouraged to use 3rd Avenue to connect <u>left</u> onto 10th Street and then <u>right</u> back onto 4th Avenue to make another connection back onto Okanagan Avenue to get to town. Most of the residents do not feel that this area is condusive to high density and that it should remain R1 (as most of the houses in this area are single-family dwellings). We currently have 135 signatures/taxpayors to support this. We all feel very strongly about this last remaining green space so close to town for our kids and the citizens of Salmon Arm.

We all, as individuals, in this Community have a personal stake with what might happen with one of the last green spaces close to town.

We, personally care about the traffic safety, we care about the neighbours who surround us, we care about our 88 year old neighbour (Barbara Hughes) who lives on the subject property for 46+ years, we care about the Riperian Creek with all it's beauty and trees and all the animals that live and drink there. This is our Community. The Developer also has a stake in this and it is to make money. If a large development ensues, we would like to ask the City, if there was a land-slide, due to the steep slopes and

clear-cutting of trees, especially with the soil sensitivity issues on this property, and a Strata development above, who is to be held responsible...?

Also, there may be some members of Counsel that feel "that, that creek dries up every year." We are unsure as to where that information came from as it runs year round and we know this because we live right beside it and because Science has already documented it. Counsellor Flynn, could you enlighten us on this...?

We are not anti-development, but it seems like this R4 Rezoning and the concessions that City is willing to make to have it approved makes no sense. It is unbelievable to me, with the traffic safety issues, the designated riparian creek and the ridiculous route suggested to go downtown, that this would even be considered to go R4. This property has been up for rezoning multiple times and each time has been voted down. There are now more high density development issues than before so why would you even consider passing now...? What we really think should be changed is the OCP, as it has not been reviewed since 2011 and this area has been deemed environmentally sensitive.

It is highly likely, with this kind of density, trying to access Okanagan Avenue through these streets that there could be a serious accident and that Council needs to put a great deal of thought into their decision (with many young children riding bikes and playing on these streets). When someone gets seriously hurt or killed, trying to access Okanagan Avenue or when a young child is hit by a car, they are not coming back.

This is also a wildlife corridor for which many deer, moose, ducks, raccoons drink and live near the riperian creek which the developer proposes to culvert and re-direct.

These are the animals I have taken pictures of that pass through our Community and the wildlife corridor. By putting this huge R4 development in this site, this will end this animal habitat/corridor and when they are gone, because of access and the culverting and re-directing of the riparian creek, they are not coming back.

Let's put the environment and the residents of Salmon Arm first. For you Counsellors, who did not make it up to speak with the residents or walk the creek, I have brought the Creek to you.

Many of us feel that there needs to be "Pause" especially in these very unusual times with Climate Change and Pandemics.

Thank you to the City of Salmon Arm Staff and Mayor Harrison and Counsel for your time, and we hope the outcome will be to benefit Salmon Arm as it will be a significant change to our City. Infilling during this Covid Crisis needs incredible leadership and forethought for our future and the future of our youth who may want to come back and have their families where, they once were raised, in a thriving green community.

Counsel needs to have a careful and educated approach on this decision to Rezone to R4 as this will be this Counsel's Legacy going forward and will significantly impact Salmon Arm.

Mike DeFelice

Laurié DeFelice

(Salmon Arm, BC)



WE, the undersigned are opposed to the rezoning of R1 (Single Family Residential) to R4 (Medium Density Residential)

	Н	IOW LONG	G	
NAME	ADDRESS	ADDRESS	EMAIL	PHONE #
1 Benjamin Parker	211-17"ST-SE	1 Year	ben at parhicional.	com 250-463-9690
2. Syndra Kriese	211-17+65+SE	Zyew	s įkviesadelusin	1 25 666507
35 John Gahn	211-1745tSE	Zyear	gon kayakognaile	om 250-8037
4mholiameaux	8-171 17th st SC	12 vrs	mahaliamerausa Ganalicam	250-253-364
5 NANCY HANSEN	10-111-17 STSE	4485	rancy mhansen e	250-517-9248
6 Benne Porch	112-171-17545	640	bdoedda ya	~30.00 017 01302
7 JOHN STRONG	14-171-17 St. S.F.	3/2 4/5	. strong ja66@gma	1/1.com 250-463-1348
8 Elizabeth Strong	14-171-1751,58	3/2 WS	jemake 8 a hotmail	com
9 Nota Mudge	#15 17 17 PST.SE	9 yrs	nnudgeashar	UCA 250832727
10 DON CLARKE	#18 171 174h ST.S.E.			250-517-8977
11 Maureen Clarke	#18 171 17 15 SISIE	6 Yours	westcoastproper	vail com 833-62-70
	#20 11178长家区	8YRS		250-832-6208
13 OLIVER DRESSCER	#21 171 17THS E	1425		236-971-7114
14 Cosherine Villor	#23 171 17 St SE	1/2/15	-	250-515-0066
15 Jace Dupot	+424-17/17stex	1840		250\$30
16 JUDE COLLIE	W25 1171-17855	2 Marila	4	614-707-7719.
17 Show much	2817/17gtSF			250 807 724
18 Val andoson	29-171 1754 SE	2040	jellyboan3@tolus	20-512-6546
19 Gry Anders		i.	16	/
20 Bolling Doon	211-17th StSE	1 Year	bethany hobse?	250-463-3578

1

(Salmon Arm, BC)

	-	IOW LONG	G	
		LIVED AT		
NAME	ADDRESS	4DDRESS	EMAIL	PHONE #
William 1 Nelson	310 1011+51	4yus	sustennelsme ymtov.com	002
Bornre 2 Booth	321-10 st SE	20	4	250-832 41951
3 Mick Ford	280-/OHL STAKET	15 yrs.	storel 4 a telus - net.	250-832
4 Sue Ford.	abo 10th St Sic	15)	net 250-802 9889.
5 Shannon Hecker	250311 11th St SE	13	shshanny 391 egmail.com	250253.5054
6 Marle Evanoff	-841 4th Ave. Se.	1843	/	250-253-3911
7 Phyllis SALIWNYK	860 4 ¹¹¹ AUE SE	(30 yes)	phylsod @show.ca	250.832-4985
8 Danna, Wason.	830 446AUE St	27	agmason.	250-832-4995
AMason.	830 4 Moure SE	27	Yahoolom.	
10 Mouse Lock	770 yell	2	Male	917-9255
11Madison Porter	-3917MS+SE	3415	wandy601075@lotwo	11.00m 250-463-335G
12 Nicole M. Grago	r 941 4th ave SE	8yrs		
13 Lois Havon	ca 370-10 St. NE	6yrs	Thavanka tel	1, 10 = £ -827-87 11
14 ZELDA C, FROST	380 11THST. A.E	Byrs.	zeldafrostesha	sca 778.489-1957
15 Angela Spencer	1140 yt AVEST	5 yrs.	orbenale pago a	M 250 307 1 150
16 Bill Spenier	1140 4th ME CE.	Syrs.	mdw2501809@	250-517-7462 notings!
17 -Tanet Naylor	1401-44 Ave SE	(40)	il naylor a stephen whaylor	250 253-754¢
18SIENE NAYCOK		40	(o genoul com	-/3<6
19 GERMS HAMS		44	JNARD, @ TELL	250 23-8546
20 JOAN NARDI	940 ~ 4th AUESE	(44)	teusinet	730 770 0010

(Salmon Arm, BC)

•	F	IOW LONG	3	
	ADDRESS	LIVED AT	ĢMAIL	PHONE #
NAME 15 hawn St. Pictre	330 With Street	9	NA	515 696
2 Stephanie Wright	33 1 11 5+	12	N/A	587 599 0437
3 & Blakdarough	331 11 st	8	N/A	250-833 2734
4 Roy Dicke	351 115+		_WA	258-8337715
5 Eben Camoron	620 305+ 58	Le	N/A	250-683-835
6 CAROL Brown	396 1051SE	3		778 489 513
7 Jesem Foe chel	391 1018	6		258 803 62 80
8 Lori Robertson	980 4th AUE SE	64rs	NA	250 833-208
9 Emily Bostron	971 Lave SE	13 yrs		250 253 3866
10 DAN murray	470 2rd st 5E	Byrs	NA	250515 0846
11 Roxy foth	470 2 St SE	8 yrs	MA	250-515-2966
12 Sam Bellaws	986 Yave SE	345		7806910889
13 Niko Bellows	980 4 que SE	3 yrs		250 253 3994
14 LINDA BEEK	1080-4-12 AND SE	30 you) N/n	129-981-3ATE
15 CHERYL PETERSE		11 /100	· NA	250-253-721
16 Richard Ri	ersen 1080-4th	11 %.	MA	250-804-6195
17 Rex Brede	10800 - 47 ave SE.	20%.	N/A	250-420-7673
18 Paulette Symaic	371 10 ST DE	21/2	L ,	2-0 572 2479
19 John Bartziokas	2 +05+ 10 st SE	9 months	N/A	780 931-4625
20 Porrie Williams	381 11styE.	1 yr.	N/A.	250-308-598

PROPOSED REZONING FROM R-1 TO R4

Addresses: 70 and 210 - 11th Street, S.E.

(Salmon Arm, BC)

	ŀ	IOW LON		
NA BAP	ADDRECC	LIVED AT		PHONE #
1 Reta Moenike	ADDRESS 151-11 ST SE	14413	rmmoerike e gmail, com	250 803-61 ⁸ 2
2 Mark Moerike	151-11 STSE	14 yrs	rmmoerike @	250-803-6187
3 Keegan Moen'ke	121-11 STSE	3 yrs	regarmoenkel @ gmail.com	
4 Evan Mærike	151-11 ST SE	19 ars	evan moente cogmail.com	
5 Sugan Wells	261 11 ST SE	<i>f</i> '	susanitaj 5.5 @ gmail: com	250-542-3170
6 Dobra Hono	0002311171STSE		7	250-253-101
7 Joy Mayer	181-1187 SE	545	jaoy@yaho.com	250-253-832
8 Marvey Bailer	21/ 115tsE	454		150 332-7652
9 DEAN POMFREY	10 st SE	lyer	MEMTALJOHOMA CO	250-467-1954
10 Eruin Ruf	2 180 1094 SE	30+Yex	Derninruti de can	250 832 583
11 Dean Housen	230 10 st SE	6413	dhougen 100 wel	•
12 Debbie Beadle	981-210 ave SE 1	abyrs'	dibeadle Shaw, ca	25083028
13 Royald Luskausk		15 yrs	magrata telusine	•
14 BARRY PRITITED	#1-361_105686	2 YRS	-	250-259-25
15 CARLA BRITISTRON	6#1361-10st SE	27RS		250-253-2
16 ROBERT PAILL	940 3 AVE SE.	1-4-/-	impaille estely	net 803966
17 MARGARET PAIL	P II	, 1	75	-11
18 ROBERT Sapris	881- 2NO AVE 5, E	10 MRS	75	150-872-4110
19 Hom (WITE	241-85+9=	6 mm	Musica Cure por	
20 Melissa Cwire	241-851 8	6 months	Melissa Curie e Pan	604.217-5667

(Salmon Arm, BC)

	ŀ	IOW LON	G	
		LIVED AT		
NAME	ADDRESS	ADDRESS	EMAIL	PHONE #
1 Laurie Deteliel	30-16th Street, SE	281419	designa high	2508327522
2 Nicke Defelice	30-14/hStreet, SE	25415	importasegns.ca	1508347520
3 CAMPREDUTT	PORKET EN OPRE	1845		2508040611
4 Koven Silvara	Tappen BC VOE 243	154.	Karens@xpland.com	250 804 9812
5 Jan 6333	320-843456 NE469	Cononths	JARRASSS Idiva, con	250-253-3044
6 Ben Gutton	351 SH SE	24 years	blazgales @gmil	(778 489 - 4235
BRILLICK		14-65.	BRICUCKS OF	250-833-858
8 Derek Hobso	M3600 8 M 51-5E	9yrs		250 832-2719
of habant	330-7MSTSE	30 yr)	110-489-548
10 St Cochrane	890-4" AWSE	8 egro		256-833-0485
11 Keen egham	790 YAVESE	5 minths		2325179235
12 Jan McTavish .	710-4th Ave. SE	12 yrs	ifmct22@gmail.com	
13 LIZ Foster	Hal THOSE, SE	34 Urs.	Mz. Fosterashar	.ca 250.832.682
14 Sourah Hipher	+611 4 Ave SE	54YS		180-340-0644
15 Tolly Herder	#10-Hudson ST NW	345		50 833 8425
16 Pat Cheen	350 6th St SE	13y1s	1 1	B. Net 250253
17 Than	n –)1	suensnipa hotmanl	11 6353
18 Susan C. Smith	090.651SE	9 4-5	Sur i Com	250-517-8446
19 TREVOR THELEN	150 69 SE	114-5	trevost hielenahotral	Can 290-813-2546
20 Arrando This	en 150 lost SE	llyrs	Pl_crowleyoficcom	250-803-61dt

(Salmon Arm, BC)

		HOW LONG LIVED AT	DUONE #
NAME	ADDRESS	ADDRESS EMAII	
1MJ Pederse	1 381-11h StSE	2 months	250-463-467
Carper Horza		SE 25 yrs	158-463-97
	erson 3617d51:	SE 20 YRS.	250-832-279
0/11/01	vant 341-75/5.		250832-746
5 JUNDY WILL	1/	5E (30 4B)	250-832-115
	10dge 291, 7 51 5	I 3 xes	250 463 156
7 formaine 1	loss 20 - 6 st N	1E (50 yos)	250-832-42
8 Relan Johanson			250-463-4131
9 Du Loleip	V		250-804-3251
10 Day of Haywar			250-804-820
11 Laura Teag		4	778 981 0085
12 Barbara Ku		(Oyn 46 yras)	250-832-3197
13 CLIFF BEC		AN (58 XA)	25 832271
14PAVE BRUBAN	ER 71 11 TH ST SE	18 YR	250 832 759
15Hilan/Nannsha	2.	Syeas	250320 2303
16 Maryyn Not	11		250-517-782
17		, and the second	
18			
19			
20			

(Salmon Arm, BC)

NAME	ADDRESS	HOW LONG LIVED AT ADDRESS	EMAIL	PHONE #
1 Azhly Holecz	120 6th St SE.	5		285 517 0417
25ter Rossy	150 6m st st.	6		250 803 2575
3 Jenn Borstel	910 OKPHUSE	8		2504633183
DARLENE BEL		51URS		250 832-21/3
5 ALSTAD, DANN	1331 20th 8/NE	134/2		25083:2-0577
6 TIM ALSTAD	1331-204187NB	13 40		250-832-0577
Brian Tax David		5		250 463-20
	12/ 730 4th Ave S.E.	5		250 463-20
9 Jason Mayer	181 11th St SE	5		250 253-907
	1730 2349 STUE	12		250-804.8512
11 Kathryn Sutherland		34yr		250-832-4681
12				
13				
14				
15				
16				
17				
1.8				
19				
20				

PROPOSED REZONING FROM R-1 TO R4

Addresses: 70 and 210 - 11th Street, S.E.

(Salmon Arm, BC)

	i i	IOW LON		
		LIVED AT		
NAME	ADDRESS	ADDRESS	EMAIL	PHONE #
Amy thippler	126/44 AusE	le yes	ahupplev Bhotm	250-832-
Work Visica- Lay	311 11 st SE	5 yrs	noah Vieira-Shaya	Hotmail.com 136
	2450 D 10th ave N.F.	13 yrs	bonnie. 4 today gr	acl.com 3-1591
ASTRID BALIK	75/CKANAGAN AVESE	51 YKS	astrid, santag.	nath com 660-1
Margarid Lichtenegger	370-75 E	4 years,	Phygus the Henry	gu 250253324
<i>y</i>			, v	
1				
)				
.0				
.1				
.2				
3				-
.4				
.5				
.6				
7				
.8				
9				
20				

(Salmon Arm, BC)

		OW LON		
NAME	ADDRESS	ADDRESS	EMAIL	PHONE #
			melanie beitusek @grnail.com rileybortuseke grnoul.com	250 463 2317
2 filey Bortusck	101 25 Street NE	7	grad.com	250.517.7889
1 MBOLITURE Re 2 Piley Borhusch 3 J. Desja Cloris	1070 OKa Augas Ave 101 25 Street NE 1070 OKangan Ave	3	jocdere de potmail.com	403-923-2887
4	,			
5				
6				
7				
8				
9				
10				
11				
12				
13				
14				
15				
16				
17				
19				
20 .				

From: amy huppler Sent: July-13-20 8:22 AM To: Caylee Simmons

Subject: Proposed 11St. Development

Dear Honourable Mayor and Council for the City of Salmon Arm, BC,

My name is Amy Huppler and I live at 1261 4th Ave. SE on the edge of this proposed development.

I would like it to be known that I am in favour of keeping the zoning on the 11th St. SE property at R1. My reasons are as follows:

- 1. This is one of the last large piece of wooded land in Salmon Arm close to the downtown core. This area is one of the reasons Salmon Arm is such a desirable place to live. It is a treed area with a creek that makes it possible for wildlife to survive and is shared by both the woodland creatures and people in the area as a place of refuge. We all know the importance of forests in our ecosystem in maintaining the air quality we are so privileged to have. Once the forest is gone it can't be replaced.
- 2. In the fall, when the developer and his Vancouver partner were seeing if there was interest, we were presented with a much different picture of this development. There were to be some low income units along with two and three bedroom homes. This is no longer the case. At the time I signed a paper saying I was interested in knowing more about the development not that I was in favour of the development. I ask that my name be removed.
- 3. I see Mayor Harrison walking up and down Okanagan Ave. and I am also an active senior who does the same. We, however, are not the norm for seniors. For most the option is the automobile.

The amount of traffic this development will bring not only to our neighbourhood but also out onto Okanagan Ave, will be very dangerous. Even with new street proposals and widening of existing roads the major traffic will still go out onto Okanagan Ave. It is the quickest way around.

- 4. We are a mixed neighbourhood of singles, couples, families and seniors. Please help us to keep that mix.
- 5. Just because this area can be developed doesn't mean it should be developed. Please help us to keep some of the natural beauty in Salmon Arm.

Sincerely, Amy Huppler June 25th, 2020/July 13th, 2020

Dear Honourable Mayor Alan Harrison and Council members;

RE: Shuswap Village 11 Street SE

I am writing on this day to rescind my initial support for this project submitted February 15, 2020. I do not know if it is a strategic way to gain approval and garner support, but I recently saw the new, updated proposal for the Shuswap Village project, and it is no longer what the developer, Gary Arsenault original described to me. I suspect greed has set in with the support that was originally shown for this project. I would be curious to see if the project will be embraced with the same verve now that it is basically a gated community with almost three times the number dwellings.

We **absolutely abhor** this new proposal as it now stipulates 120 units of varying sizes absent of the lovely ponds and community-type experience originally described. My current understanding is that the stream will totally disappear.

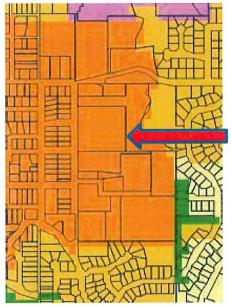
The Stream: A neighbor recently said that there was comment on City Council that this stream does not run all year long. This is farthest from the truth. The stream – across the street from our house- runs year-round! It is a habitat for ducks to nest and wildlife visit the property regularly (e.g. deer, and the odd moose) as I previously reported. The creek bed in dredged by the City on occasion as it runs the risk of overflow. Indeed, a couple of years ago the City had not been around and we had that horrific rainstorm that led to an overflow on 11 Street SE.

Gary led me to believe the creek would be honoured and ponds would be built. This is not the case in the current proposal.

It is recognized that the July 13th Council meeting is to address re-zoning. Consulting the Official Community Plan as it relates to the re-zoning process seemed worthwhile.

Official Community Plan (OCP) Last update: May 28, 2018

The OCP is viewed as a comprehensive document of future planning and development by this writer. Yet, there are <u>contradictions</u> within the OCP that create pause and curiosity related to development restrictions and the determination of zoning.



High Density Zoning: A-1 Land Use

Plot Date: June 2018

How is this decided? It seems rather arbitrary, with the division between "downtown" and "uptown" decided by the abrupt rise in Okanagan Avenue and the topography. Logically, the border could be 11 Street SE but only on the west side of 11th Street due to topography, established trees, nesting area for ducks within the stream, a wildlife corridor and proposed Community Park. Then, we add in the transportation/traffic issues.



Map 11.2: Existing and Proposed Greenways

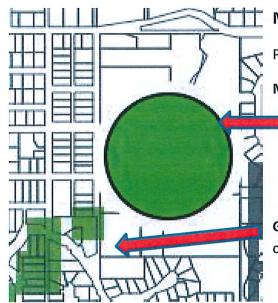
Map Plot Date: June 2017

Stream plotted on map.

Proposed greenways plotted connecting 17 ST SE and Okanagan Avenue.

Subject property is a wildlife corridor (e.g. deer herd, moose, and bear are on the property regularly)

The Stream that is plotted is a nesting site for ducks., and deer are seen at it frequently.



Map 11. 1: Existing and Proposed Parkland

Proposed Community Park

Map Plot Date: June 2017

Subject properties

Greenways Plan + Trail: A proper trail already exists that connects 11 Street SE to Old Auto Road (Kiy Connector).



Map 6.1 Potential Hazard Areas

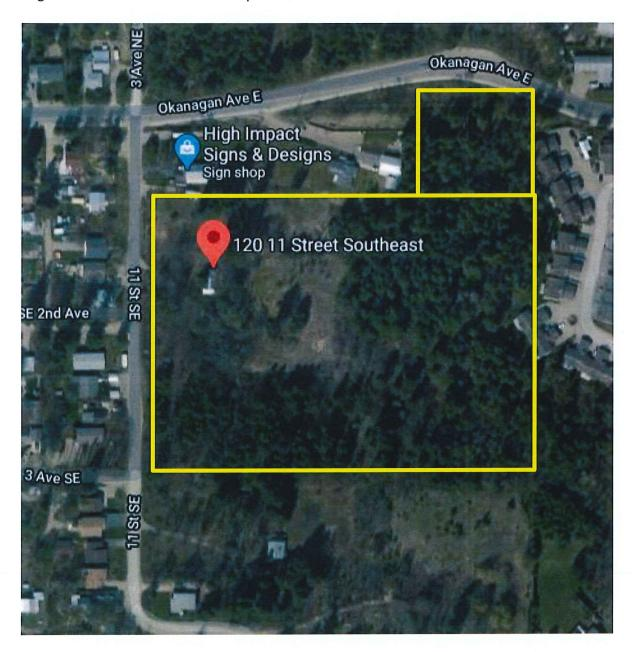
Subject Properties

The OCP recommends <u>not</u> having huge retaining walls and keeping mature trees to stabilize slopes. The current development plan is to strip the land of all trees and shrubbery.

Deep ravine (trail in place: Kiy Connector)

Subject Properties: outlined by yellow.

Imagine no mature trees. That's the plan.



TRAFFIC:

4th Avenue: Have you walked the land? In my opinion, the concept of extending 4th Avenue to connect the 17 Street SE is a case of the *undecided* – a good place to be. On a topographical map, one sees the sharp slopes and ravines. One knows that the process extending 4th Avenue to connecting with 17 St SE would mean seeking reports, purchasing land, developing the infrastructure, and the list goes on. City funds have been reportedly set aside to make this happen.



In the winter, Okanagan Avenue SE needs much tending. Imagine steeper slopes than Okanagan Avenue – extending further down 4th Avenue SE.

I suggest looking beyond the immediate connector – mainly because we live this route. **No sidewalks** exist until west of 7th Street SE. The incline up 4th Avenue is interesting in the winter and traffic coming from the south down 7th SE is steady.



7th Street SE The sidewalk starts (with a poor, damaged transition for a wheelchair/scooter). Scooters and wheelchairs travel on the road.

7th **Street was identified as an alternative route in a pre-existing traffic study.** However, the study failed to acknowledge two significant factors:

1. Children: children live and play on the roads of 7th ST SE (a row of low-income housing) and on 1st Avenue SE. No sidewalks.



2. 7th **Street connects to Okanagan via a steep descent.** Driving this route in the winter is not advised. Also, no sidewalks. Not wheelchair/scooter friendly. (See topographical in Appendix 13 of Re-Zoning Application for 10the Street as well at the slope on 4th Avenue between 6 ST and 7 ST SE)



Then one should actually travel 17th **Street SE** — more than once. An aerial view has it looking like" a nice connecting road. However, with roll-over curbs, winding corners and a narrow width, the street is poor for use as a networking road.

The last and most pertinent issue is and remains the tee intersection at 11 Street and Okanagan Avenue. Appendix 8 (Traffic Review Letter) in the June 10, 2020 Rezoning application has check marks that suggest completion of various recommendations. Site lines remain a significant challenge with this intersection as well as factors beyond the control of tables and measurements.

Within 4.0 Review of Alternatives, there is a suggestion that the vertical alignment of 11 Street SE to Okanagan was rectified. This seems inaccurate as the more horizontal section has one's vehicle protruding onto Okanagan Avenue. The site line remains unsatisfactory.

<u>Human factors</u> are not accounted for at this intersection – primarily cars speeding up the Okanagan SE hill to ease the climb. Nor is weather accounted for. In the winter, it is common for snow to be piled on both of the corners of this intersection, with a large pile consistently place on the south-east corner.

Entering the intersection from 11th Street to travel east up the hill is often met by a vehicle up on one's tail in a matter of seconds, leading to narrow misses of being rear-ended accompanied by a desire to accelerate forcefully to create distance between vehicles.

This can be hazardous as well due to deer occasionally crossing Okanagan Avenue from the north to south (a corridor), pedestrians walking west down Okanagan Avenue and the bus that travels this route. Living the route on a daily basis offers more variables that would offer a more comprehensive traffic study.

ITE Trip Generation Rates: While the tables presented in the Re-Zoning application (Appendix 8A) state trip generation rates would be below the thresholds, a paper on *Senior Housing Trip Generation and Parking Characteristics* from the Institute of Transportation Engineers 66th Annual Meeting clearly states that Trip Generation Rates <u>are narrow</u> in their interpretation of how transportation would look for any new development. Other factors need to be considered when analyzing traffic patterns for new developments including staff and affluence, for example. "The economic well being of residents increases the likelihood that they own a car and thus drive and park." (pg. 3; (Retrieved from: http://citeseerx.ist.psu.edu/viewdoc/download?doi=10.1.1.431.5480&rep=rep1&type=pdf).

The proposed development suggests affluence as homes would be primarily purchased and the development is aspiring to active seniors. However, this is actually unknown as the

developers seem to adapt the plan to meet their monetary needs without consideration of the affect on the surrounding community.

Accessibility:

In reviewing documents related to the proposed development, there is no mention of accessibility. With the average age of Salmon Arm residents being 50.8 years old and rising (Baby Boomers), it is suffice to say that the need for accessibility will also increase.

(Retrieved from: https://townfolio.co/bc/salmon-arm/demographics#:~:text=Salmon%20Arm%2C%20BC%20has%20a%20median%20age%20of%205 0%20years%20old.)

Accessibility from this area to downtown is suspect, and quite frankly, dangerous. Due to a significant lack of sidewalks and degradation of existing sidewalks, the most suitable means of movement to the downtown core and local shopping facilities is via 4th Avenue SE travelling on the roadway. At present, one can travel this route with some sense of security because traffic flow is limited. It is clearly understood that development would include enhancements to 2nd and 3rd avenue which are basically dirt roads, there seems to be no present plant to improve sidewalk conditions all the way down the 6 Street SE.

Personally, we have great concern about the in/out of equipment and road construction vehicle at the front of our property occurring for years — now that the proposed development almost tripled. The only way in/out of our property for a wheelchair or scooter is 11 ST SE — and the concern extends to emergency vehicle access to our property (e.g. ambulance). This is a reality in our world that would not likely be addressed in a traffic Study nor be considered in determining how this development would be built.

Animal Corridor: The area is an animal corridor. While photos are of poor quality, deer, moose, and bear frequent the property. The stream is a nesting ground for ducks.



Deer are on the property in all seasons. Typically, a small herd travels from the north side of Okanagan Avenue and spend grazing on the property. They then tend to travel south towards the Kiy Connector trails and graze at 1101-Old Auto Road SE (my siste-in-law's home).



Moose also come to the property. This fellow spent quite a bit of time looking in Mrs. Hughes' living room window. Bear are also common, and within the neighborhood, we alert each other — especially because there are young children living on our street.

In closing, there are so many factors that need to be considered when re-zoning is being addressed.

It seems that the plan for connecting 4th Avenue would be better met by changing this plan, amending the OCP to high density zoning only on the west side of 11 Street SE, and keeping the limited amount of City green space we have in this area and use funds to create a needed community park.

Regards,

Reta Moerike

151-11 Street SE

Heather Blakeborough 1721 29th St. S.E. Salmon Arm, B.C. V1E 2E6

Dear Mayor and Council Members,

I wish to express my concern over the proposed Development on 11th St, off Okanagan Ave. for a seniors complex.

I believe the area has had two or three other attempts to have the property rezoned for developments and these attempts have been turned down for very good reasons as was stated by Kevin Pearson. Since all his reasons for NOT developing the property still exist I am very perplexed as to why it is now being reconsidered yet again.


Any development would be a mistake, but a seniors development in an area that is difficult to get a walker, wheelchair or motorized chair to, is totally unfeasible. Also walking up the hill would not be possible.

Please keep in mind all the reasons for not developing the property in the past, and turn down the present application as well as any future ones.

Sincerely,

Heather Blakeborough

(Washer Blakeborough)



My name is Zelda C. Frost and I live at 380 UNST. S.E. and am uniting to you about the proposed development on our street A short time ago Cary Arsenault pulled Ento my diversay and introduced himself, saying he was the developer of a proposed Senior's Village on our street and he now had all the land from the treed area at the bottom of the hill up to and including my nearest neighbour. Would I like to sell my property as well to complete development to the end of the street. The value of my property was whatever its assessed value. I replied that I really loved my place and did not think I could find another one this lovely. He asked if we could neet and he would fill me in. We met later that week and he gave me a brochure showing his proposed Senier Village and informed me he had over 300 people interested. He

again asked me if I would sell him my property.

Page 2.

I protested that I could not afford to move as my total income was from O.A.P. and C.P.P. He said he would have his finance partner draw me up a budget and he would give me a "good deal" on a unit. At an next meeting Mr. Arsenault gave me the budget and cost of a unit. I pointed out The various amenities in his village, asked what the strata fees would be. This he did not know as it would depend upon how many units he sold. At this time Mr. Arsenault also gave me a letter to sign and turn into City Hall to have my property changed from RI to RY, along with his: Having thought this over conefully I decided not to do so. He also stressed that if I did not sell him my property the lity would take a large part of my land to put in a sizeable cul-de-sac. Now Jesting I was being "squeezed out" I asked a neighbour what I could do. He assued me the City would definitely not just come and take party of my yard away. My last talk with Mr. Arsenault was a phone call I really two hours. He again asked me to sell him my property. There

Page 3.

would be 60 units, 70 including mine. He
now had the property directly behind mine
on 4TH Avenue. I was the only one left.
He asked me, "what would it take to get you
out of there? Again I said I don't want to
more. He then said he always gets what he
wants. It may take a little longer but
he always gets what he wants.
I have not since spoken with Mr. Arsenault
and am very confused and concerned about
what may happen to our lovely neighbourhood
Dis is such a lovely community of people
and every vestige of green is so important.
I am not able to attend the Monday
evening Public Hearing and sincerely Grant
you for this opportunity to voice my
concern5
Sincerely Zelda E. Jrost.
7 elda C. Drost.